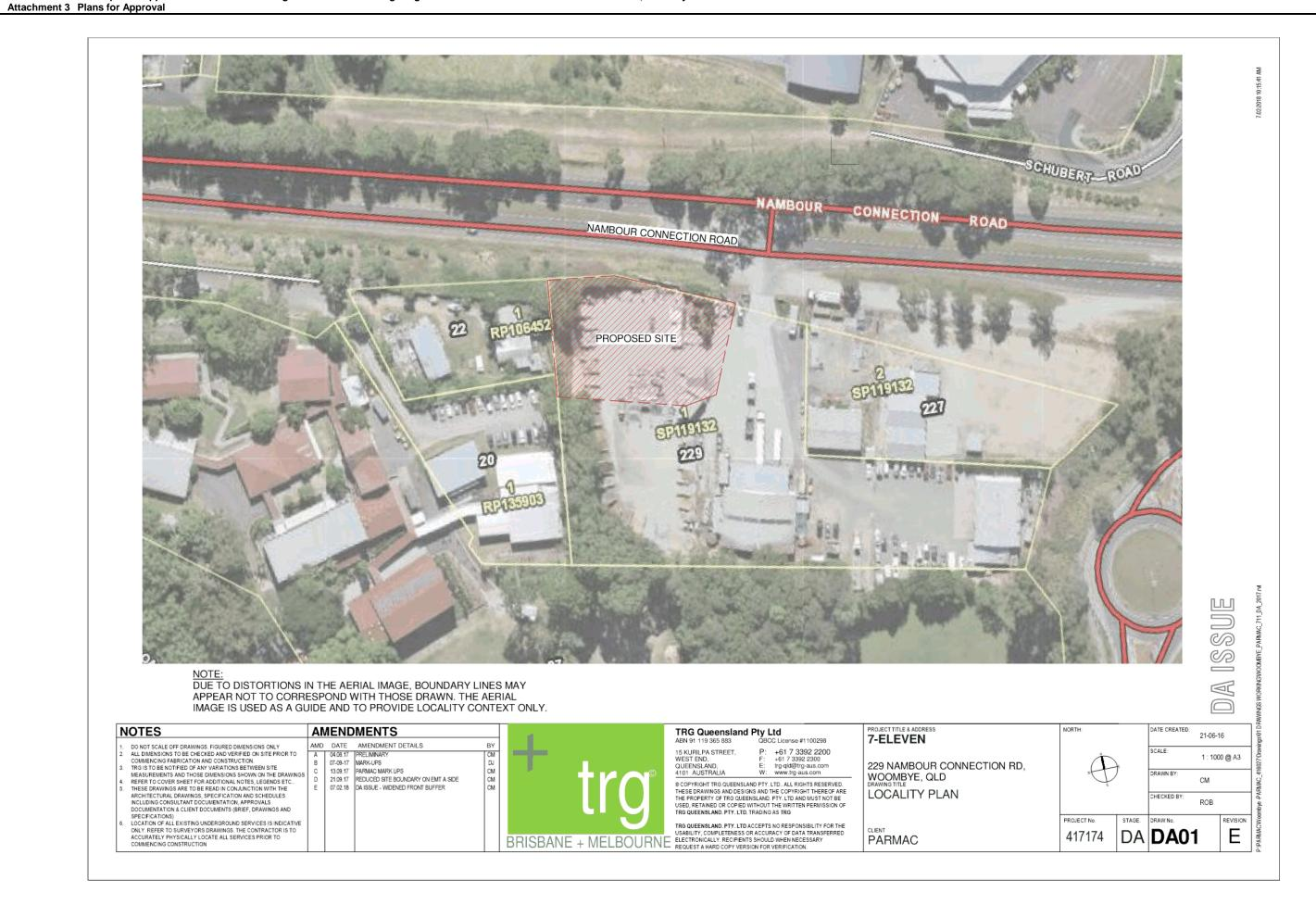
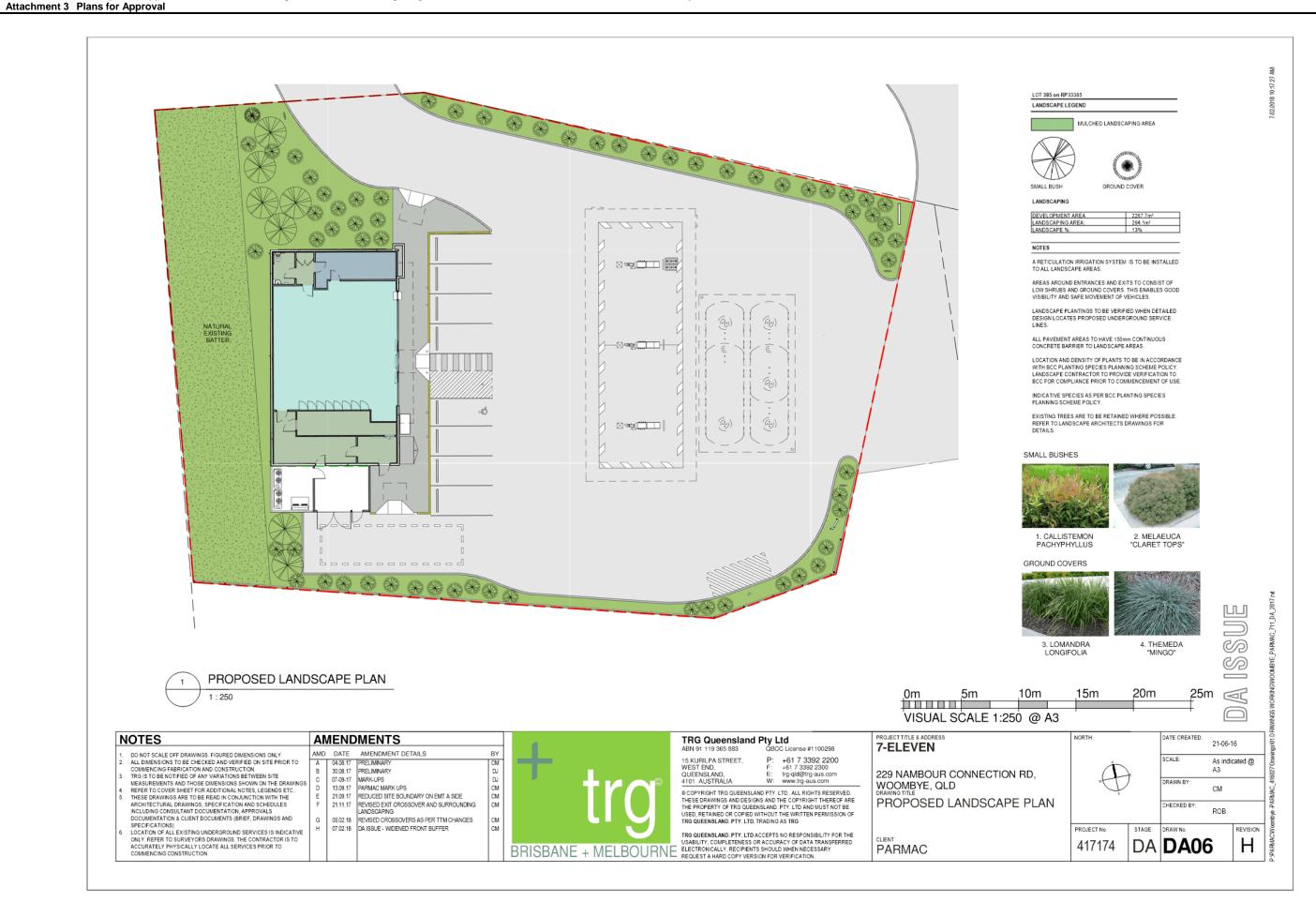


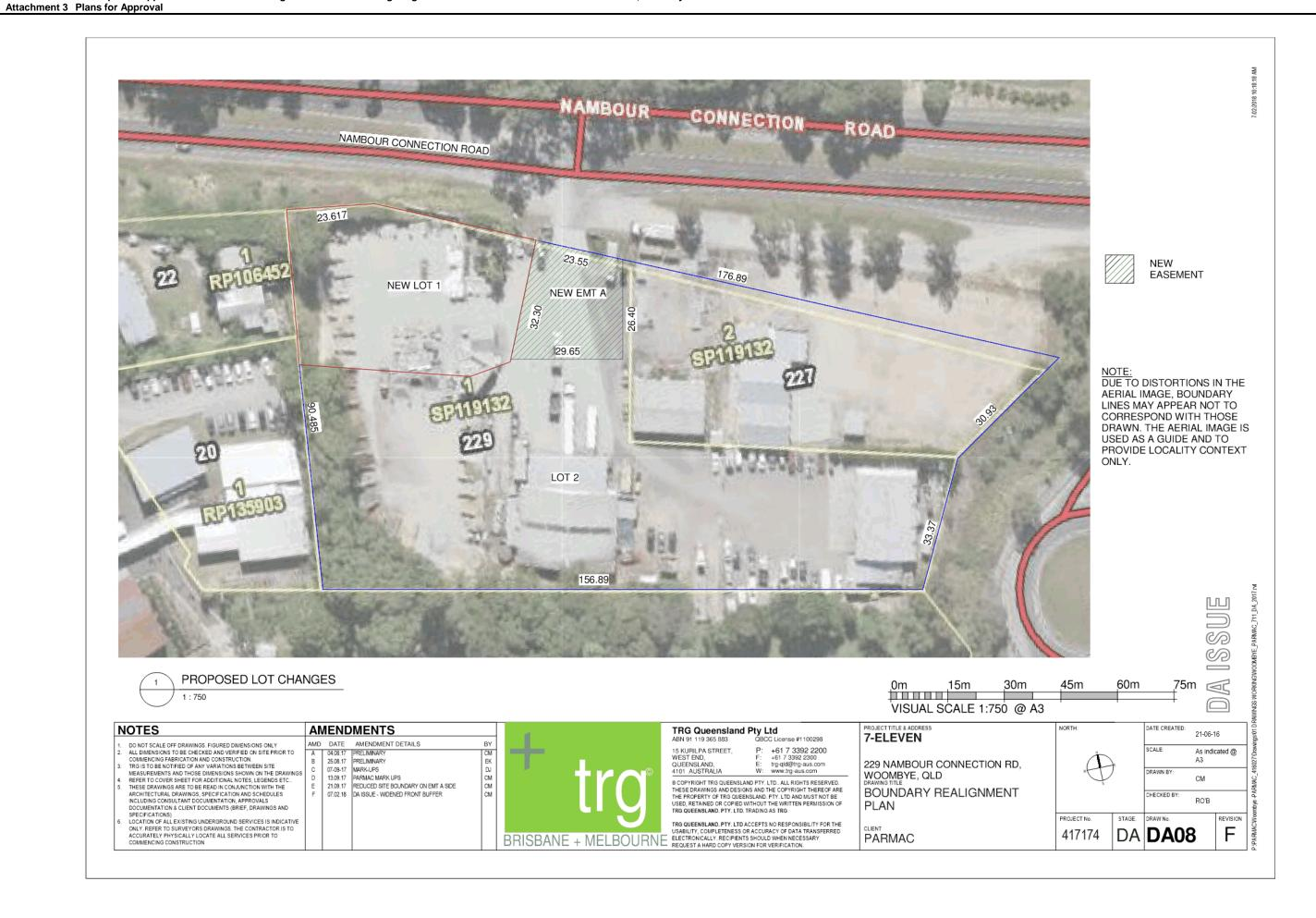
Sunshine Coast Regional Council
OM Agenda Page 77 of 465



Sunshine Coast Regional Council
OM Agenda Page 78 of 465



Sunshine Coast Regional Council
OM Agenda Page 79 of 465



Sunshine Coast Regional Council OM Agenda Page 80 of 465



ACCELERATION LANE & SITE ACCESS
1:750

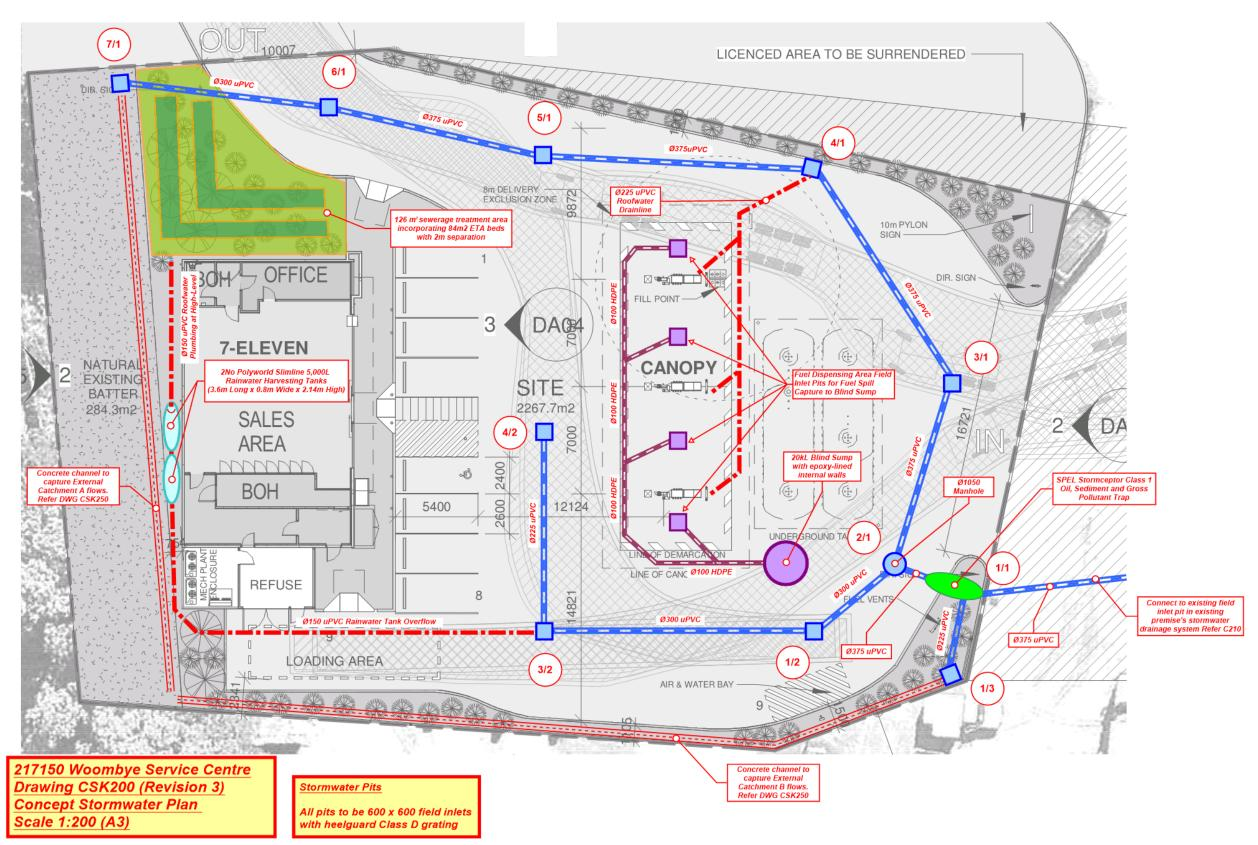
NOTE:
DUE TO DISTORTIONS IN THE
AERIAL IMAGE, BOUNDARY
LINES MAY APPEAR NOT TO
CORRESPOND WITH THOSE
DRAWN. THE AERIAL IMAGE IS
USED AS A GUIDE AND TO
PROVIDE LOCALITY CONTEXT
ONLY.



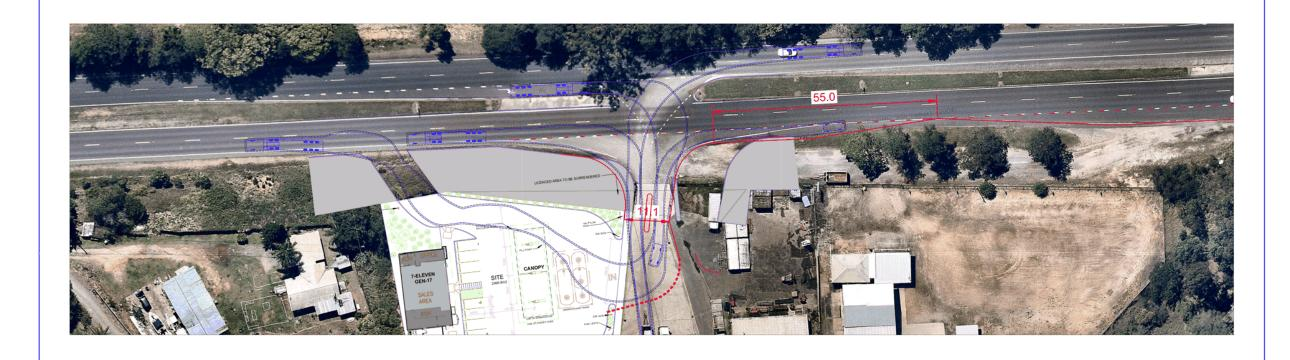
Sunshine Coast Regional Council

OM Agenda Page 81 of 465





Sunshine Coast Regional Council
OM Agenda Page 82 of 465



## Note

Aerial image from Nearmap - Any scaling and dimensions are indicative only and subject to detail survey

PRELIMINARY
ISSUED FOR COMMENT ONLY



Sunshine Coast Regional Council
OM Agenda Page 83 of 465