

VP17 - Mt Coolum 22/46

27 APRIL 2015

Yaroomba Beachside Area Planning Study - Indicative Concept Imagery

Sunshine Coast Regional Council
SM Agenda Page 296 of 373



Option 1. Sekisui House Development Concept


VP18 - Jarnahill Dr, south-west of site 23/46

Sunshine Coast Regional Council SM Agenda Page 297 of 373



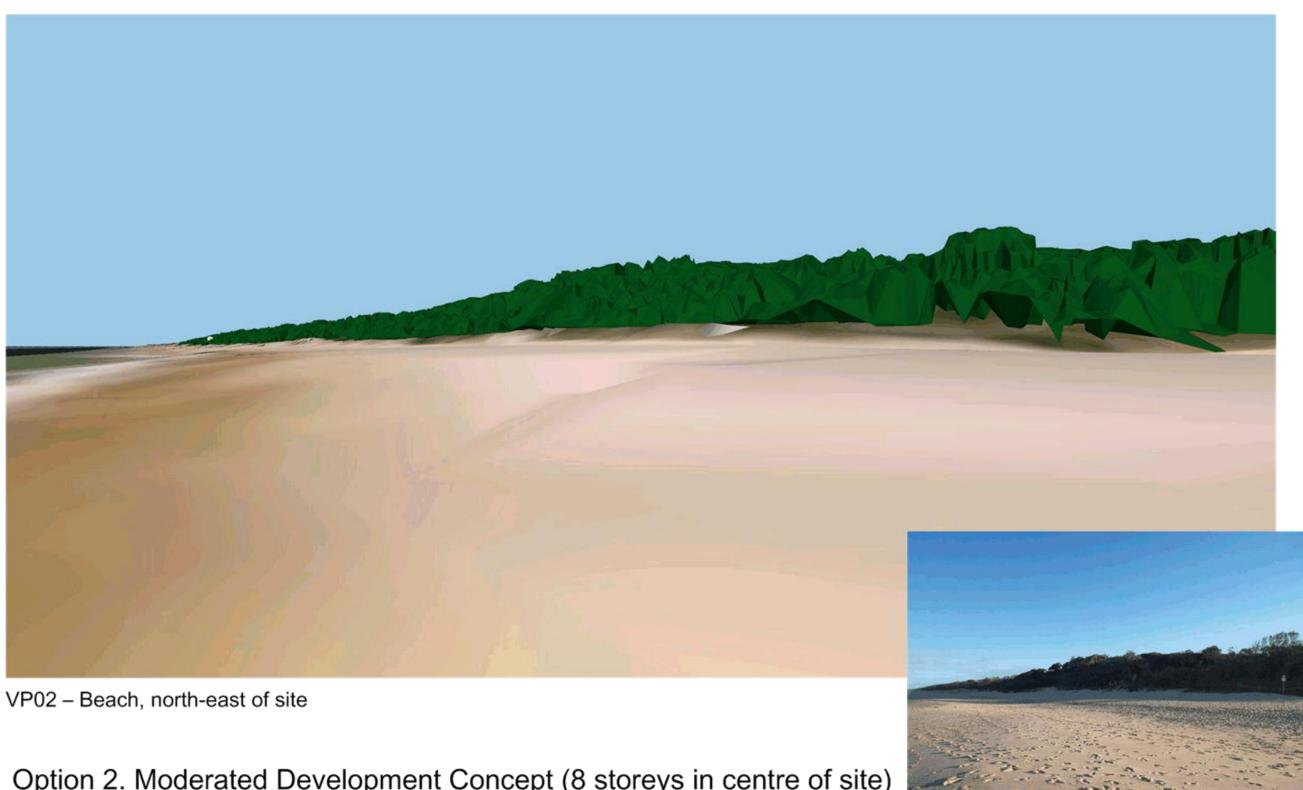
Helicopter View 24/46

Sunshine Coast Regional Council
SM Agenda Page 298 of 373



VP01 – Point Arkwright 25/46

Sunshine Coast Regional Council
SM Agenda Page 299 of 373



Option 2. Moderated Development Concept (8 storeys in centre of site)

VP02 - Beach, north-east of site 26/46

Sunshine Coast Regional Council SM Agenda Page 300 of 373



VP03 - Beach East of Site - Access 91 27/46

Sunshine Coast Regional Council
SM Agenda Page 301 of 373



Yaroomba Beachside Area

Planning Study - Indicative Concept Imagery

VP04a - Beach East of Site 28/46

Sunshine Coast Regional Council
SM Agenda Page 302 of 373



VP04b - Beach South-East of Site 29/46

Sunshine Coast Regional Council
SM Agenda Page 303 of 373



Yaroomba Beachside Area Planning Study - Indicative Concept Imagery

VP05 - Beach South-East of Site 30/46

Sunshine Coast Regional Council
SM Agenda Page 304 of 373



Option 2. Moderated Development Concept (8 storeys in centre of site)

VP06 - David Low Way South West of Site 31/46

SM Agenda Page 305 of 373 **Sunshine Coast Regional Council**



VP07 - David Low Way, near Tanah St East 32/46

Sunshine Coast Regional Council
SM Agenda Page 306 of 373



Option 2. Moderated Development Concept (8 storeys in centre of site)

VP08a - David Low Way, existing roundabout 33/46

Sunshine Coast Regional Council
SM Agenda Page 307 of 373



Option 2. Moderated Development Concept (8 storeys in centre of site)

VP08b - David Low Way, existing roundabout 34/46

Sunshine Coast Regional Council SM Agenda Page 308 of 373



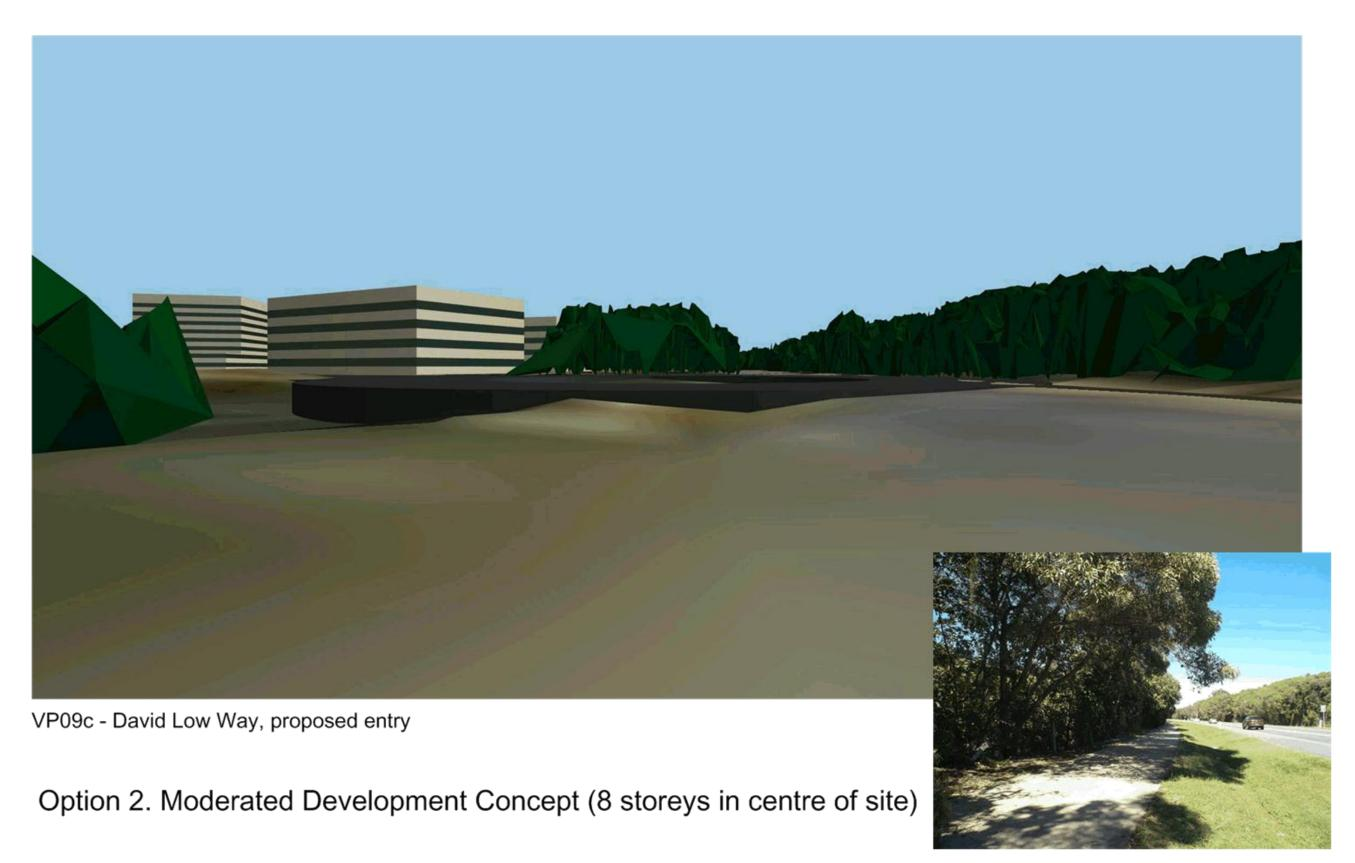
VP09a - David Low Way, proposed entry 35/46

Sunshine Coast Regional Council SM Agenda Page 309 of 373



VP09b - David Low Way, proposed entry 36/46

Sunshine Coast Regional Council
SM Agenda Page 310 of 373



VP09c - David Low Way, proposed entry 37/46

Sunshine Coast Regional Council
SM Agenda Page 311 of 373



Option 2. Moderated Development Concept (8 storeys in centre of site)

VP10 - David Low Way, north of site 38/46

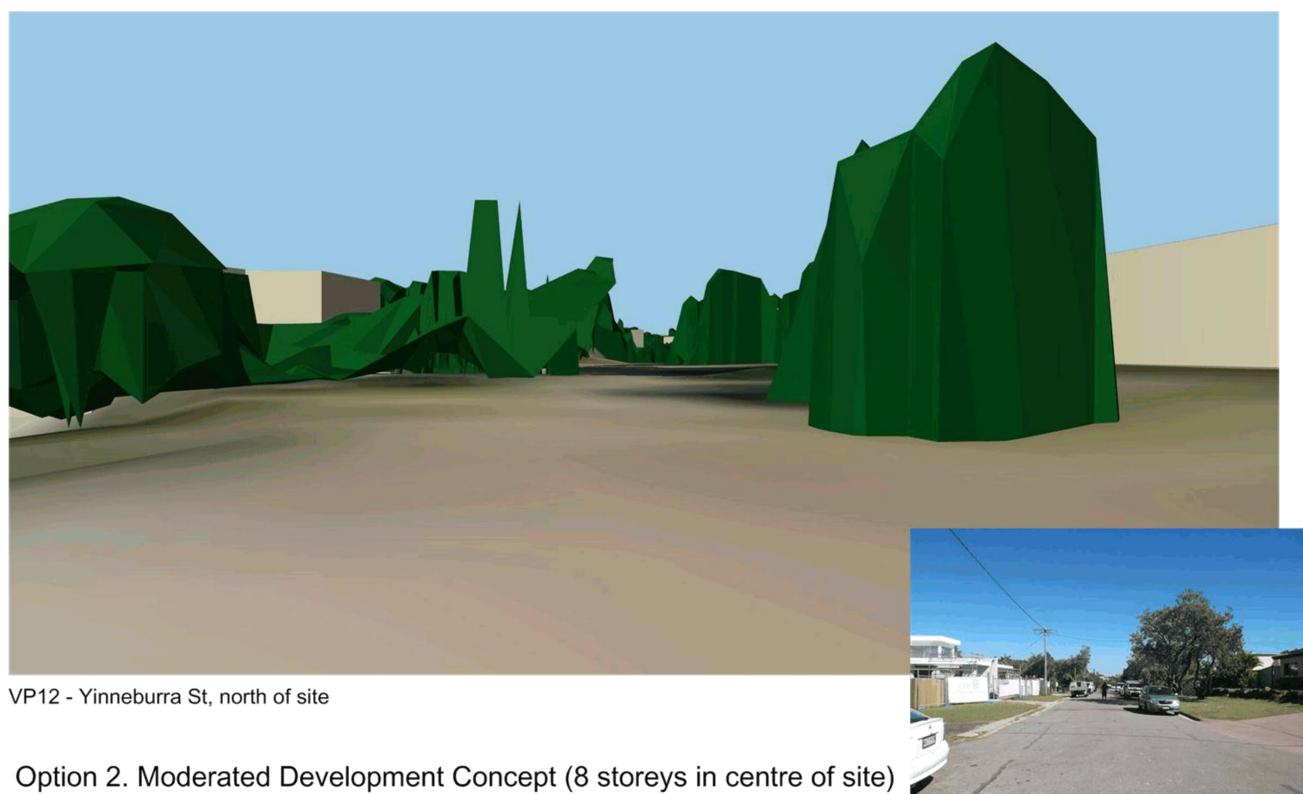
Sunshine Coast Regional Council
SM Agenda Page 312 of 373



Option 2. Moderated Development Concept (8 storeys in centre of site)

VP11 - David Low Way, north of site 39/46

Sunshine Coast Regional Council
SM Agenda Page 313 of 373



VP12 - Yinneburra St, north of site 40/46

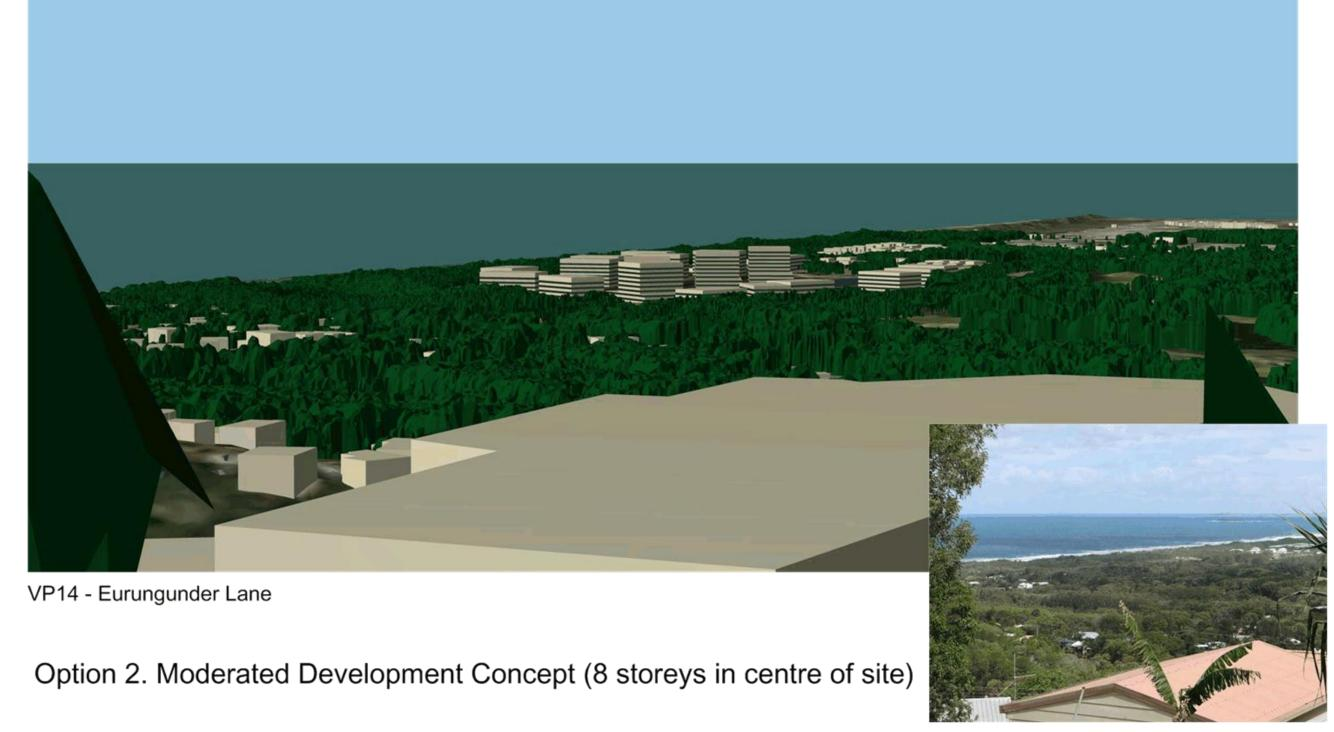
Sunshine Coast Regional Council SM Agenda Page 314 of 373



VP13 - Wunnunga Cr, north of site 41/46

27 APRIL 2015

Sunshine Coast Regional Council
SM Agenda Page 315 of 373



VP14 - Eurungunder Lane 42/46

27 APRIL 2015

Yaroomba Beachside Area Planning Study - Indicative Concept Imagery


Sunshine Coast Regional Council
SM Agenda Page 316 of 373



Option 2. Moderated Development Concept (8 storeys in centre of site)

VP15 - Warrack St, west of site 43/46

Sunshine Coast Regional Council SM Agenda Page 317 of 373




VP16 - Toolga St 44/46

Sunshine Coast Regional Council SM Agenda Page 318 of 373



VP17 - Mt Coolum 45/46

Sunshine Coast Regional Council
SM Agenda Page 319 of 373



Option 2. Moderated Development Concept (8 storeys in centre of site)

VP18 - Jarnahill Dr, south-west of site 46/46

Sunshine Coast Regional Council
SM Agenda Page 320 of 373