APPENDIX A

Coastal Pathway Master Plan Maps

DRAFT B July 2016





COASTAL PATHWAY MASTER PLAN MAPS Appendix A

DRAFT B - 2016

A - NORTHERN SECTION

B - NORTHERN SECTION





Click a map number to view selected map at Scale 1:2000 @ A3





COASTAL PATHWAY MASTER PLAN Appendix A

Contents 1 of 2

C - SOUTHERN SECTION

D - SOUTHERN SECTION







Click a map number to view selected map at Scale 1:2000 @ A3





Sunshine Coast...



COASTAL PATHWAY MASTER PLAN Appendix A

Contents 2 of 2









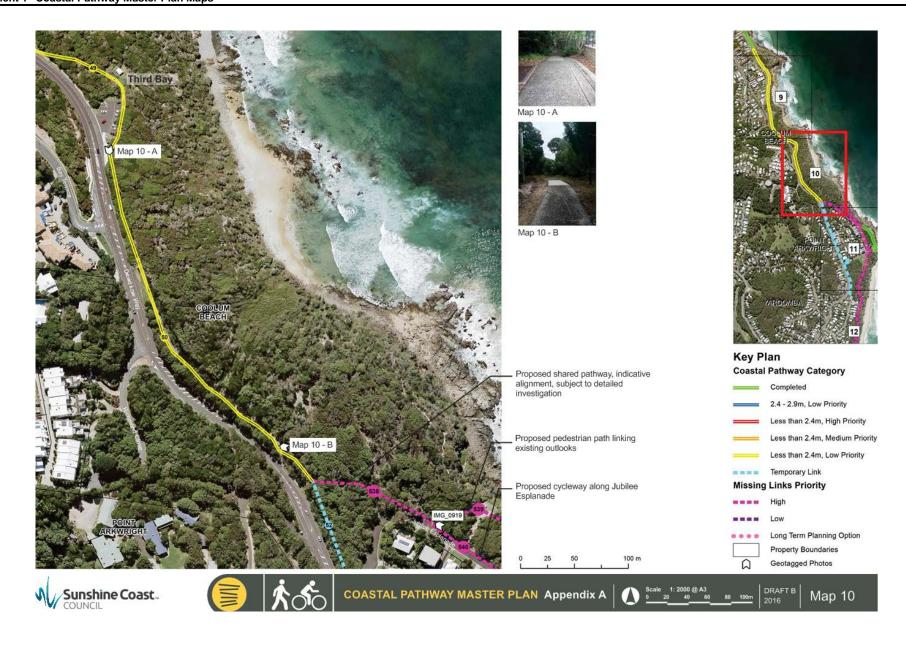








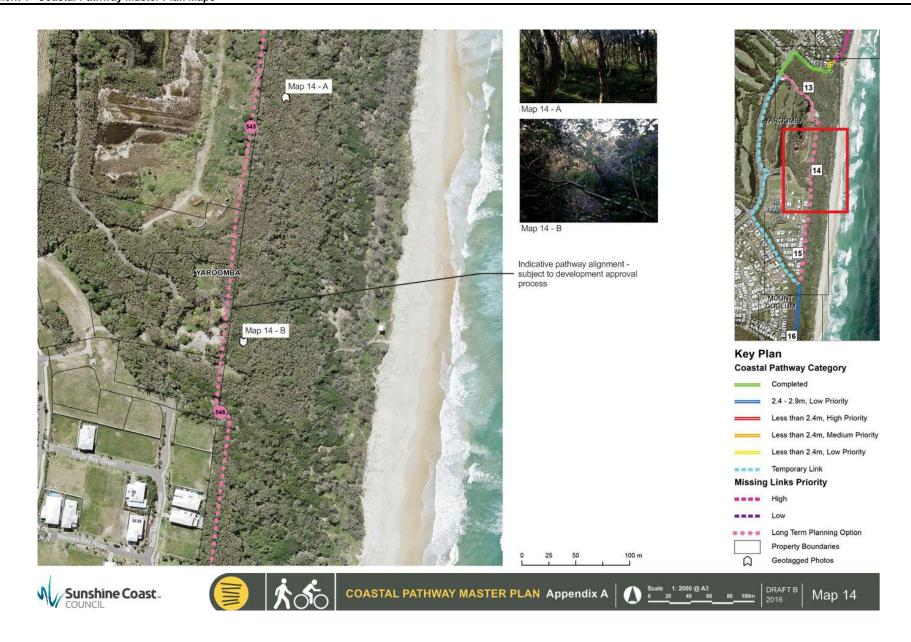








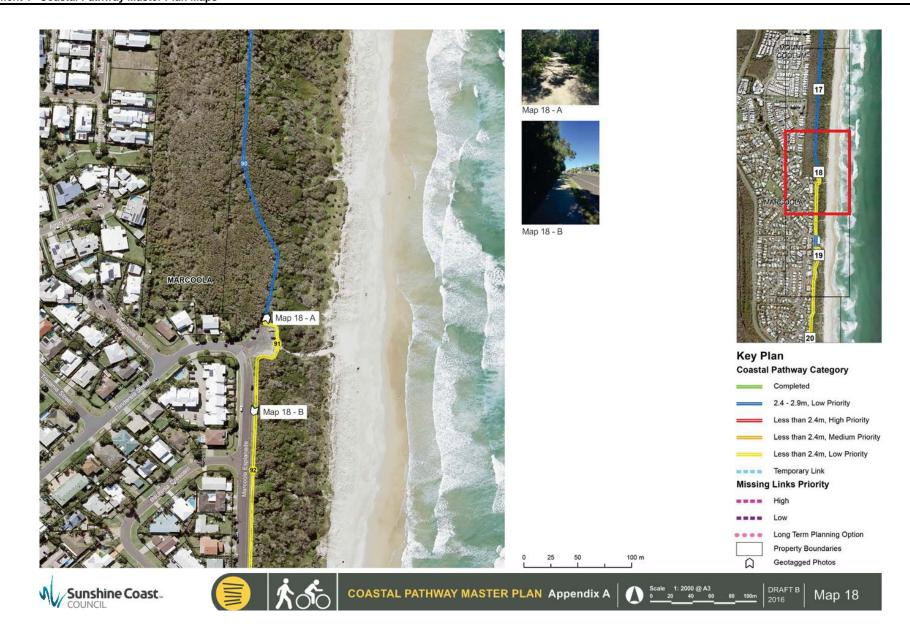









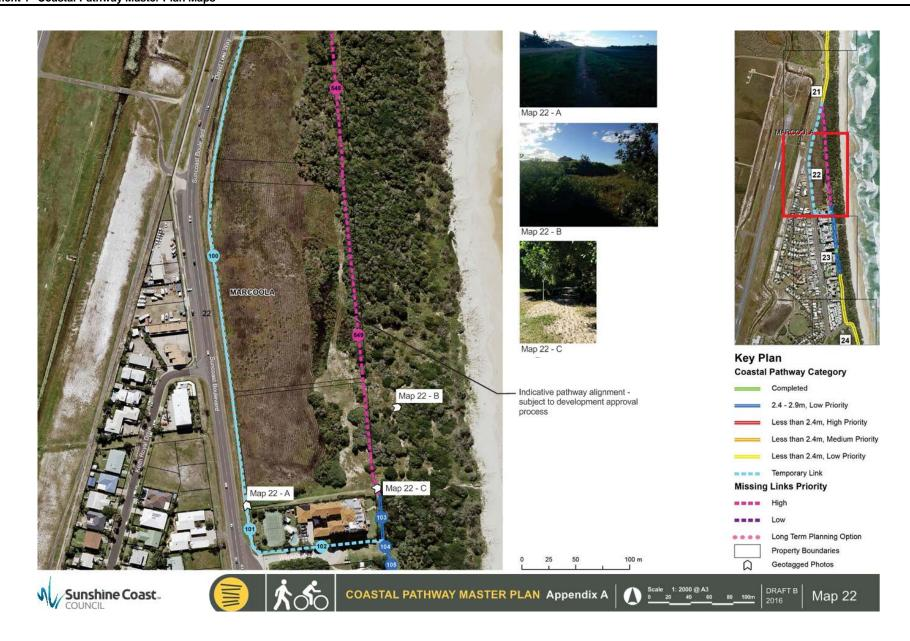









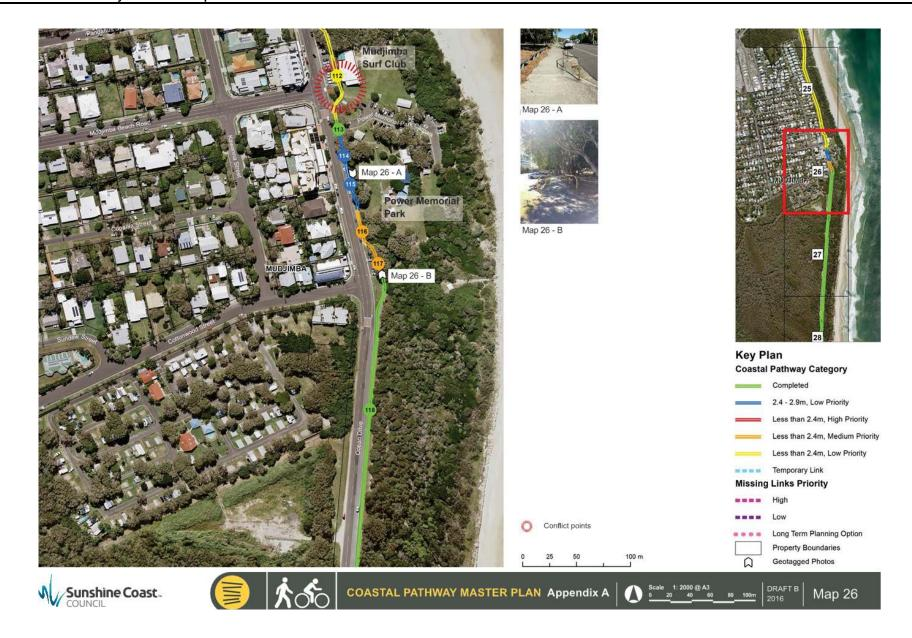


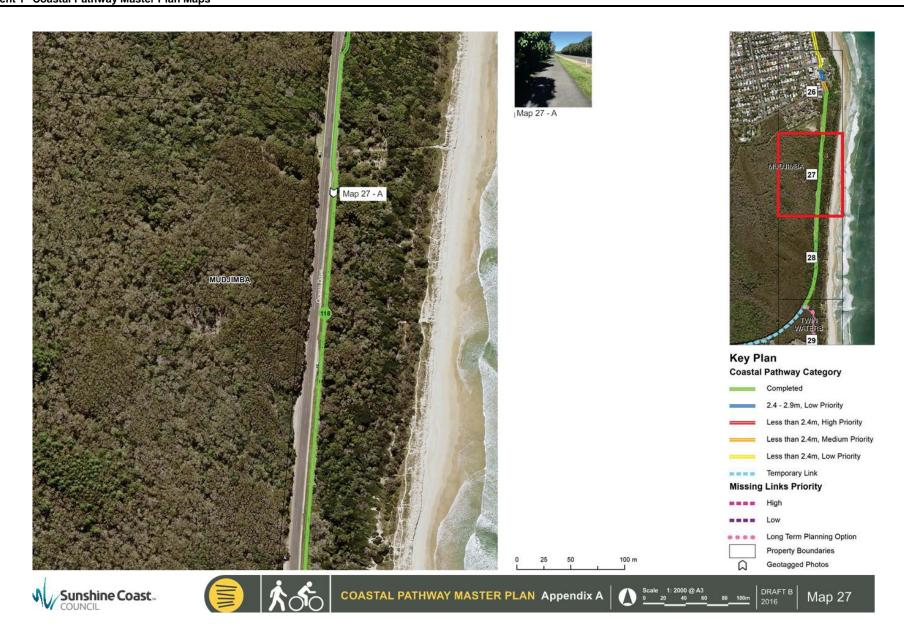


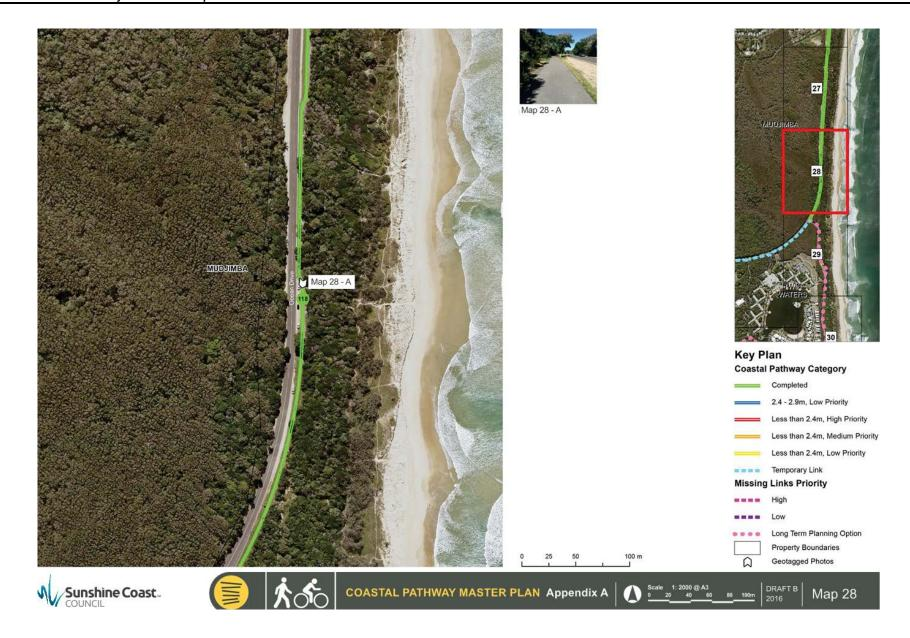







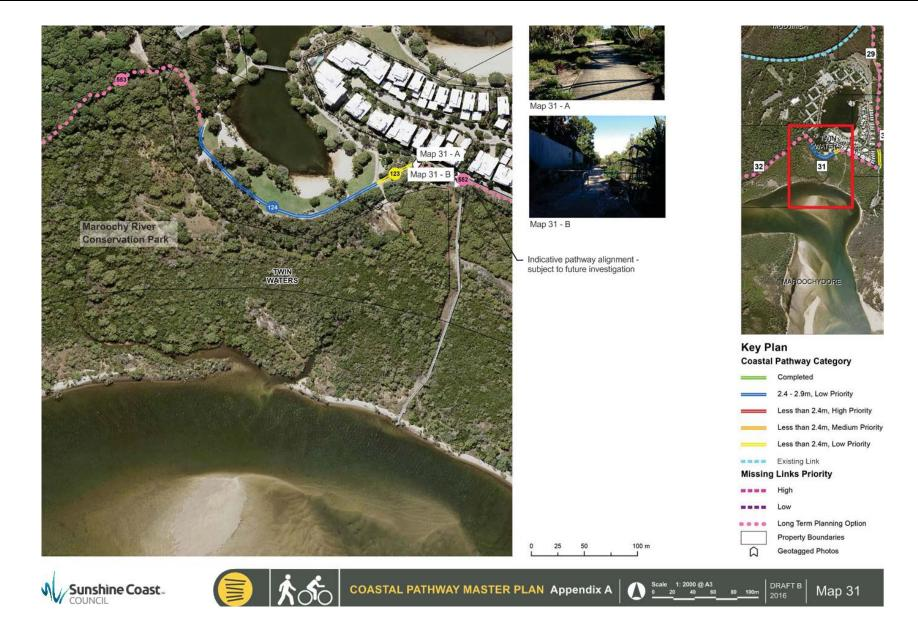


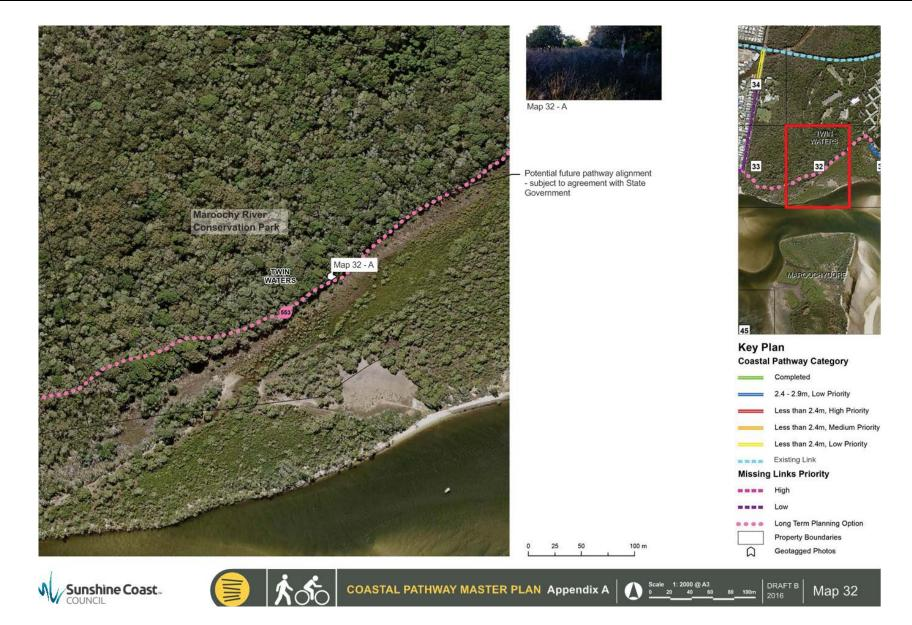




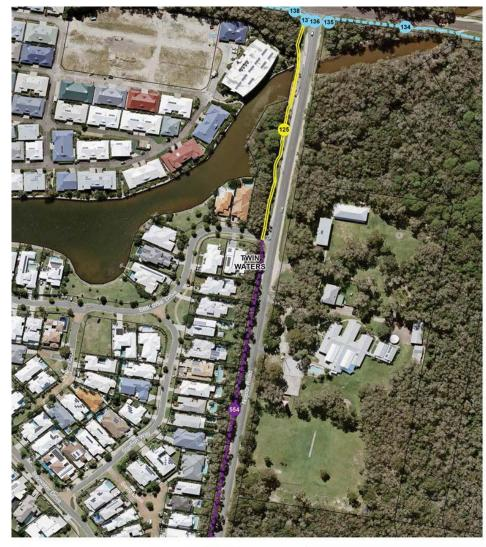
















2.4 - 2.9m, Low Priority Less than 2.4m, High Priority Less than 2.4m, Medium Priority Less than 2.4m, Low Priority Existing Link

Missing Links Priority

Long Term Planning Option **Property Boundaries**

Geotagged Photos







COASTAL PATHWAY MASTER PLAN Appendix A



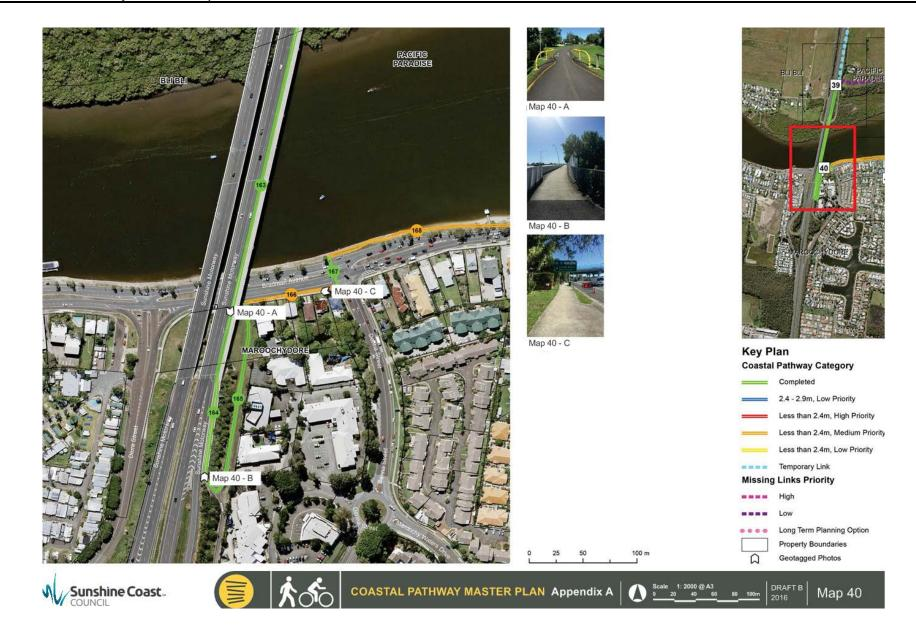


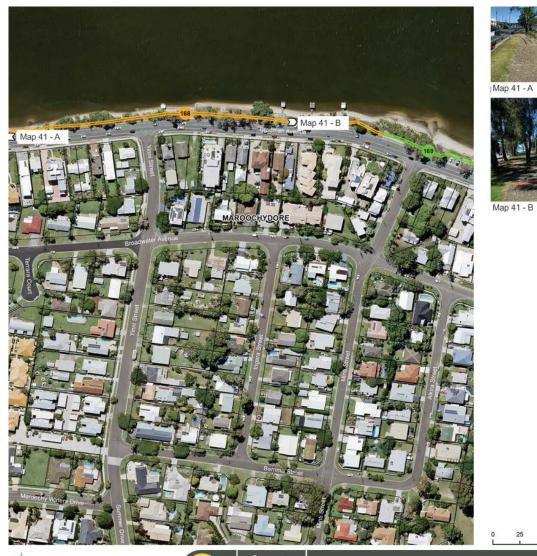














Temporary Link **Missing Links Priority**

Long Term Planning Option Property Boundaries

Geotagged Photos









Coastal Pathway Category

2.4 - 2.9m, Low Priority
Less than 2.4m, High Priority

Less than 2.4m, Medium Priority

Less than 2.4m, Low Priority

Temporary Link

Missing Links Priority

Low
Long Term Planning Option
Property Boundaries
Geotagged Photos








COASTAL PATHWAY MASTER PLAN Appendix A



DRAFT B 2016





|Map 43 - A



Key Plan Coastal Pathway Category

2.4 - 2.9m, Low Priority Less than 2.4m, High Priority Less than 2.4m, Medium Priority Less than 2.4m, Low Priority Temporary Link **Missing Links Priority**

Long Term Planning Option Property Boundaries

Geotagged Photos








COASTAL PATHWAY MASTER PLAN Appendix A














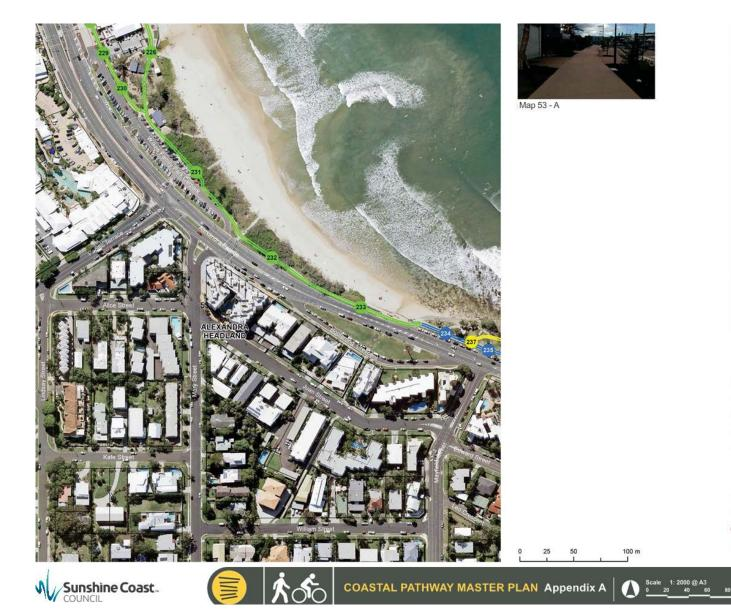











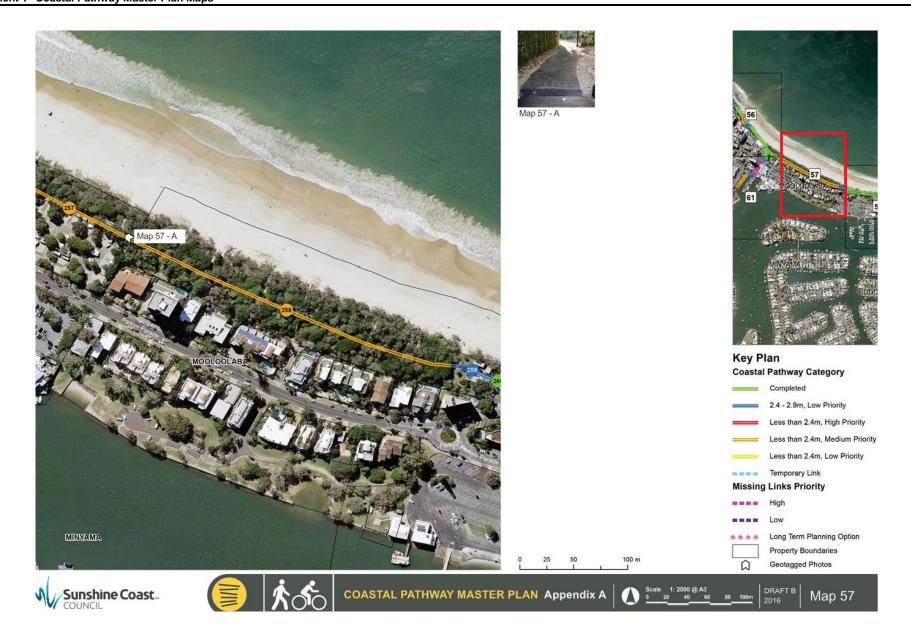















Less than 2.4m, Medium Priority Less than 2.4m, Low Priority

Long Term Planning Option Property Boundaries

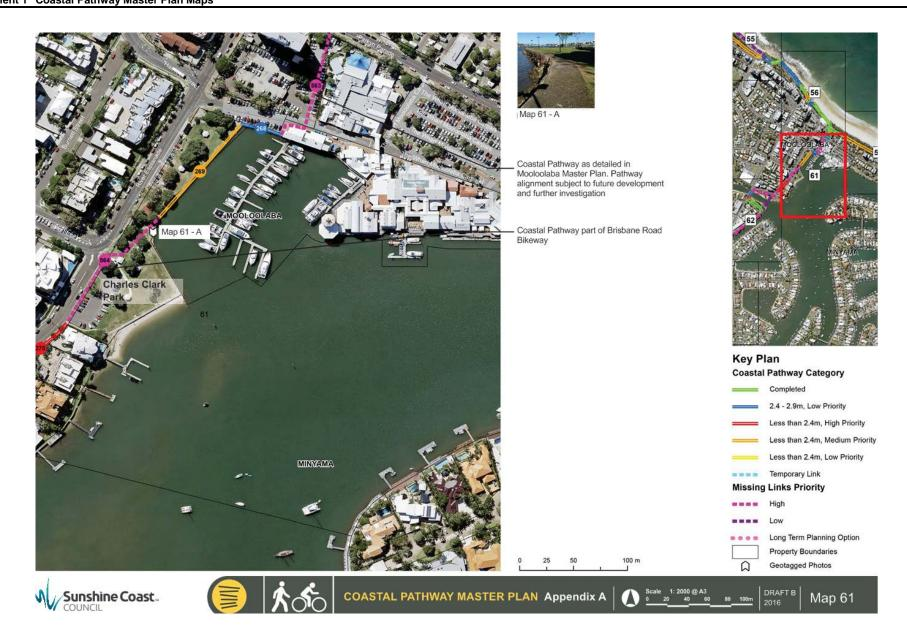
Map 58

Geotagged Photos

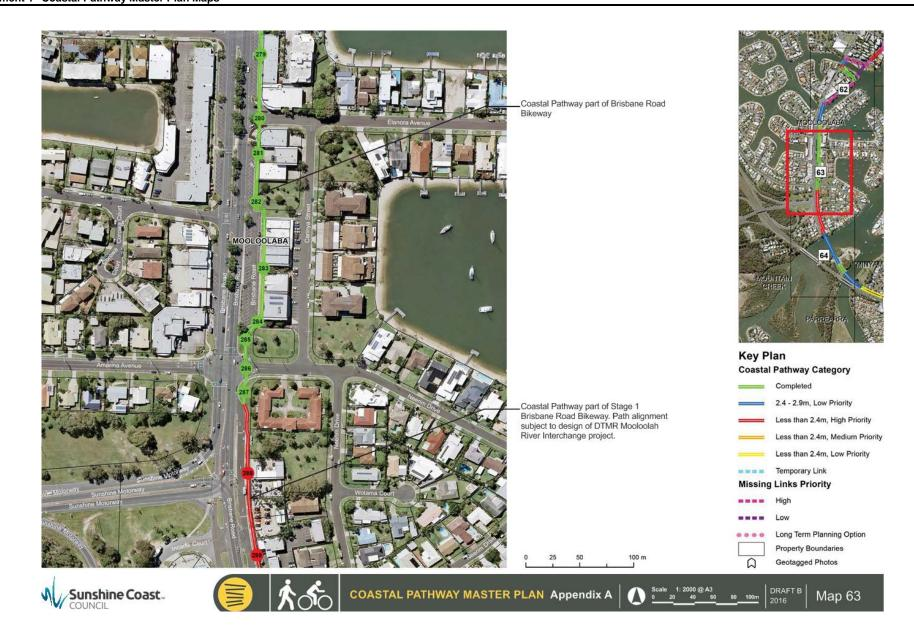
Temporary Link



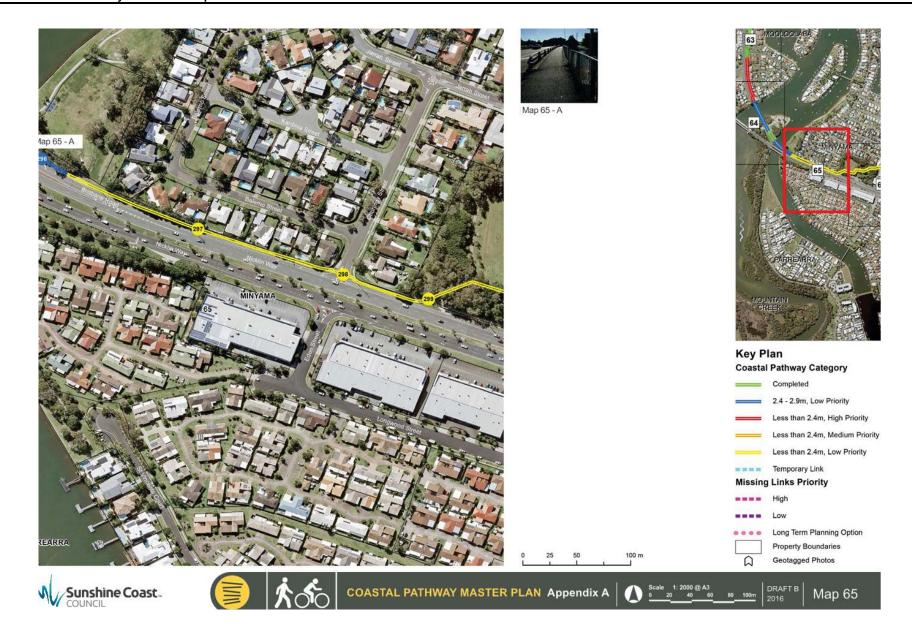








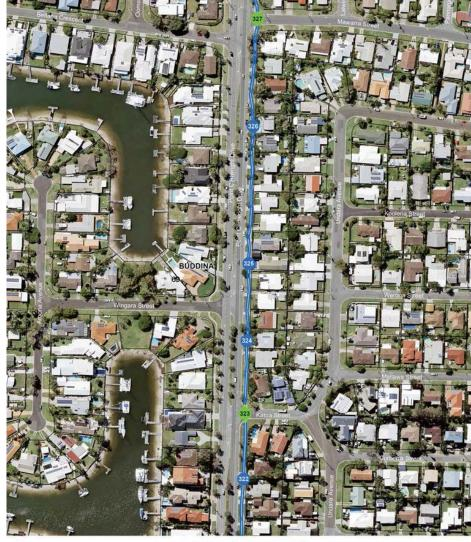














Coastal Pathway Category

2.4 - 2.9m, Low Priority Less than 2.4m, High Priority Less than 2.4m, Medium Priority Less than 2.4m, Low Priority Temporary Link **Missing Links Priority**

0

Long Term Planning Option Property Boundaries

Geotagged Photos

Sunshine Coast...






COASTAL PATHWAY MASTER PLAN Appendix A

















COASTAL PATHWAY MASTER PLAN Appendix A







Coastal Pathway Category

Completed 2.4 - 2.9m, Low Priority Less than 2.4m, High Priority

Less than 2.4m, Medium Priority Less than 2.4m, Low Priority

Temporary Link

Missing Links Priority

Long Term Planning Option Property Boundaries

Geotagged Photos





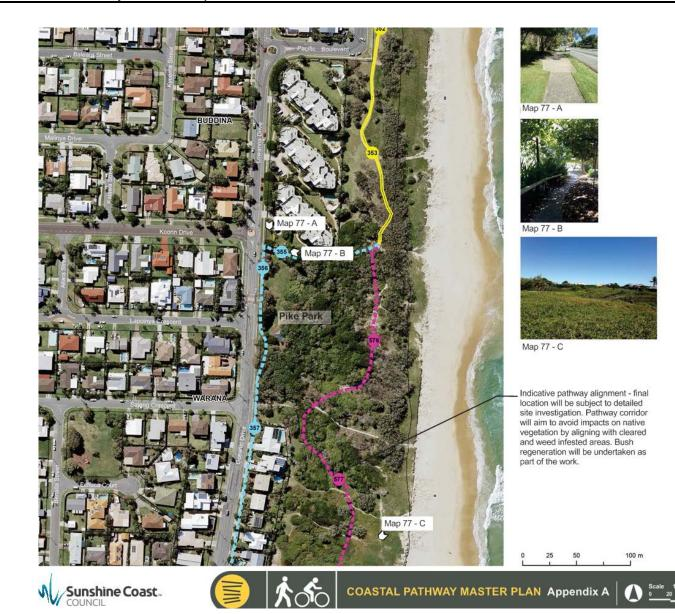


COASTAL PATHWAY MASTER PLAN Appendix A



















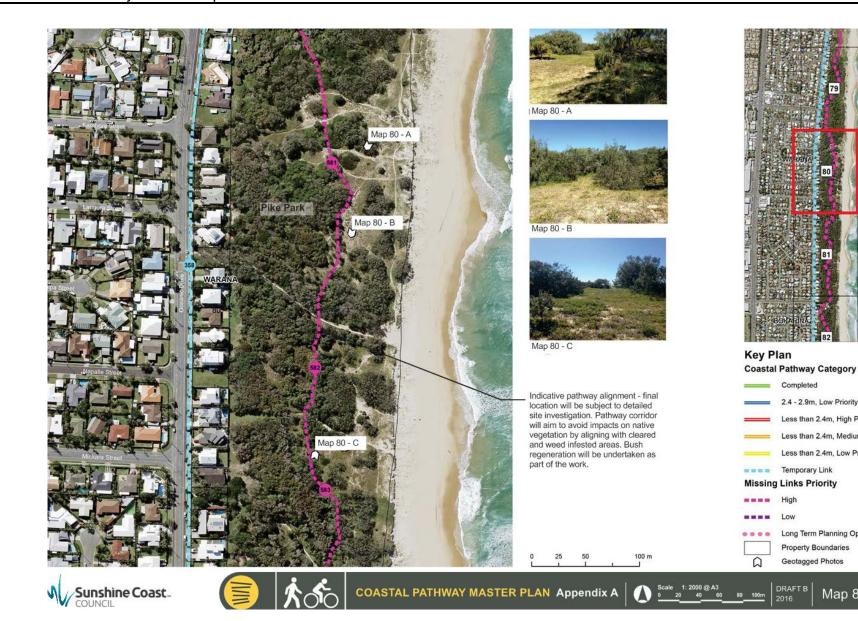


COASTAL PATHWAY MASTER PLAN Appendix A



DRAFT B





Completed

Temporary Link

2.4 - 2.9m, Low Priority Less than 2.4m, High Priority

Less than 2.4m, Medium Priority Less than 2.4m, Low Priority

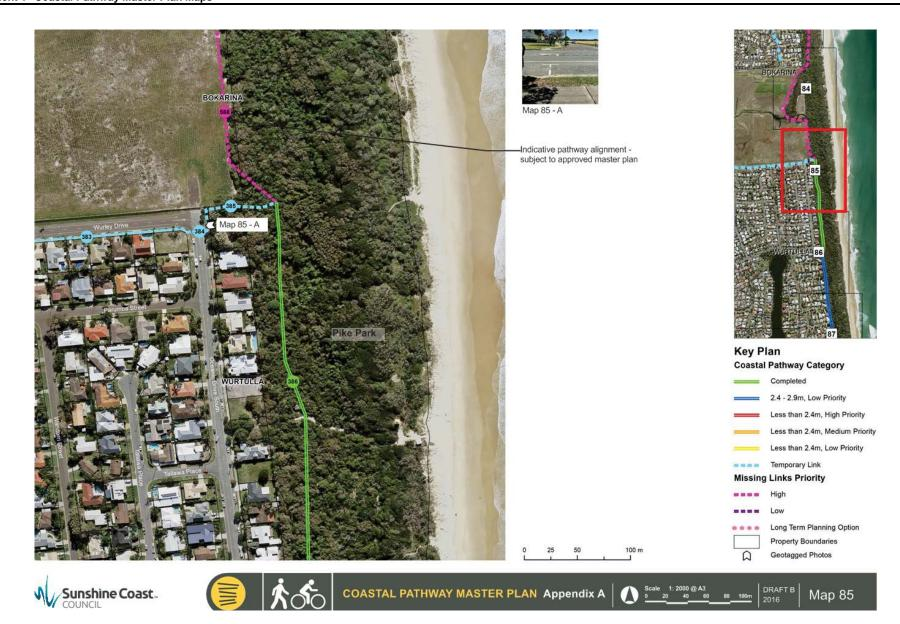
Long Term Planning Option Property Boundaries Geotagged Photos



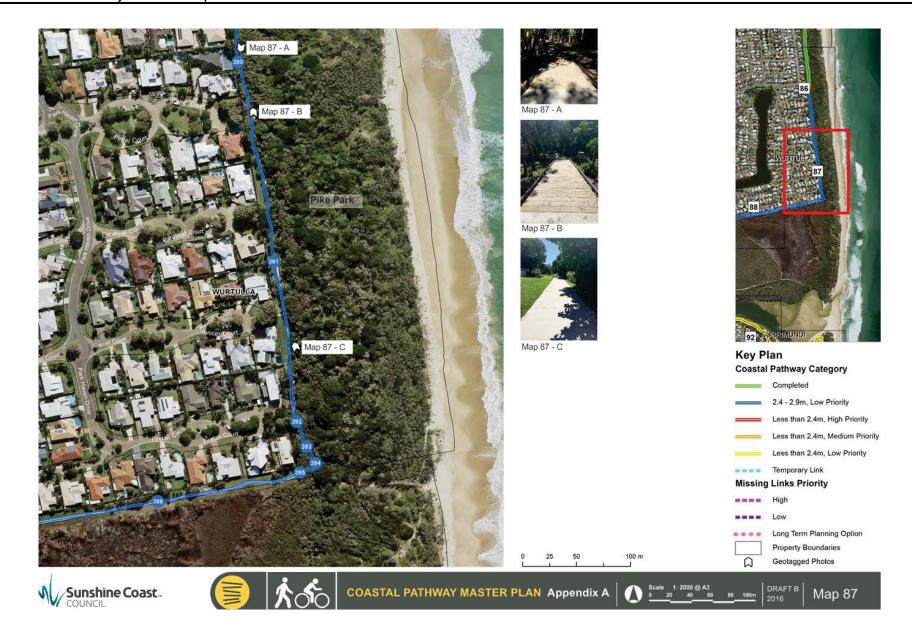




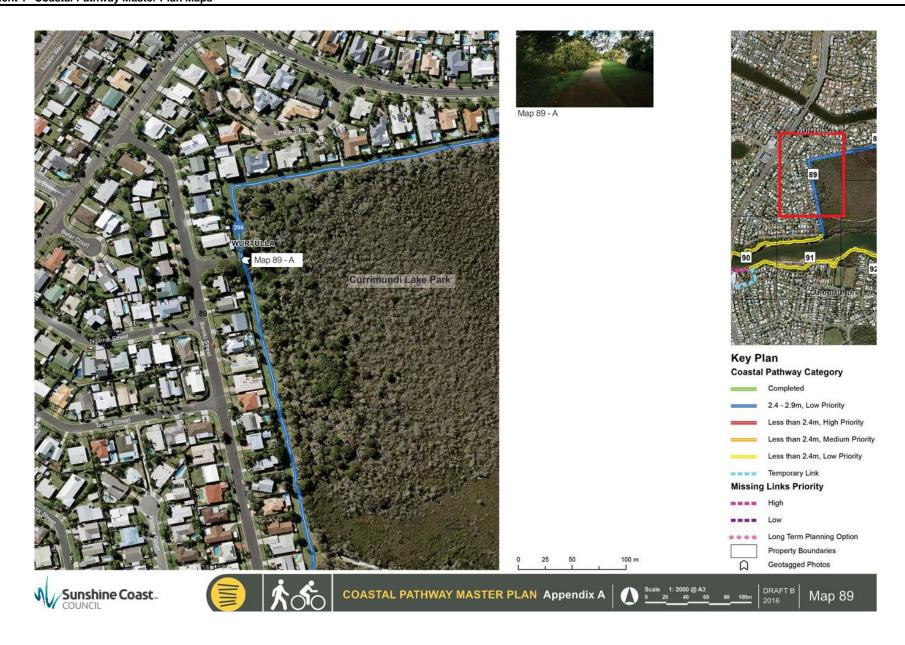


















Map 91 - A





Key Plan

Coastal Pathway Category Completed

2.4 - 2.9m, Low Priority Less than 2.4m, High Priority

Less than 2.4m, Medium Priority Less than 2.4m, Low Priority

Temporary Link

Missing Links Priority

Long Term Planning Option Property Boundaries

Geotagged Photos

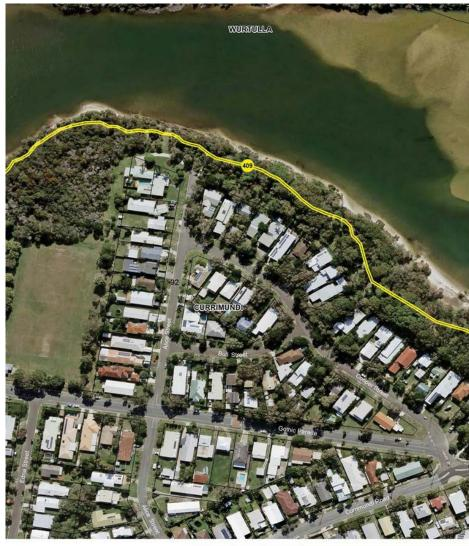






COASTAL PATHWAY MASTER PLAN Appendix A







Coastal Pathway Category

2.4 - 2.9m, Low Priority Less than 2.4m, High Priority Less than 2.4m, Medium Priority Less than 2.4m, Low Priority Temporary Link **Missing Links Priority**

Long Term Planning Option Property Boundaries

Geotagged Photos





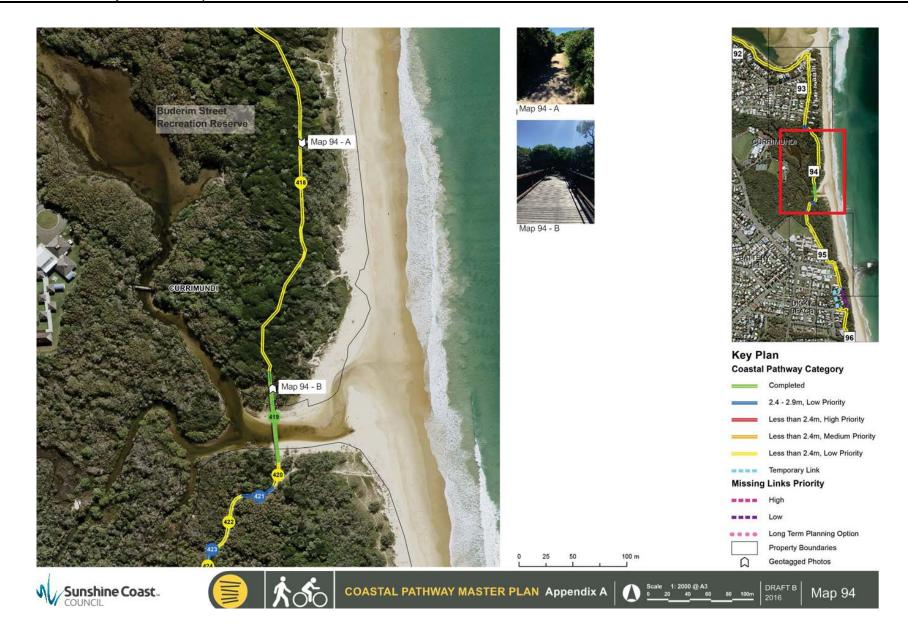


COASTAL PATHWAY MASTER PLAN Appendix A






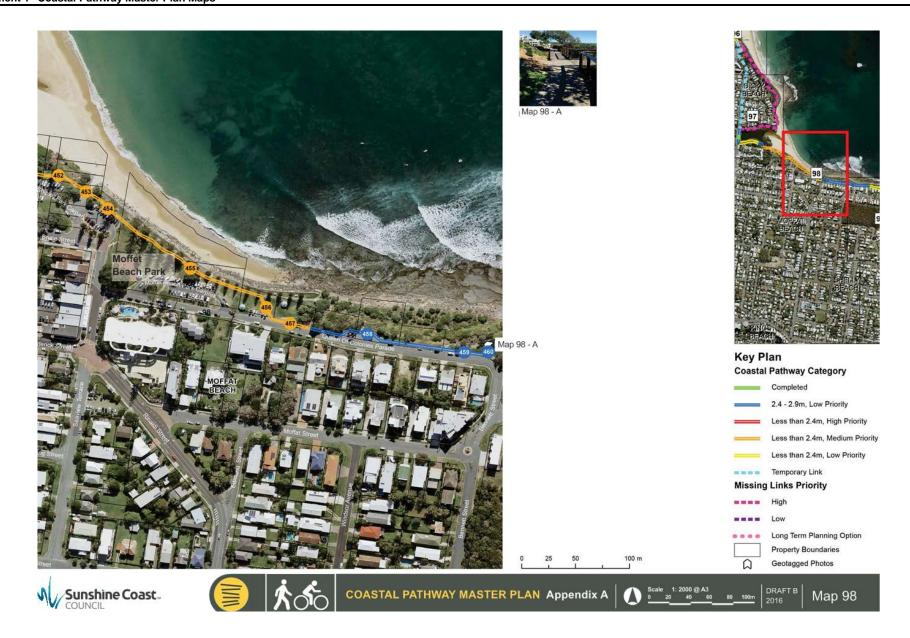






















COASTAL PATHWAY MASTER PLAN Appendix A



DRAFT E

Map 99

Long Term Planning Option Property Boundaries Geotagged Photos







Less than 2.4m, High Priority Less than 2.4m, Medium Priori Less than 2.4m, Low Priority Temporary Link Missing Links Priority

Long Term Planning Option

Property Boundaries Geotagged Photos







COASTAL PATHWAY MASTER PLAN Appendix A











2.4 - 2.9m, Low Priority Less than 2.4m, High Priority

Less than 2.4m, Medium Priority

Less than 2.4m, Low Priority Temporary Link

Missing Links Priority

Long Term Planning Option Property Boundaries

Geotagged Photos



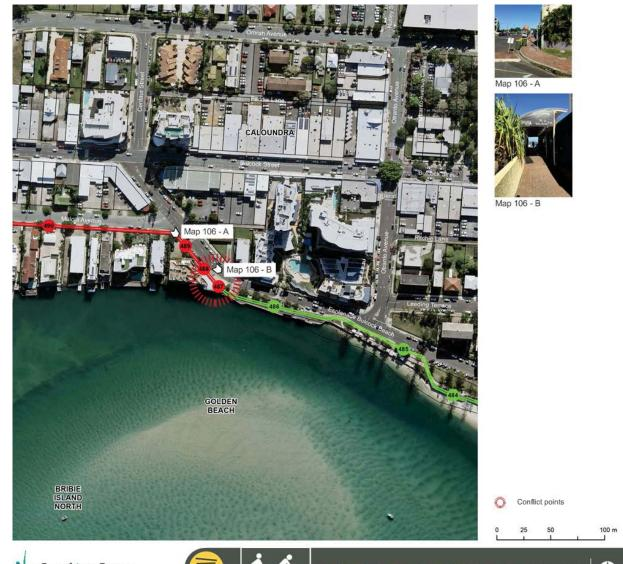




COASTAL PATHWAY MASTER PLAN Appendix A















COASTAL PATHWAY MASTER PLAN Appendix A



DRAFT B 2016





Key Plan Coastal Pathway Category

Completed 2.4 - 2.9m, Low Priority Less than 2.4m, High Priority Less than 2.4m, Medium Priority Less than 2.4m, Low Priority Temporary Link **Missing Links Priority**

Long Term Planning Option

Property Boundaries

Geotagged Photos









Ney Plan

Coastal Pathway Category

2.4 - 2.9m, Low Priority
Less than 2.4m, High Priority

Less than 2.4m, Medium Priority

Less than 2.4m, Low Priority

Temporary Link

Missing Links Priority

High
Low
Long Term Planning Option
Property Boundaries
Geotagged Photos








COASTAL PATHWAY MASTER PLAN Appendix A



DRAFT B 2016





Key Plan Coastal Pathway Category

Completed 2.4 - 2.9m, Low Priority Less than 2.4m, Medium Priority Less than 2.4m, Low Priority Temporary Link **Missing Links Priority**

Long Term Planning Option Property Boundaries Geotagged Photos







COASTAL PATHWAY MASTER PLAN Appendix A









Key Plan

Coastal Pathway Category

Completed 2.4 - 2.9m, Low Priority Less than 2.4m, High Priority Less than 2.4m, Medium Priority Less than 2.4m, Low Priority Temporary Link

Missing Links Priority

Long Term Planning Option Property Boundaries Geotagged Photos







COASTAL PATHWAY MASTER PLAN Appendix A













Coastal Pathway Category



Long Term Planning Option
Property Boundaries

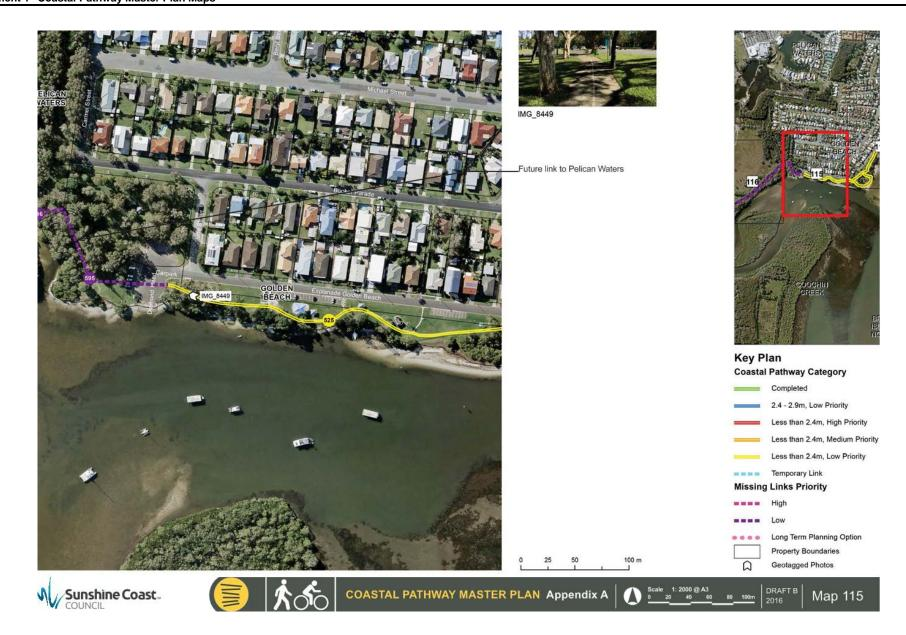
Geotagged Photos

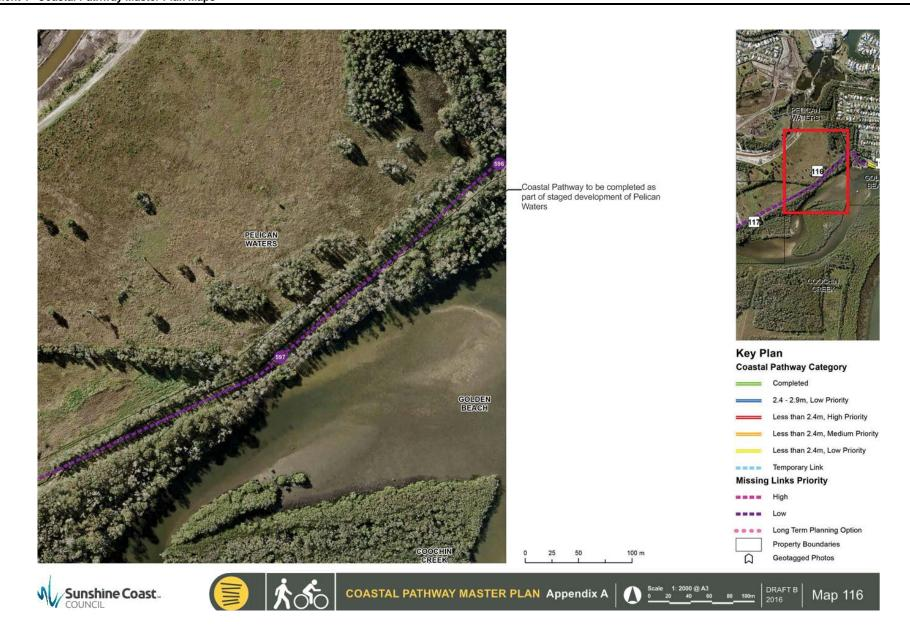
Scale 1: 2000 @ A3 0 20 40 60 80 100m


DRAFT B 1016

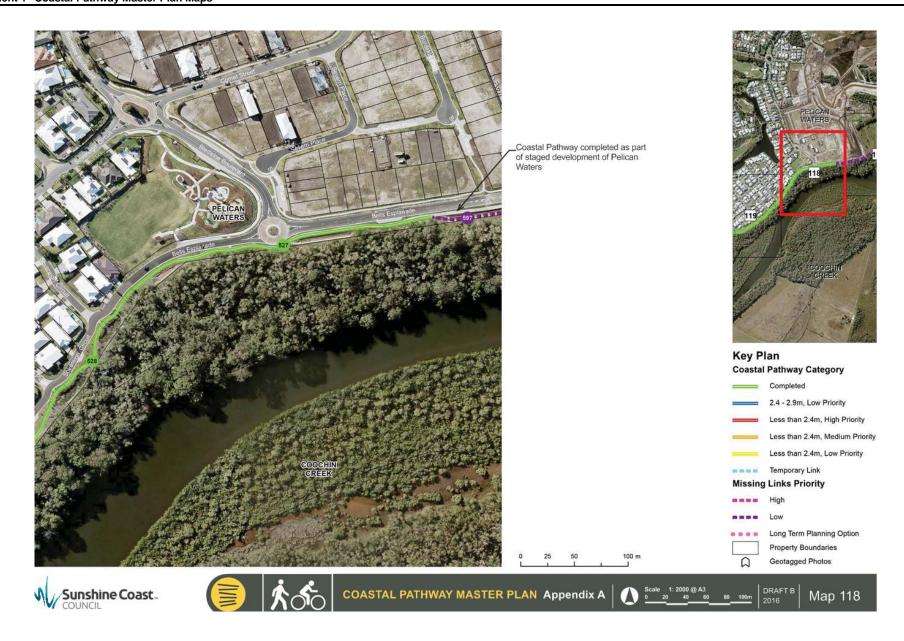
















APPENDIX A Coastal Pathway Master Plan Maps

DRAFT B July 2016

COASTAL PATHWAY MASTER PLAN

© Sunshine Coast Regional Council 2009-current. Sunshine Coast Council™ is a registered trademark of Sunshine Coast Regional Council.

www.sunshinecoast.qld.gov.au

mail@sunshinecoast.qld.gov.au T 07 5475 7272 F 07 5475 7277 Locked Bag 72 Sunshine Coast Mail Centre Qld 4560

