


Map 1 - A



Map 1 - B



50

25



Map 1 - A

Map 1 - B

tavana Road East



Noosa National Park

COOLUM BEACH

COASTAL PATHWAY MASTER PLAN Appendix A



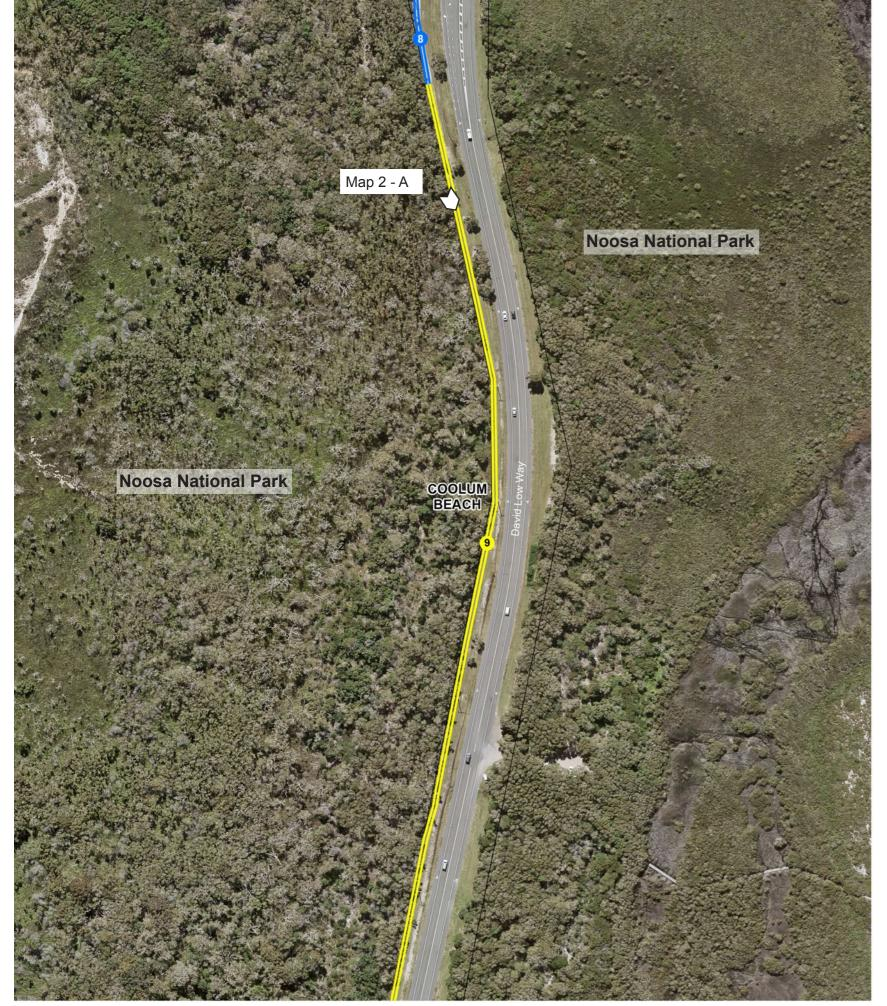
100 m



Key Plan **Coastal Pathway Category**

_	Completed
_	2.4 - 2.9m, Low Priority
	Less than 2.4m, High Priority
	Less than 2.4m, Medium Priority
	Less than 2.4m, Low Priority
	Temporary Link
Missing	Links Priority
	High
	Low
	Long Term Planning Option
	Property Boundaries
Ω	Geotagged Photos





Map 2 - A

100 m 50 25





COASTAL PATHWAY MASTER PLAN Appendix A





Key Plan **Coastal Pathway Category**

	Completed
	2.4 - 2.9m, Low Priority
	Less than 2.4m, High Priority
	Less than 2.4m, Medium Priority
	Less than 2.4m, Low Priority
	Temporary Link
Missing	Links Priority
	High
	Low
	Long Term Planning Option
	Property Boundaries
Ω	Geotagged Photos

Map 2





Map 3 - A

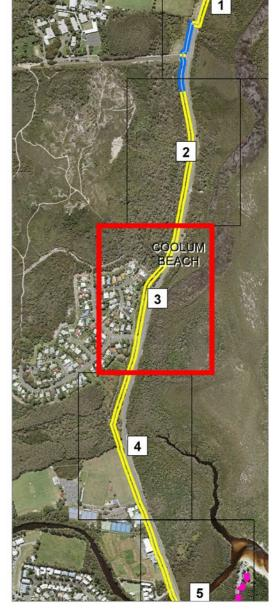
100 m 50





COASTAL PATHWAY MASTER PLAN Appendix A





Key Plan **Coastal Pathway Category**

	Completed
	2.4 - 2.9m, Low Priority
_	Less than 2.4m, High Priority
_	Less than 2.4m, Medium Priority
_	Less than 2.4m, Low Priority
	Temporary Link
Missing	Links Priority
	High
	Low
	Long Term Planning Option
	Property Boundaries
Â	Geotagged Photos

Мар 3







COASTAL PATHWAY MASTER PLAN Appendix A



100 m



Key Plan **Coastal Pathway Category**

	Completed
	2.4 - 2.9m, Low Priority
—	Less than 2.4m, High Priority
	Less than 2.4m, Medium Priority
_	Less than 2.4m, Low Priority
	Temporary Link
Missing	Links Priority
	High
	Low
	Long Term Planning Option
	Property Boundaries
	Geotagged Photos

Map 4







Map 5 - B



Map 5 - C

Indicative pathway alignment - final alignment subject to further detailed investigation



50

25



100 m



Key Plan **Coastal Pathway Category**

_	Completed
_	2.4 - 2.9m, Low Priority
_	Less than 2.4m, High Priority
	Less than 2.4m, Medium Priority
	Less than 2.4m, Low Priority
	Temporary Link
Missing	Links Priority
	High
	Low
	Long Term Planning Option
	Property Boundaries
Â	Geotagged Photos

Map 5







COASTAL PATHWAY MASTER PLAN Appendix A





Key Plan **Coastal Pathway Category**

	Completed
_	2.4 - 2.9m, Low Priority
	Less than 2.4m, High Priority
	Less than 2.4m, Medium Priority
	Less than 2.4m, Low Priority
	Temporary Link
Missing	Links Priority
	High
	Low
	Long Term Planning Option
	Property Boundaries
Ω	Geotagged Photos

Map 6







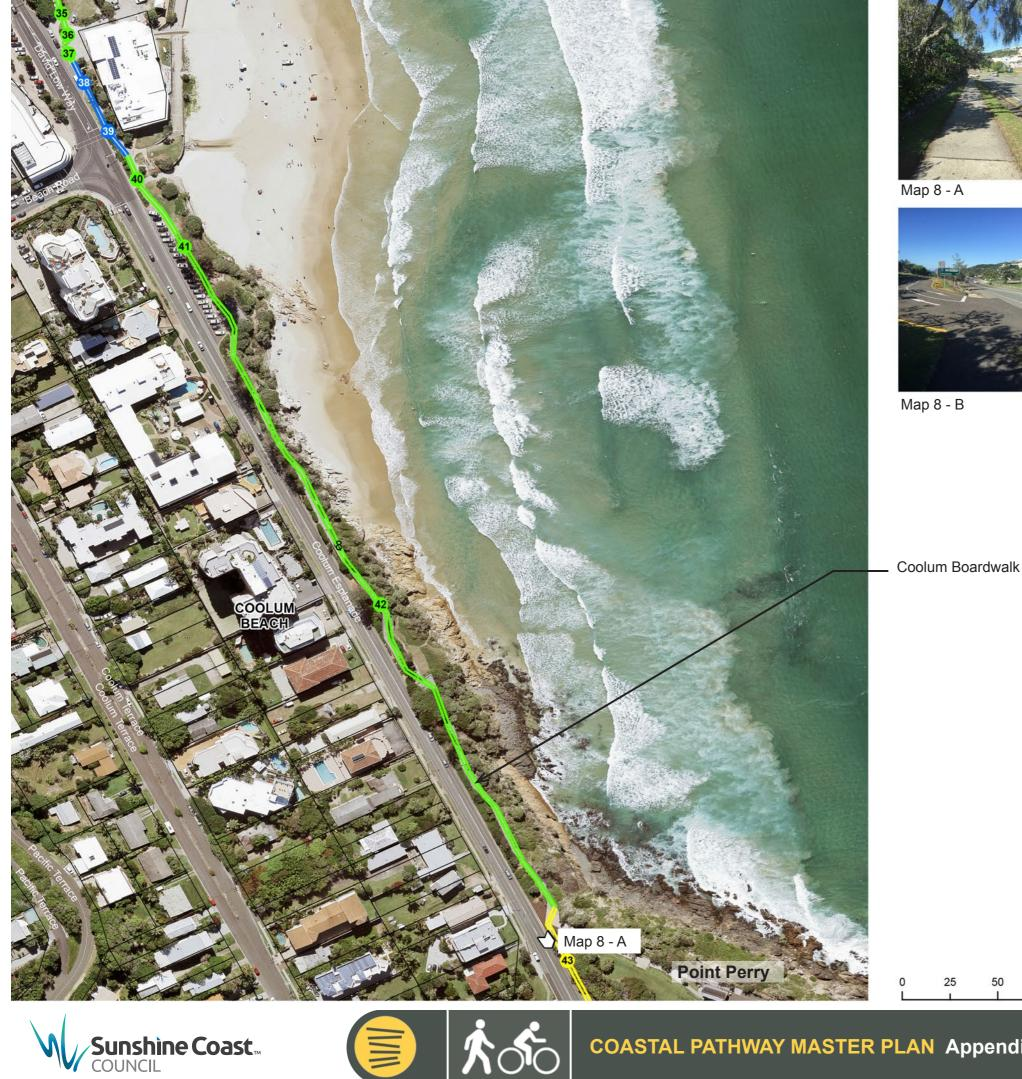




Key Plan **Coastal Pathway Category**

	Completed
_	2.4 - 2.9m, Low Priority
_	Less than 2.4m, High Priority
_	Less than 2.4m, Medium Priority
	Less than 2.4m, Low Priority
	Temporary Link
Missing	Links Priority
	High
	Low
	Long Term Planning Option
	Property Boundaries
	Geotagged Photos





M

50



100 m



Key Plan **Coastal Pathway Category**

	Completed
	2.4 - 2.9m, Low Priority
	Less than 2.4m, High Priority
	Less than 2.4m, Medium Priority
_	Less than 2.4m, Low Priority
	Temporary Link
Missing	Links Priority
	High
	Low
••••	Low
 Ω	Low Long Term Planning Option







Map 9 - A



COASTAL PATHWAY MASTER PLAN Appendix A



100 m

50


25



Key Plan **Coastal Pathway Category**

	Completed
	2.4 - 2.9m, Low Priority
	Less than 2.4m, High Priority
	Less than 2.4m, Medium Priority
_	Less than 2.4m, Low Priority
	Temporary Link
Missing	Links Priority
	High
	Low
	Low Long Term Planning Option
••••	
 Ω	Long Term Planning Option









COASTAL PATHWAY MASTER PLAN Appendix A



100 m



Key Plan **Coastal Pathway Category**

	Completed
_	2.4 - 2.9m, Low Priority
_	Less than 2.4m, High Priority
_	Less than 2.4m, Medium Priority
_	Less than 2.4m, Low Priority
	Temporary Link
Missing	Links Priority
	High
	Low
	Long Term Planning Option
	Property Boundaries
Â	Geotagged Photos

