
VISION

MEMORABLE 'TO CRFATE А REGIONAL SPORTS AND DISTRICT LEVEL RECREATION FACILITY THAT REFLECTS THE SITE'S CHARACTER AND PROMOTES COUNCIL'S VISION A HEALTHY, SMART AND FOR CREATIVE COMMUNITY'

LEGEND

- (1) Shared Clubhouse Facilities for Cricket and Soccer
- (2) Shared Clubhouse Plaza and 'The Green' A shallow sloping space for social events and gatherings
- (3) Oval Field Precinct Premier Oval
- (4) Oval Field Precinct Second Oval
- (5) Cricket Training Nets
- 6 Rectangular Field Precinct Premier Field
- (7) Rectangular Field Precinct
- (8) Expansion Field Precinct (4 x Rectangular Fields with Oval Overlay)
- (9) Hardcourts Precinct and Clubhouse
- 10) Indoor Recreation Centre
- (1) Youth Activity Plaza Wheeled / Peddle, Ninja Warrior / Parkour, Cycle (Pump) Track, Shelters, BBQ and Toilet Facilities. Cafe Opportunity.
- (12) Children's Playground with an All Abilities Area
- (13) Nature Themed Play Space and Open Space
- (14) Pathway Linking Sports / Recreation Precincts
-) Recreational Open Space (Event Opportunities)
- BBQ Shelters
- (17) Fitness Equipment Stations
- (18) Fitness Trail
- 9 Infrastructure for Events i.e Bump in Stages
- 20) Toilet Facilities (with Disc Golf Lockable Storage)
- (21) Criterium Track (Cycling) Entry with Shelter and Seating
- (22) Criterium Track 350m, 1km and 1.8km Circuits
- 23) Dog Park Large Dog Area
- (24) Dog Park Small Dog Area
- 25) Dog Park Agility Course
- (26) Dog Park Access, Car Park and Toilet Facilities
- (27) Potential Disc Golf Course
- 28) Pedestrian and Cycle Access and Pathway
- (29) Nature Trail Walking Routes
- (30) Wetland Trail, Bridges and Shelters Nature viewing
- (31) Existing Drainage Channels
- (32) Natural Drainage Channels
- 33 Lake (Irrigation Storage and Stormwater Detention)
- (34) Stormwater Harvesting Wetland (Treatment of runoff)
- b) Open Space and Tree Plantings
- 36) **Revegetation Planting**
- 37) Maintenance / Operations Facility
- 38) Car Parking
- Bus Drop Off / Collection Area
- 40 Bus Parking Area
- (41) Internal Road Raised Crossing and Slow Points
- (42) Future Proposed Electrical Easement (with overflow perpendicular parking)
- (43) Site Access Road subject to State Government Approvals
- (44) Wetland Trail Parking, Interpretation and Trail Head

Sunshine Coast



Honey Farm Road Sport & Recreation Precinct Final Master Plan

• CREATE A HIGHLY FUNCTIONAL REGIONAL

CREATE A UNIQUE DISTRICT RECREATION

ENVIRONMENT SYSTEMS SUCH AS WATER

CALOUNDRA ROAD ROUNDABOUT

March 2021 REV F

Issued














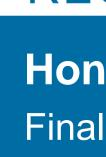


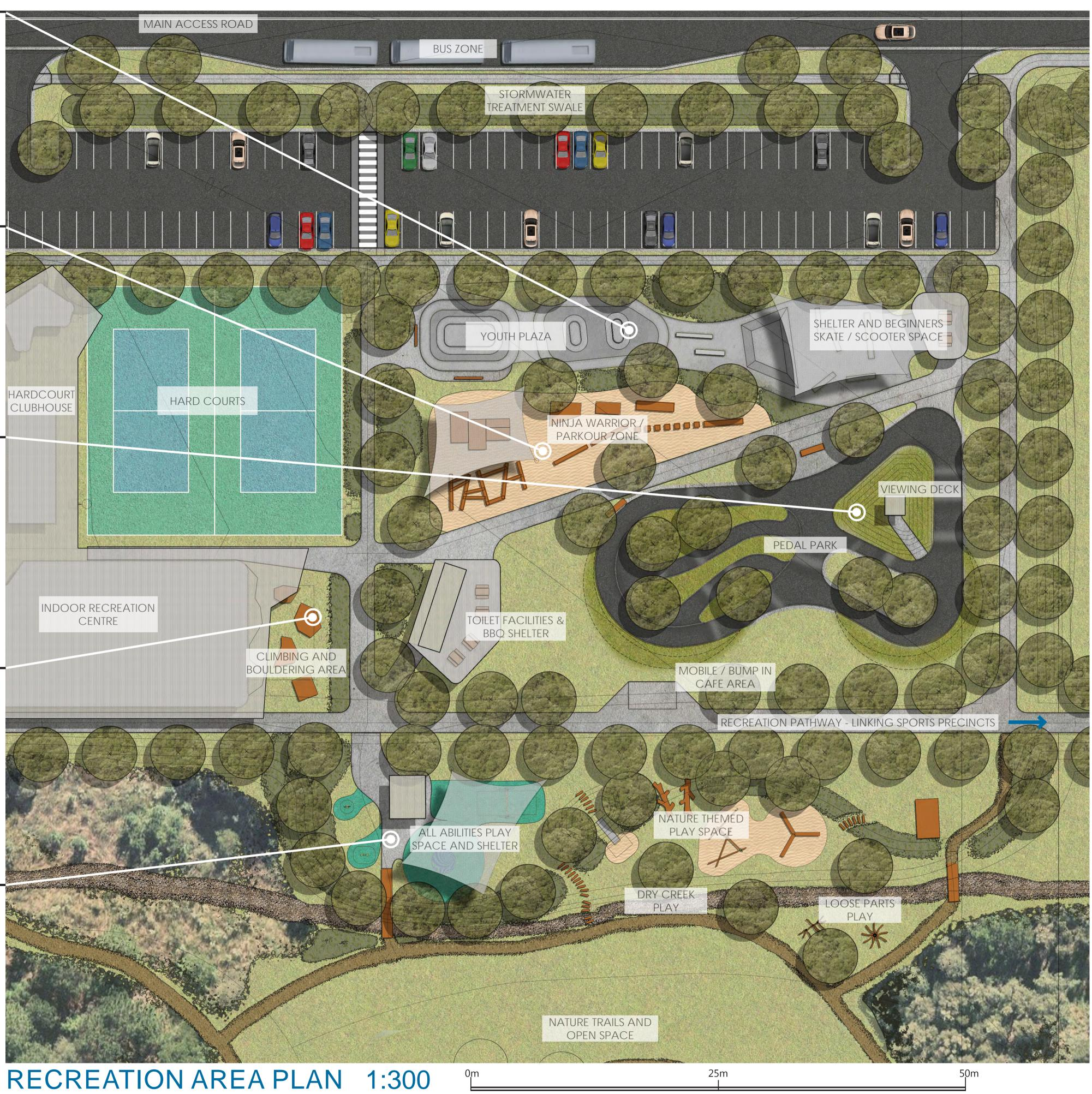
















1:300

Honey Farm Road Sport & Recreation Precinct Final Master Plan

March 2021

Issued



CHARACTER IMAGES















Honey Farm Road Sport & Recreation Precinct Final Master Plan



Issued March 2021



AERIAL VIEW FROM THE SOUTH EAST



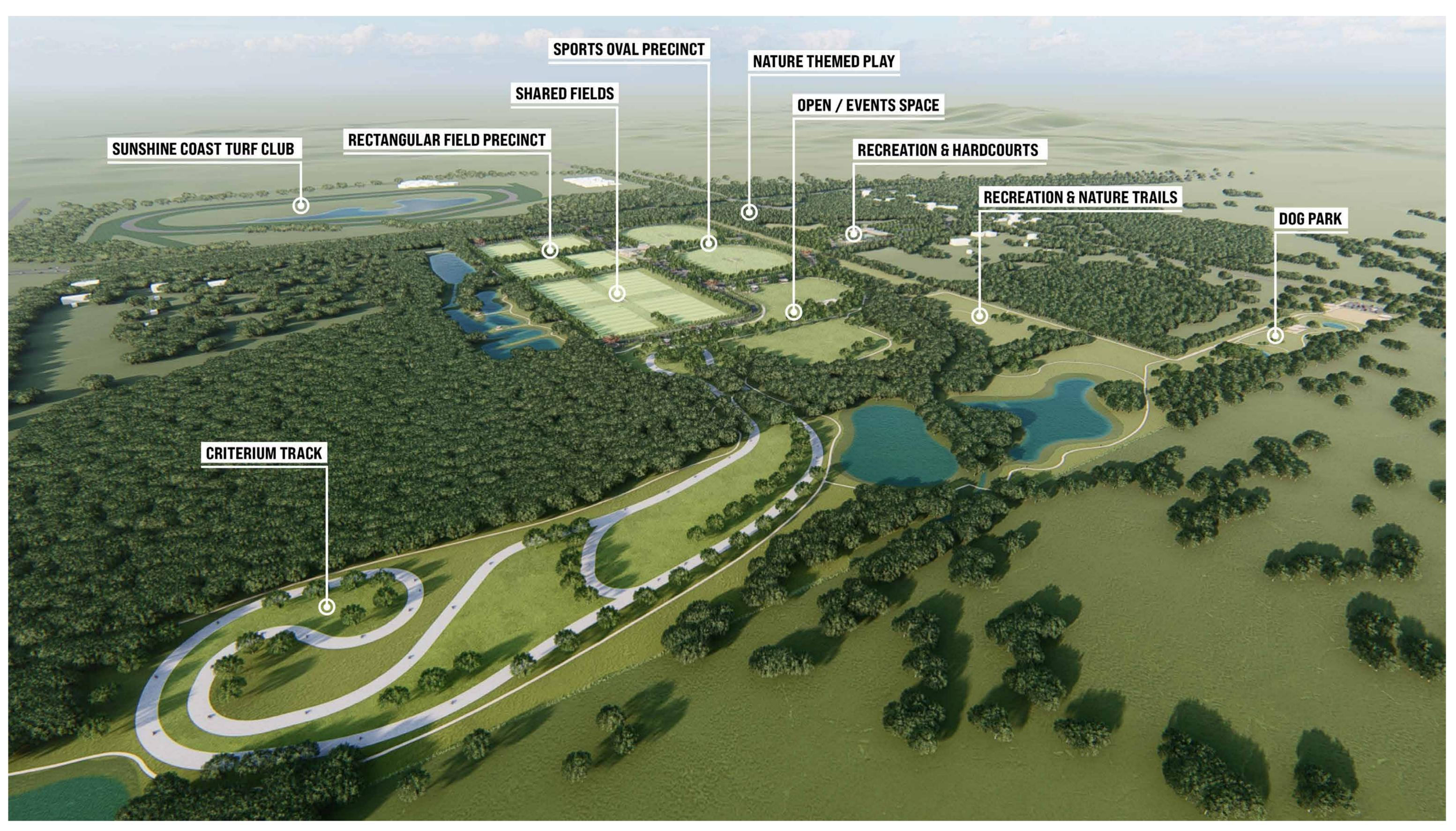
Honey Farm Road Sport & Recreation Precinct Final Master Plan

CRITERIUM TRACK



Issued

March 2021



AERIAL VIEW FROM THE NORTH



Honey Farm Road Sport & Recreation Precinct Final Master Plan



Issued

March 2021





AERIAL VIEW OF THE RECREATIONAL (YOUTH ACTIVITY AND CHILDREN'S PLAY AREA) WITH THE HARDCOURT PRECINCT BEHIND

Honey Farm Road Sport & Recreation Precinct Final Master Plan



Issued March 2021



VIEW OF RECREATIONAL OPEN SPACE AND SPORTS PRECINCT FROM THE NORTH



Honey Farm Road Sport & Recreation Precinct Final Master Plan



Issued March 2021