

— Design Profile Overlay

			Revisions		
No.	Ву	Date	Description	Chk	Арр
0	JTH	15/04/15	ORIGINAL_ISSUE	JTH	JTH
1					
2					
3					



CADASTRAL, ENGINEERING, MINING & HYDROGRAPHIC SURVEYORS

29 McCool Street Moranbah, QLD 4744 Ph: 07 4941 8376 Fax: 07 4941 8607 Mob: 0428 726 037

Email: admin@jthsurveys.com.au web site: www.jthsurveys.com.au

Hydrographic Survey
of Hideaway Canal System
Mooloolaba

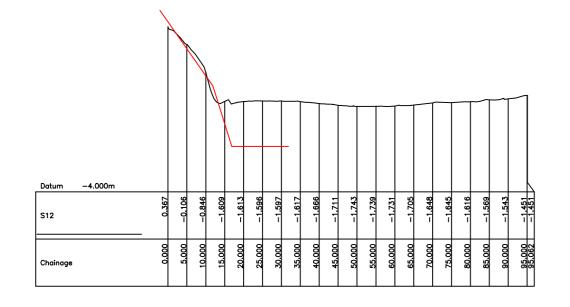
City/Locality/Site: Mooloolaba Local Authority: Sunshine Coast Council

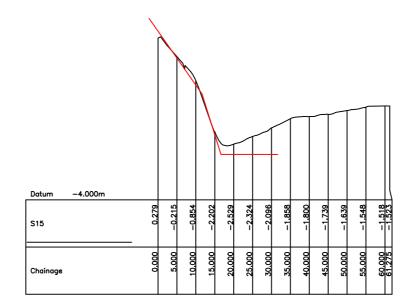
Vert. Datum	AHD		
Origin	OPM 105248	RL 4.532	\vdash
Contour Interval	0.5		-
Horz. Azimuth	GDA94		_
Coord. Datum Origin	MGA94 OPM 105248		_
Data File: 15201	10]

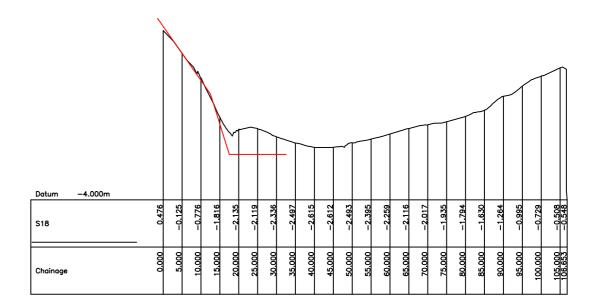
	Surveyed	JTH	02/04/15	
	Drawn	JTH	15/04/15	Г
_	Designed			
_	Checked	JTH	16/04/15	I`
	Approved	JTH	16/04/15	
_	Job Number	: 1520	10	

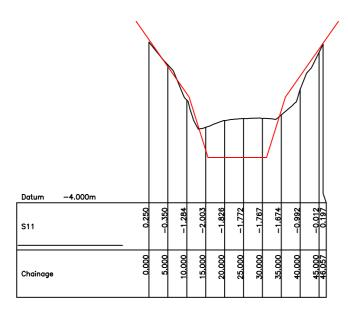
Scale Horz	1:1000 Vert 1:100	Origin	al at A2
Drawing Number	152010-JTH-150	402	Revision O
	Sheet 3 of 11		

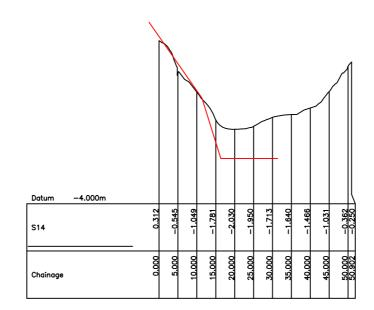
© COPYRIGHT JTH SURVEYS

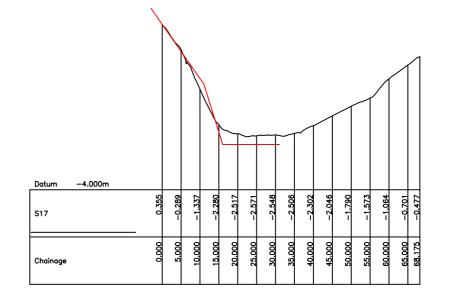


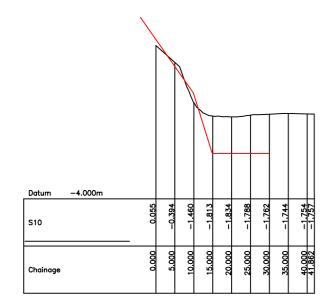


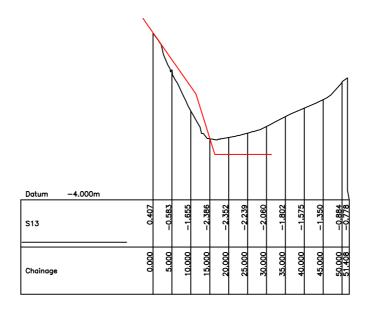


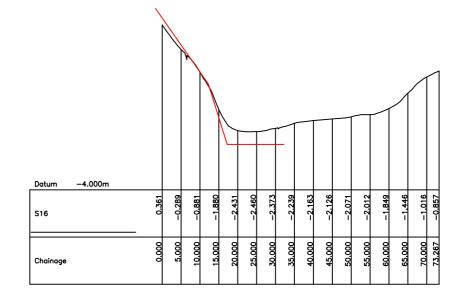












— Design Profile Overlay

			Revisions		
No.	Ву	Date	Description	Chk	Арр
0	JTH	15/04/15	ORIGINAL_ISSUE	JTH	JTH
1					
2					
3					



CADASTRAL, ENGINEERING, MINING
& HYDROGRAPHIC SURVEYORS

29 McCool Street Moranbah, QLD 4744 Ph: 07 4941 8376 Fax: 07 4941 8607 Mob: 0428 726 037

Email: admin@jthsurveys.com.au web site: www.jthsurveys.com.au

Hydrographic Survey
of Hideaway Canal System
Mooloolaba

City/Locality/Site:	Mooloolaba
Local Authority:	Sunshine Coast Council

Vert. Datum	AHD	
Origin	OPM 105248	RL 4.532
Contour Interval	0.5	
Horz. Azimuth	GDA94	
Coord. Datum Origin	MGA94 OPM 105248	
Data File: 15201	0	

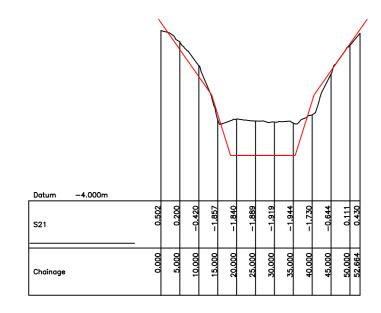
Surveyed	JTH	02/04/15
Drawn	JTH	15/04/15
Designed		
Checked	JTH	16/04/15
Approved	JTH	16/04/15

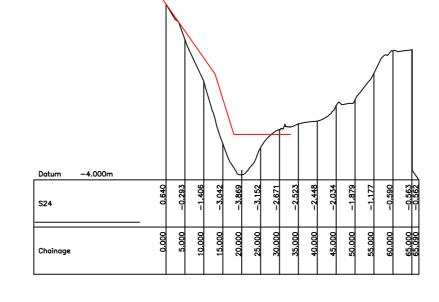
Job Number: 152010

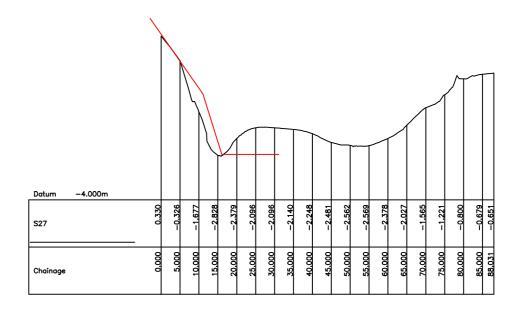
Scale Horz	1:1000 Vert 1:100 Origin	nal at A2
Drawing Number	152010-JTH-150402	Revision 0
	01 1 4 5 44	

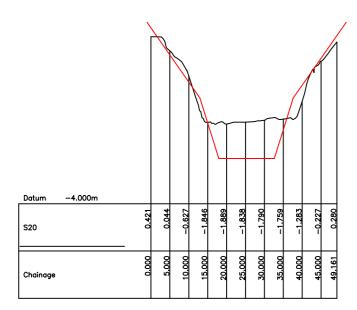
Sheet 4 of 11
© COPYRIGHT JTH SURVEYS

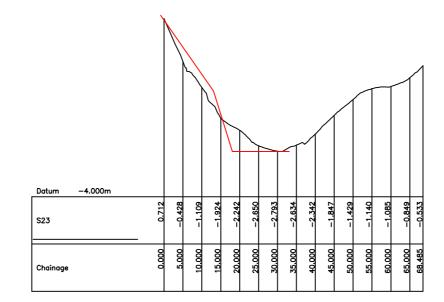
This drawing and design remains the property of JTH Surveys Pty Ltd and yn not be copied in any way without prior written approval from this company

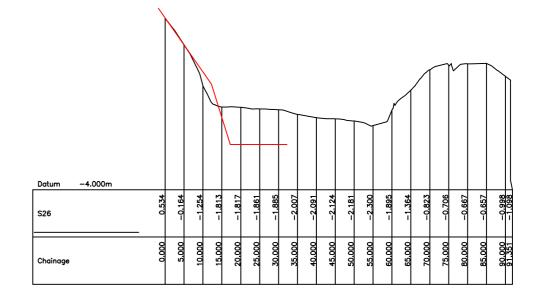


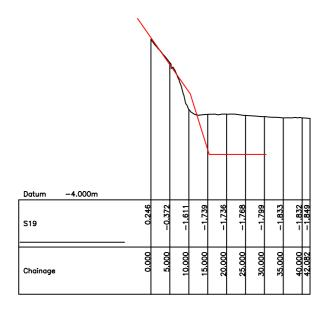


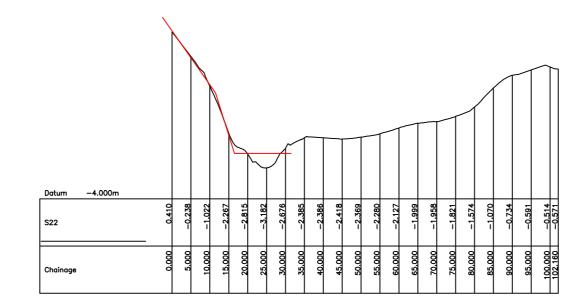


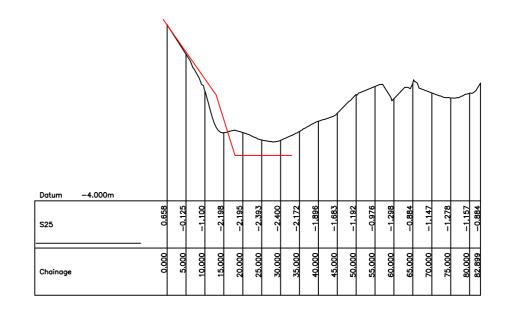












—— Survey Data April 2015 — Design Profile Overlay

Revisions

No. By Date Description

O JTH 15/04/15 ORIGINAL_ISSUE Chk App JTH JTH

JTHSurveys Pty Ltd CADASTRAL, ENGINEERING, MINING & HYDROGRAPHIC SURVEYORS

29 McCool Street Moranbah, QLD 4744 Ph: 07 4941 8376 Fax: 07 4941 8607 Mob: 0428 726 037

Email: admin@jthsurveys.com.au web site: www.jthsurveys.com.au

Hydrographic Survey
of Hideaway Canal System
Mooloolaba

City/Locality/Site:	Mooloolaba
Local Authority:	Sunshine Coast Council

Vert. Datum	AHD
Origin	0PM 105248 RL
Contour Interval	0.5
Horz. Azimuth	GDA94

Data File: 152010

Origin	OPM 105248	RL 4.532
Contour Interval	0.5	
Horz. Azimuth	GDA94	
Coord. Datum Origin	MGA94 OPM 105248	

Drawn JTH 15/04/15 Designed Thecked 16/04/15 Approved JTH 16/04/15	Surveyed	JTH	02/04/15	
Checked JTH 16/04/15	Drawn	JTH	15/04/15	
	Designed			
Approved JTH 16/04/15	Checked	JTH	16/04/15	
	Approved	JTH	16/04/15	

Job Number: 152010

Scale Horz	1:1000 Vert 1:100	Origin	al at A2
Drawina			Revision

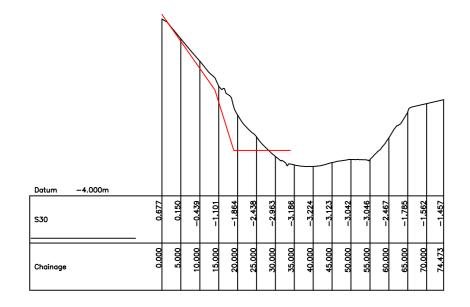
Drawing 152010-JTH-150402 Number

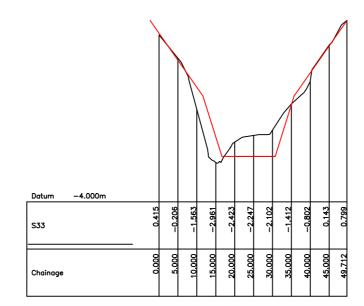
Sheet 5 of 11

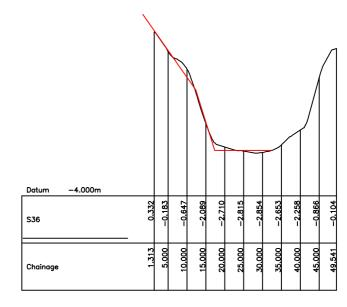
© COPYRIGHT JTH SURVEYS

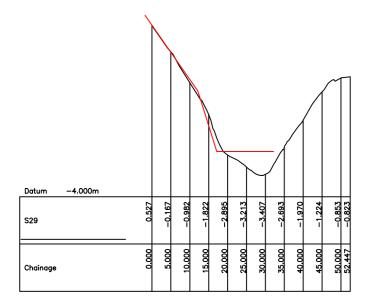
This drawing and design remains the property of JTH Surveys Pty Ltd and may not be copied in any way without prior written approval from this company

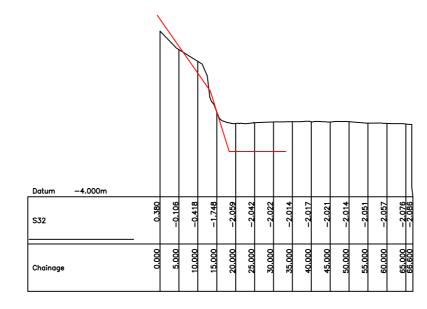
0

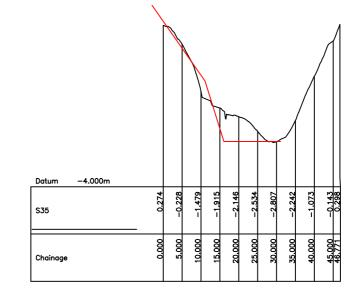


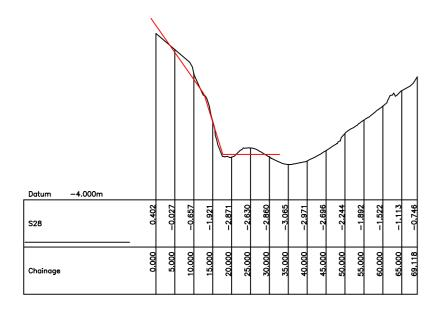


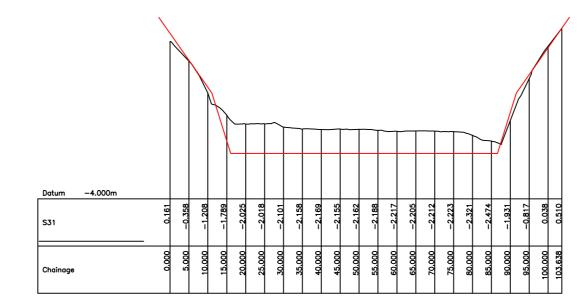


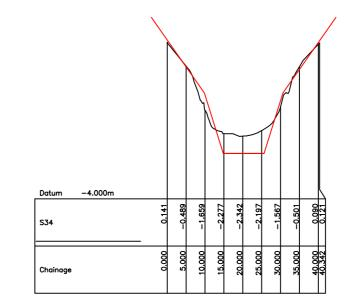












—— Survey Data April 2015 —— Design Profile Overlay

Revisions	
ription	

No.	Ву	Date	Description	Chk	App
0	JTH	15/04/15	ORIGINAL_ISSUE	JTH	JT⊦
1					
2					
3					



CADASTRAL, ENGINEERING, MINING & HYDROGRAPHIC SURVEYORS

29 McCool Street Moranbah, QLD 4744 Ph: 07 4941 8376 Fax: 07 4941 8607 Mob: 0428 726 037

Email: admin@jthsurveys.com.au web site: www.jthsurveys.com.au

Hydrographic Survey
of Hideaway Canal System
Mooloolaba

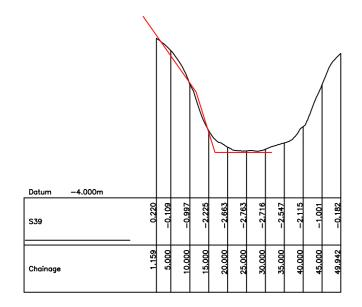
City/Locality/Site:	Mooloolaba	
Local Authority:	Sunshine Coast	Council

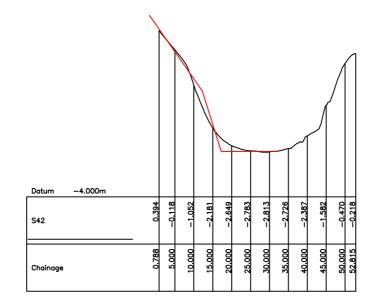
	Vert. Datum	AHD	
$\mathbf{e}\mathbf{y}$	Origin	OPM 105248	RL 4.53
stem	Contour Interval	0.5	
	Horz. Azimuth	GDA94	
	Coord. Datum	MGA94	

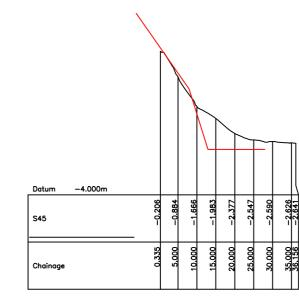
	Vert. Datum	AHD		Surveyed	JTH	02/04/15	
	Origin Contour Interval	OPM 105248 0.5	RL 4.532	Drawn	JTH	15/04/15	
				Designed			
	Horz. Azimuth	GDA94		Checked	JTH	16/04/15	
-	Coord. Datum Origin	MGA94 OPM 105248		Approved	JTH	16/04/15	
	Data File: 152010		Job Number	: 1520	10		

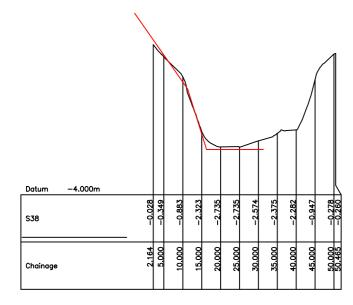
Scale Horz	1:1000 Vert 1:100 O	riginal at A2	
Drawing Number	152010-JTH-15040	Revision O	on

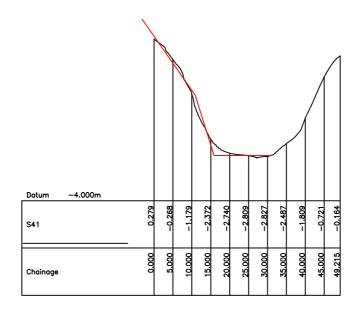
Sheet 6 of 11 © COPYRIGHT JTH SURVEYS

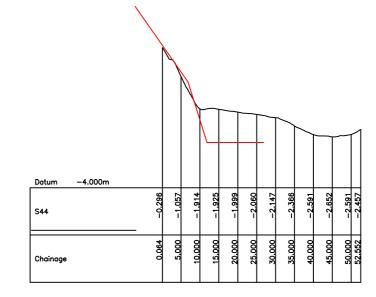


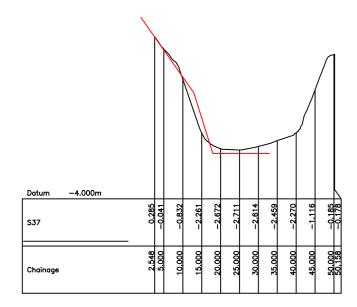


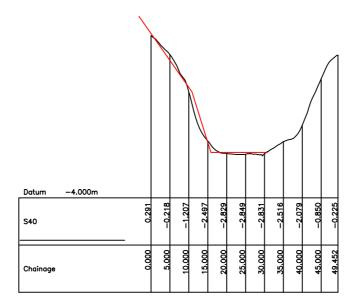


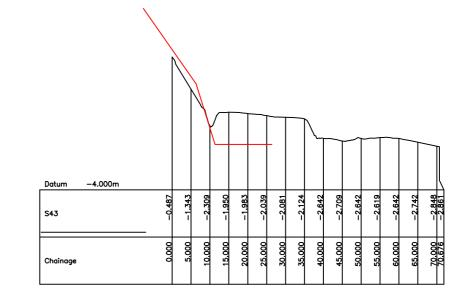












— Design Profile Overlay

	Revisions					
No.	Ву	Date	Description	Chk	Арр	
0	JTH	15/04/15	ORIGINAL_ISSUE	JTH	JTH	
1						
2						
3						

JTH
Surveys Pty Ltd

CADASTRAL, ENGINEERING, MINING
& HYDROGRAPHIC SURVEYORS

29 McCool Street Moranbah, QLD 4744 Ph: 07 4941 8376 Fax: 07 4941 8607 Mob: 0428 726 037

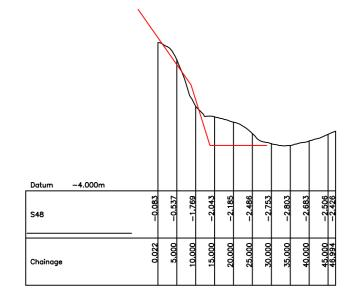
Email: admin@jthsurveys.com.au web site: www.jthsurveys.com.au

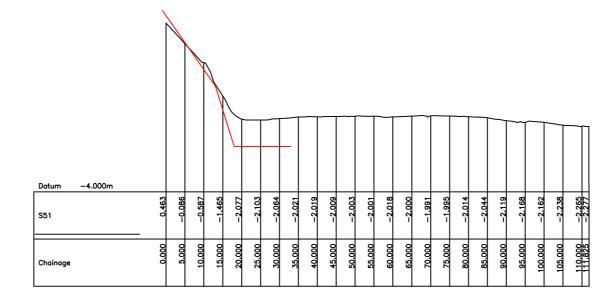
Hydrographic Survey
of Hideaway Canal System
Mooloolaba

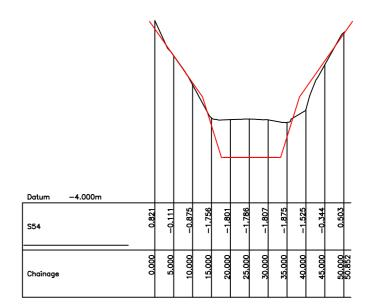
	Mooloolaba	
City/Locality/Site:	Mooloolaba	
Local Authority:	Sunshine Coast Council	D

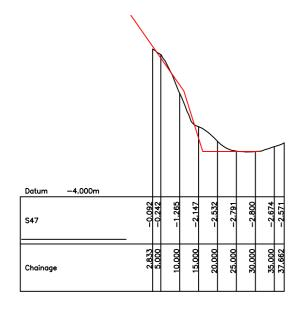
Vert. Datum			Surveyed	JTH	02/04/15
Origin	OPM 105248	RL 4.532	Drawn	JTH	15/04/15
Contour Interval	0.5		 Designed		
Horz. Azimuth	GDA94		Checked	JTH	16/04/15
Coord. Datum Origin	MGA94 OPM 105248		Approved	JTH	16/04/15
Data File: 15201	0		Job Number	: 1520	10

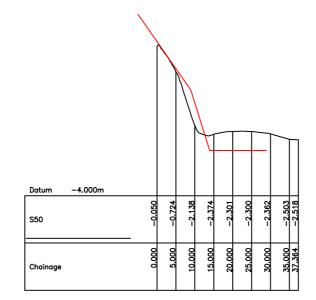
Scale Horz	1:1000 Vert 1:100	Origina	al at A2
Drawing Number	152010-JTH-15040		Revision O
	Sheet 7 of 11 © COPYRIGHT JTH SURVEYS This drawing and design remains the property of JTH Survey may not be copied in any way without prior written approval fror	s Pty Ltd and	

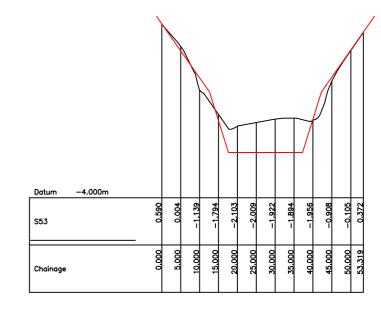


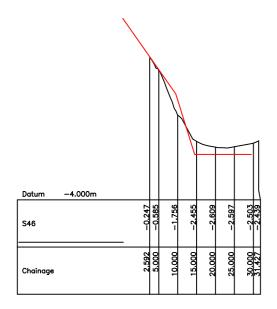


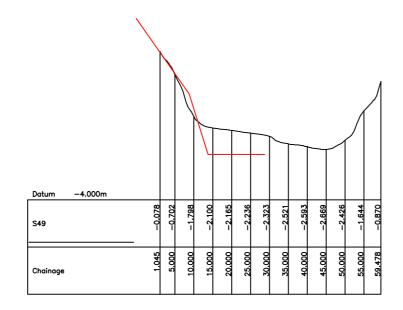


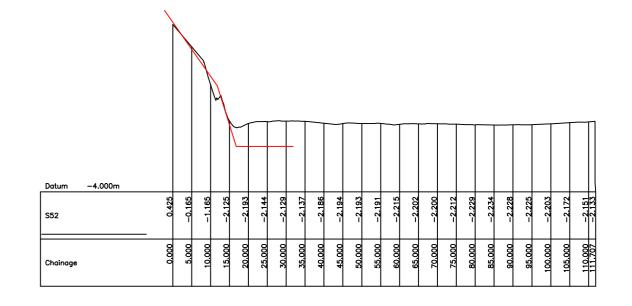












— Design Profile Overlay

	Revisions						
No.	Ву	Date	Description	Chk	Арр		
0	JTH	15/04/15	ORIGINAL_ISSUE	JTH	JTH		
1	JTH	10/05/15	UPDATED_SECTIONS_51-54	JTH	JTH		
2							
3							



CADASTRAL, ENGINEERING, MINING & HYDROGRAPHIC SURVEYORS

29 McCool Street Moranbah, QLD 4744 Ph: 07 4941 8376 Fax: 07 4941 8607 Mob: 0428 726 037

Email: admin@jthsurveys.com.au web site: www.jthsurveys.com.au

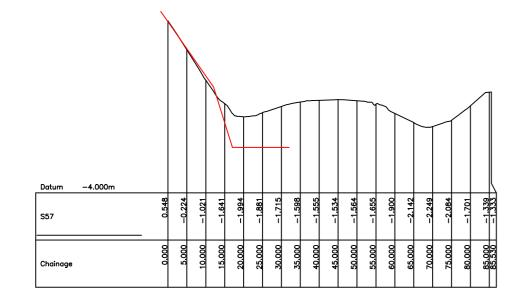
Hydrographic Survey
of Hideaway Canal System
Mooloolaba

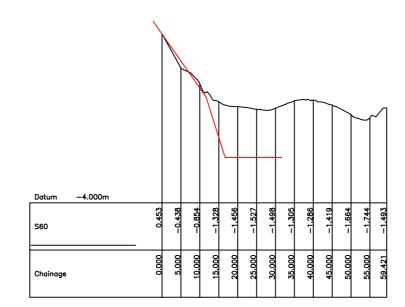
-	Mooloolaba
City/Locality/Site:	Mooloolaba
Local Authority:	Sunshine Coast Council

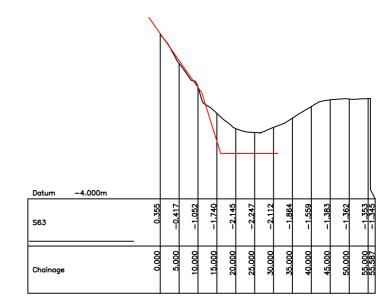
Vert. Datum			Surveyed	JTH	0
		RL 4.532	Drawn	JTH	1
Contour Interval	0.5				
Horz. Azimuth	GDA94	Drawn JTH 1 Designed Checked JTH 1 Approved JTH 1			
110121 71211114111			Checked	JTH	1
Origin OPM 105248 Contour Interval 0.5 Horz. Azimuth GDA94 Coord. Datum MGA94 Origin OPM 105248 Data File: 152010		Approved	JTH	1	
			Job Number	: 1520	10

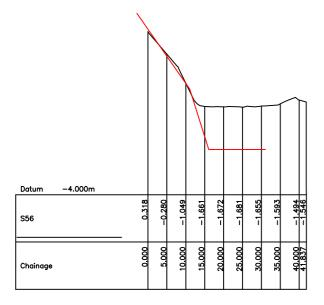
Surveyed	JTH	02/04/15	
Drawn	JTH	15/04/15	
Designed			
Checked	JTH	16/04/15	'I
Approved	JTH	16/04/15	
			I

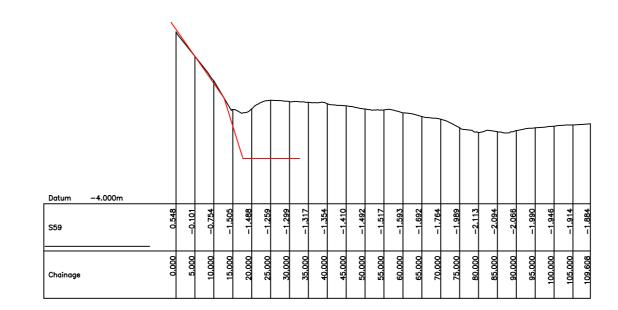
Scale Horz	1:1000 Vert 1:100 Origin	al at A2
Drawing Number	152010-JTH-150402	Revision 1
	Sheet 8 of 11 © copyright Jth surveys	

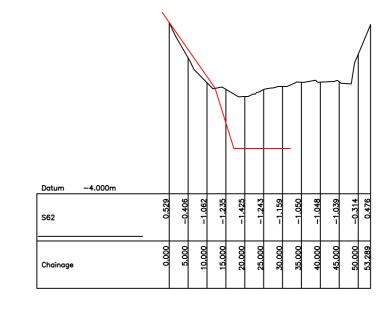


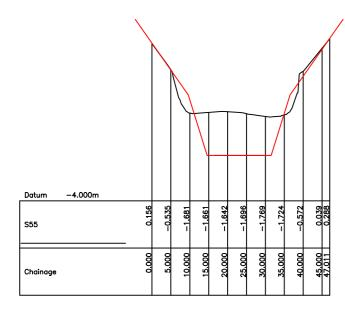


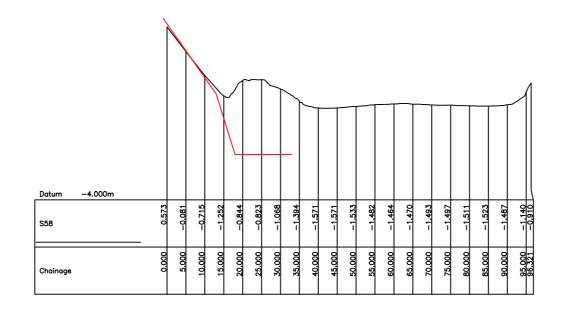


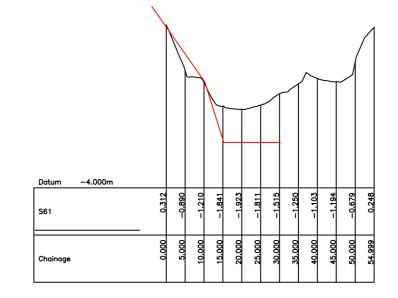












— Design Profile Overlay

	Revisions						
No.	Ву	Date	Description	Chk	Арр		
0	JTH	15/04/15	ORIGINAL_ISSUE	JTH	JTH		
1	JTH	10/05/15	UPDATED_SECTIONS_55-57	JTH	JTH		
2							
3		·					



CADASTRAL, ENGINEERING, MINING & HYDROGRAPHIC SURVEYORS

29 McCool Street Moranbah, QLD 4744 Ph: 07 4941 8376 Fax: 07 4941 8607 Mob: 0428 726 037

Email: admin@jthsurveys.com.au web site: www.jthsurveys.com.au

Hydrographic Survey
of Hideaway Canal System
Mooloolaba

·	
City/Locality/Site:	Mooloolaba
Local Authority:	Sunshine Coast Council

Vert. Datum Origin	AHD OPM 105248	RL 4.532
Contour Interval	0.5	
Horz. Azimuth	GDA94	
Coord. Datum Origin	MGA94 OPM 105248	
Data File: 15201	10	

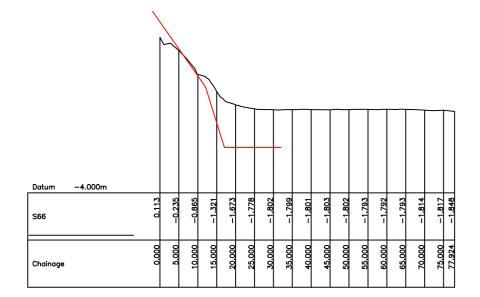
Surveyed	JTH	02/04/15
Drawn	JTH	15/04/15
Designed		
Checked	JTH	16/04/15
Approved	JTH	16/04/15
I		

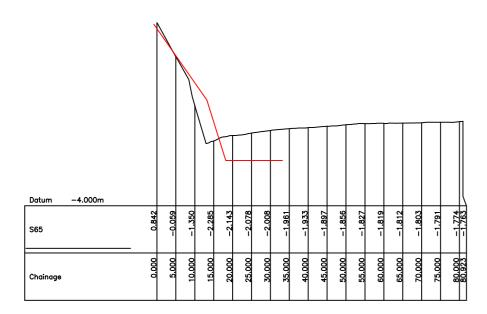
Job Number: 152010

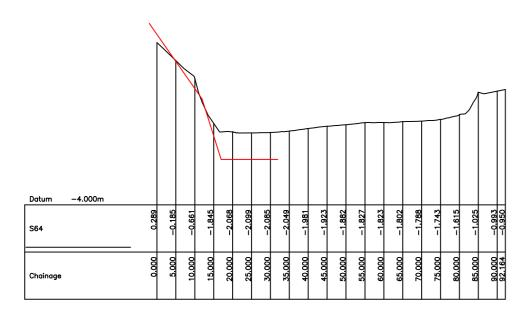
	Scale Horz	1:1000 Vert 1:100	Origina	al at A2
_	Drawing Number	152010-JTH-150	0402	Revision 1
1		Sheet 9 of 1	1	

Sincet 9 of 11
© COPYRIGHT JTH SURVEYS

This drawing and design remains the property of JTH Surveys Pty Ltd and may not be copied in any way without prior written approval from this company







— Design Profile Overlay

Revisions					
No.	Ву	Date	Description	Chk	Арр
0	JTH	15/04/15	ORIGINAL_ISSUE	JTH	JTH
1					
2					
3					



CADASTRAL, ENGINEERING, MINING & HYDROGRAPHIC SURVEYORS

29 McCool Street Moranbah, QLD 4744 Ph: 07 4941 8376 Fax: 07 4941 8607 Mob: 0428 726 037

Email: admin@jthsurveys.com.au web site: www.jthsurveys.com.au

Hydrographic Survey
of Hideaway Canal System
Mooloolaba

of Hideaway Canal System Mooloolaba			
City/Locality/Site: Mooloolaba			
Local Authority: Sunshine Coast Council	Dat		

Vert. Datum	AHD	DI 4.570	Surveyed	JTH	02/04/15
Origin Contour Interval	OPM 105248 0.5	RL 4.532	Drawn	JTH	15/04/15
			Designed		
Horz. Azimuth	GDA94		Checked	JTH	16/04/15
 Coord. Datum Origin	MGA94 OPM 105248		Approved	JTH	16/04/15
Data File: 152010			Job Number	: 1520	10

Scale Horz	1:1000 Vert 1:100 Or	igina	al at A2	
Drawing Number	152010-JTH-150402		Revision <mark>O</mark>	
Sheet 10 of 11 © COPYRIGHT JTH SURVEYS				

