



Map 76 - A



Map 76 - B



Completed

2.4 - 2.9m, Low Priority

Less than 2.4m, High Priority

Less than 2.4m, Medium Priority

Less than 2.4m, Low Priority

Temporary Link

Missing Links Priority

Long Term Planning Option

Property Boundaries

Geotagged Photos



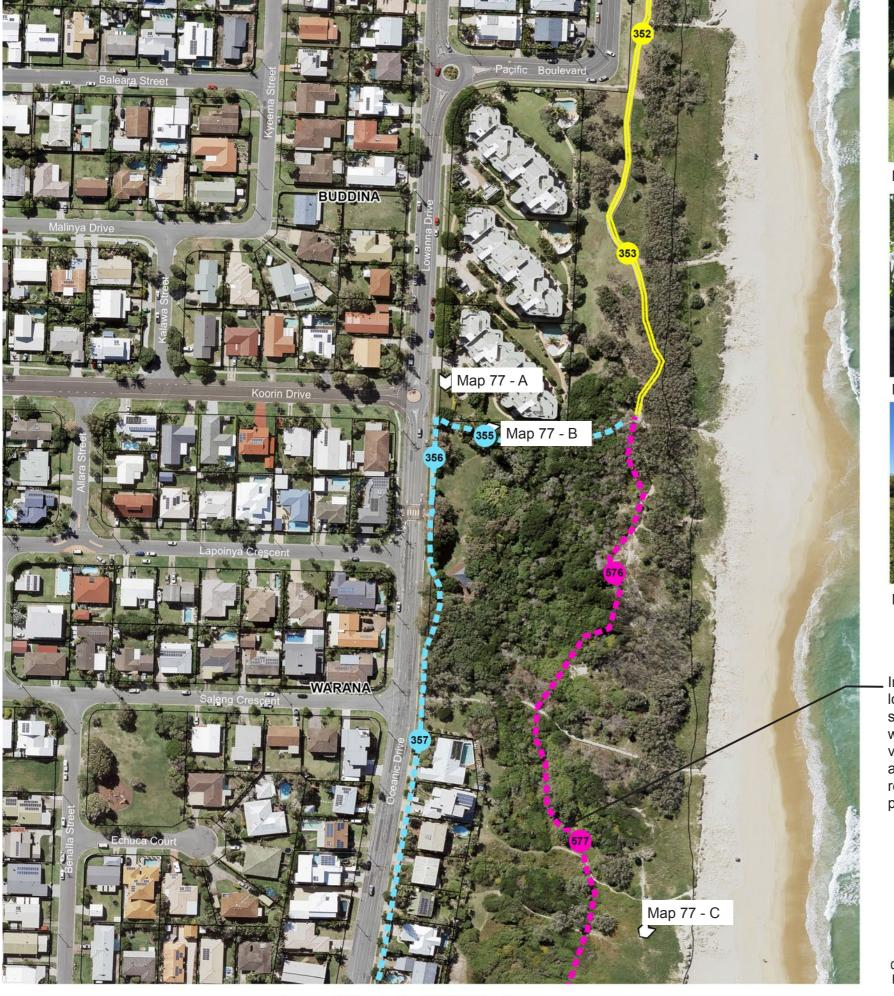






Conflict points







Map 77 - A



Map 77 - B



Map 77 - C

Indicative pathway alignment - final location will be subject to detailed site investigation. Pathway corridor will aim to avoid impacts on native vegetation by aligning with cleared and weed infested areas. Bush regeneration will be undertaken as part of the work.

100 m



Key Plan Coastal Pathway Category

Completed

2.4 - 2.9m, Low Priority

Less than 2.4m, High Priority

Less than 2.4m, Medium Priority

Less than 2.4m, Low Priority Temporary Link

Missing Links Priority

Long Term Planning Option

Property Boundaries













Map 78 - A



Map 78 - B

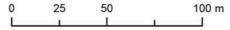


Map 78 - C

Indicative pathway alignment - final location will be subject to detailed site investigation. Pathway corridor will aim to avoid impacts on native vegetation by aligning with cleared and weed infested areas. Bush regeneration will be undertaken as part of the work.

THIS MAP SUBJECT TO CHANGE AS A RESULT OF COUNCIL RESOLUTION (OM17/241)

In relation to Map 78, 79 & 82, and in consultation with the Division 3 Councillor, create a second indicative option located closer toward the ocean which seeks to better align with the local community's wishes and the vision of being a world-class scenic coastal pathway.





Key Plan Coastal Pathway Category

Completed

2.4 - 2.9m, Low Priority

Less than 2.4m, High Priority

Less than 2.4m, Medium Priority

Less than 2.4m, Low Priority

Temporary Link

Missing Links Priority

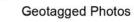
--- High

Low

Long Term Planning Option

Property Boundaries



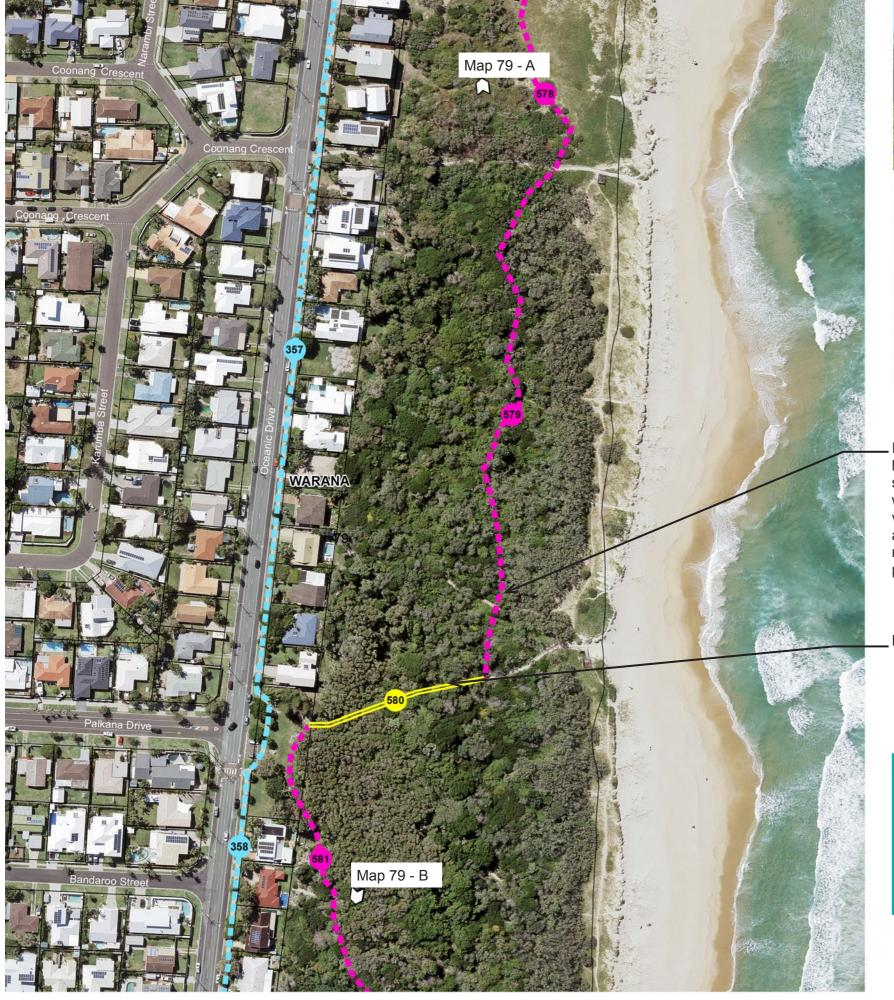














Map 79 - A



Map 79 - B

Indicative pathway alignment - final location will be subject to detailed site investigation. Pathway corridor will aim to avoid impacts on native vegetation by aligning with cleared and weed infested areas. Bush regeneration will be undertaken as part of the work.

Existing beach access path

THIS MAP SUBJECT TO CHANGE AS A RESULT OF COUNCIL RESOLUTION (OM17/241)

In relation to Map 78, 79 & 82, and in consultation with the Division 3 Councillor, create a second indicative option located closer toward the ocean which seeks to better align with the local community's wishes and the vision of being a world-class scenic coastal pathway.

100 m



Key Plan Coastal Pathway Category

Completed

2.4 - 2.9m, Low Priority

Less than 2.4m, High Priority

Less than 2.4m, Medium Priority

Less than 2.4m, Low Priority

Temporary Link

Missing Links Priority

High

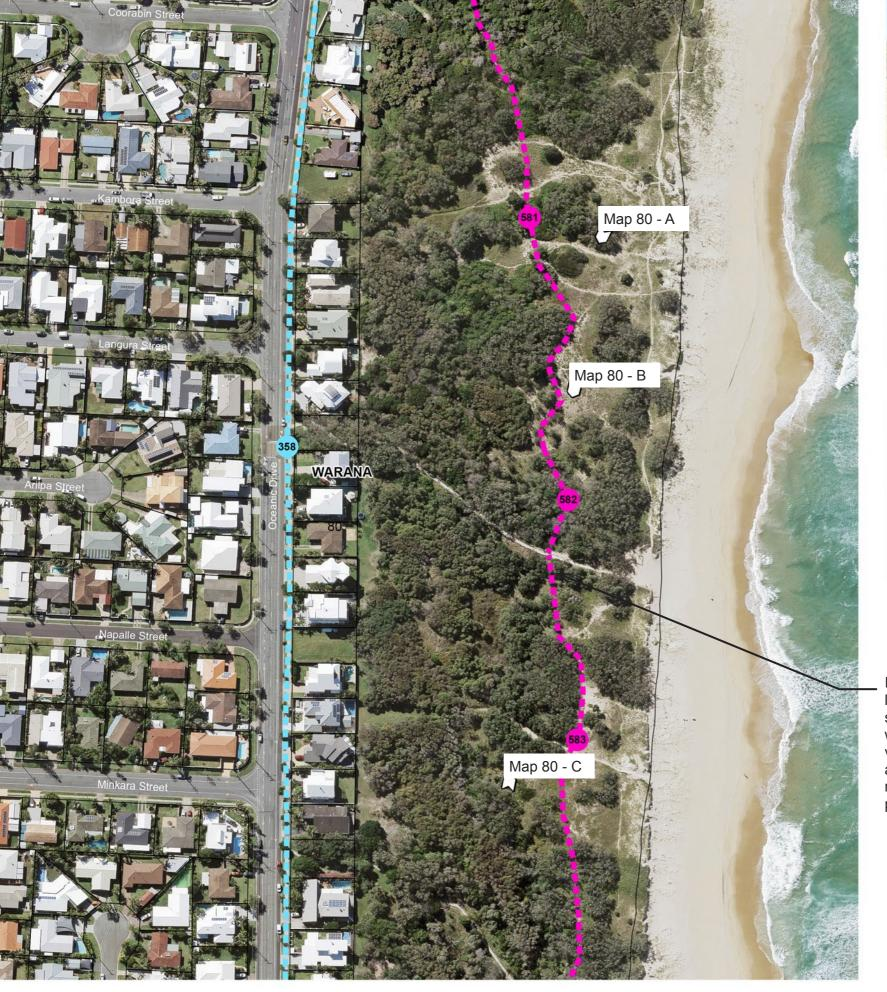
Long Term Planning Option

Property Boundaries Geotagged Photos











Map 80-A




Map 80 - B



Map 80 - C

Indicative pathway alignment - final location will be subject to detailed site investigation. Pathway corridor will aim to avoid impacts on native vegetation by aligning with cleared and weed infested areas. Bush regeneration will be undertaken as part of the work.





Key Plan Coastal Pathway Category

Completed

2.4 - 2.9m, Low Priority

Less than 2.4m, High Priority

Less than 2.4m, Medium Priority

Less than 2.4m, Low Priority

Temporary Link

Missing Links Priority

High

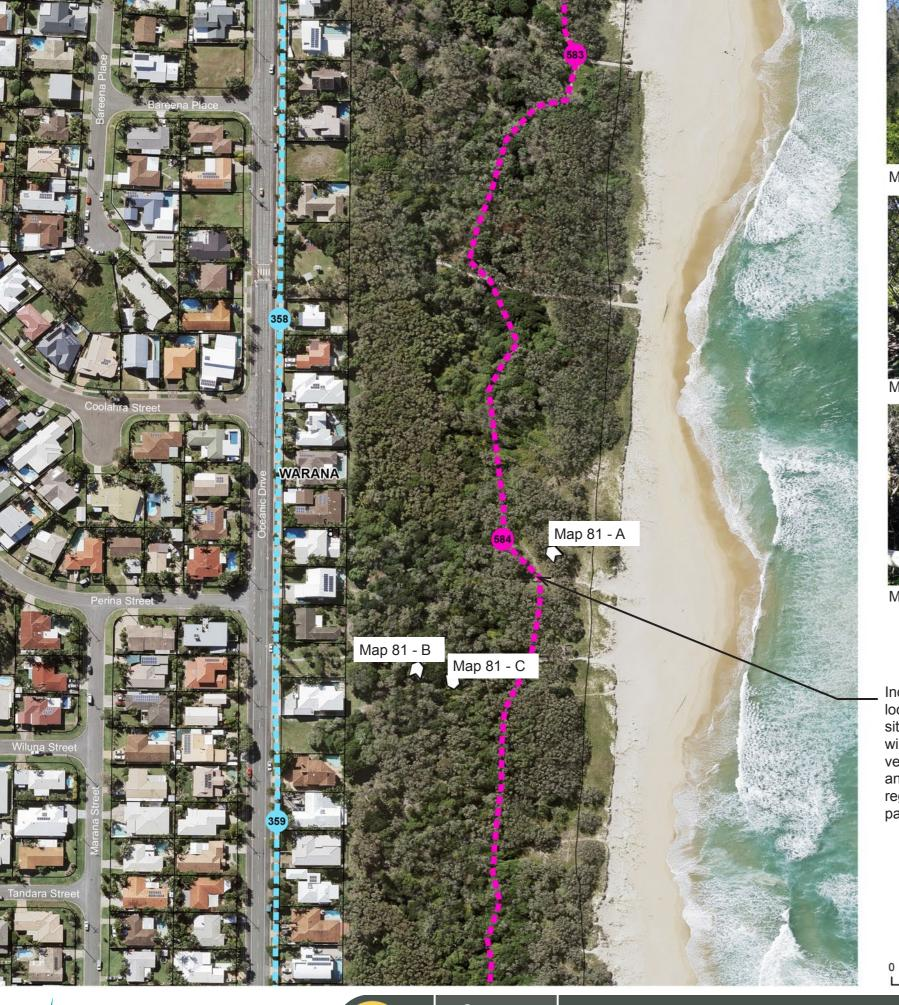
Long Term Planning Option

Property Boundaries











Map 81 - A




Map 81 - B



Map 81 - C

Indicative pathway alignment - final location will be subject to detailed site investigation. Pathway corridor will aim to avoid impacts on native vegetation by aligning with cleared and weed infested areas. Bush regeneration will be undertaken as part of the work.





Key Plan Coastal Pathway Category

Completed

2.4 - 2.9m, Low Priority

Less than 2.4m, High Priority

Less than 2.4m, Medium Priority

Less than 2.4m, Low Priority

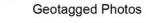
Temporary Link Missing Links Priority

High

Long Term Planning Option

Property Boundaries





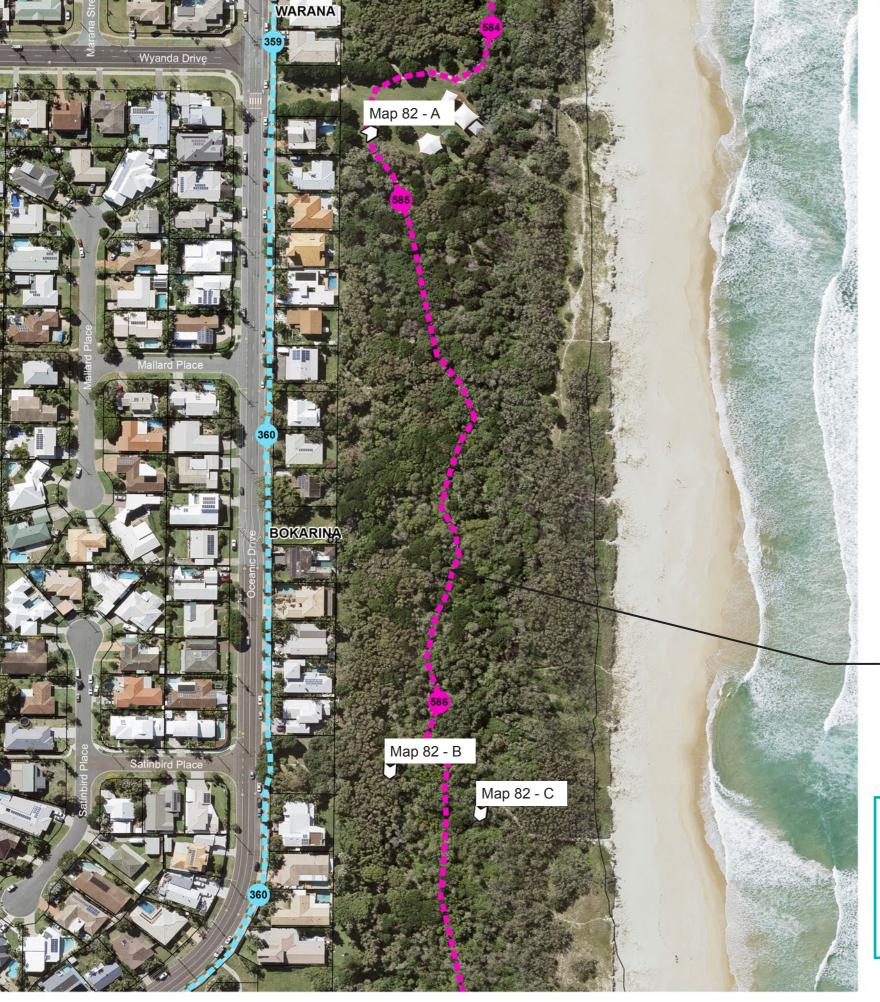














Map 82 - A



Map 82 -



Map 82 - C

Indicative pathway alignment - final location will be subject to detailed site investigation. Pathway corridor will aim to avoid impacts on native vegetation by aligning with cleared and weed infested areas. Bush regeneration will be undertaken as part of the work.

THIS MAP SUBJECT TO CHANGE AS A RESULT OF COUNCIL RESOLUTION (OM17/241)

In relation to Map 78, 79 & 82, and in consultation with the Division 3 Councillor, create a second indicative option located closer toward the ocean which seeks to better align with the local community's wishes and the vision of being a world-class scenic coastal pathway.

0	25	50		100 m
\Box	1	1	- ï	



Key Plan Coastal Pathway Category

Completed

2.4 - 2.9m, Low Priority

Less than 2.4m, High Priority

Less than 2.4m, Medium Priority

Less than 2.4m, Low Priority

Temporary Link

Missing Links Priority

-- High

Low

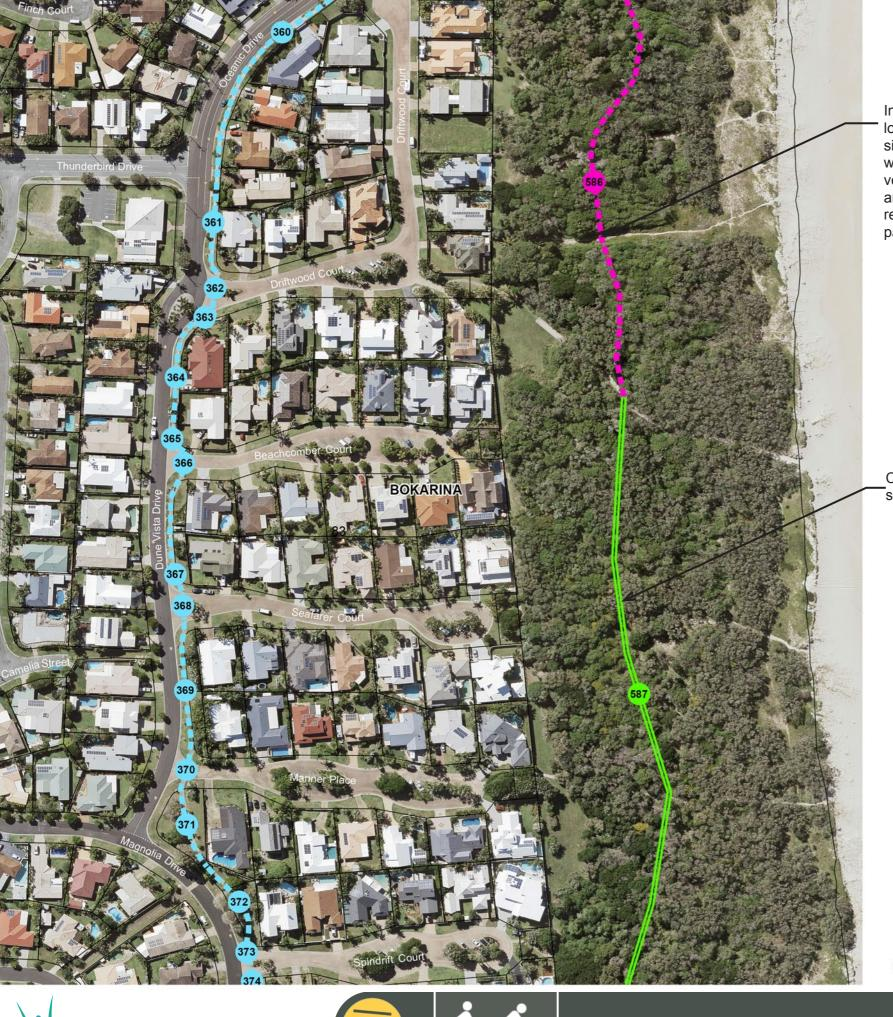
Long Term Planning Option

Property Boundaries









Indicative pathway alignment - final location will be subject to detailed site investigation. Pathway corridor will aim to avoid impacts on native vegetation by aligning with cleared and weed infested areas. Bush regeneration will be undertaken as part of the work.

Coastal pathway - recently completed section.



Key Plan Coastal Pathway Category

Completed

2.4 - 2.9m, Low Priority

Less than 2.4m, High Priority

Less than 2.4m, Medium Priorit

Less than 2.4m, Low Priority

Temporary Link

Missing Links Priority

Long Term Planning Option

Property Boundaries

Geotagged Photos











Indicative pathway alignment subject to approved master plan



Key Plan Coastal Pathway Category

Completed

2.4 - 2.9m, Low Priority

Less than 2.4m, High Priority

Less than 2.4m, Medium Priority

Less than 2.4m, Low Priority Temporary Link

Missing Links Priority

Long Term Planning Option

Property Boundaries



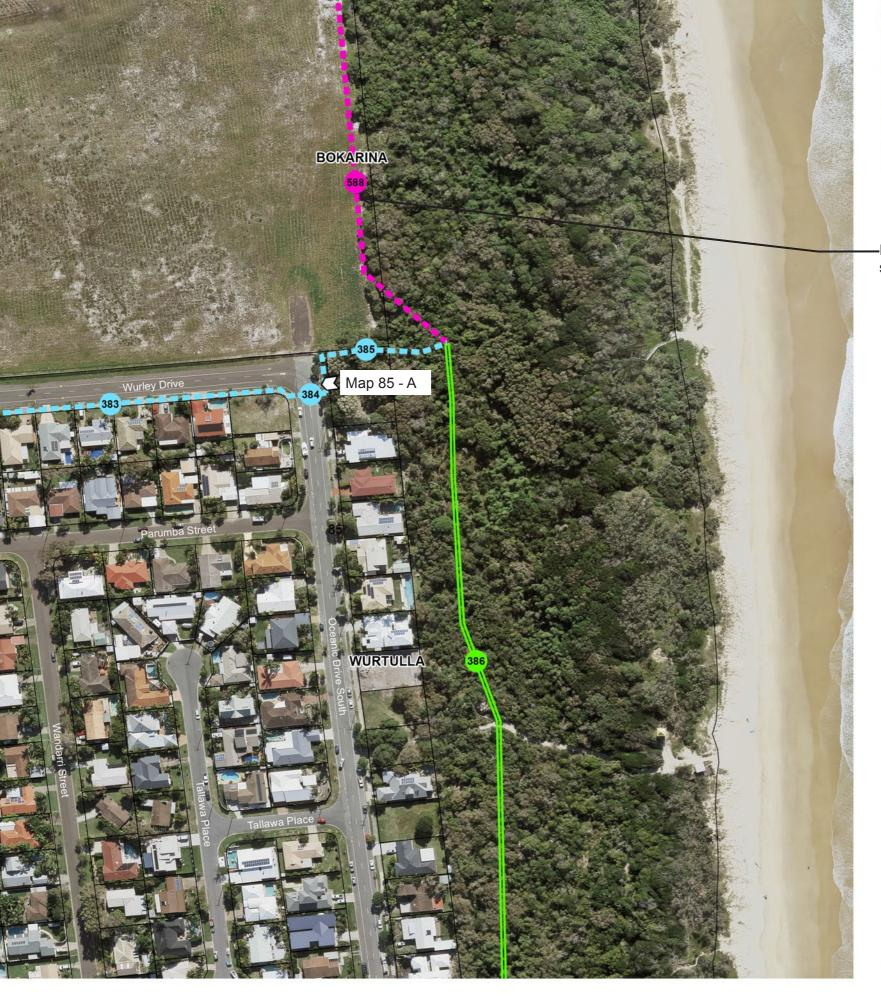














Map 85 - A

-Indicative pathway alignment subject to approved master plan



Key Plan Coastal Pathway Category

Completed

2.4 - 2.9m, Low Priority

Less than 2.4m, High Priority

Less than 2.4m, Medium Priority

Less than 2.4m, Low Priority

Temporary Link **Missing Links Priority**

High

Long Term Planning Option

Property Boundaries

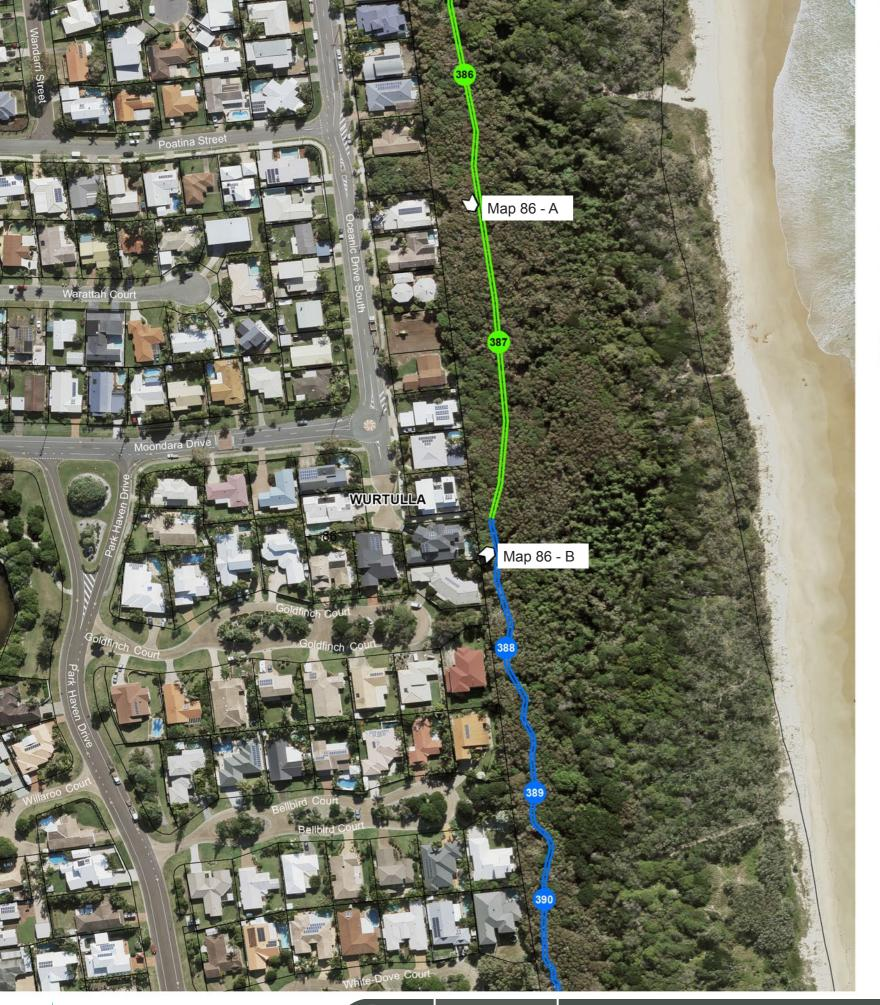


















Completed

2.4 - 2.9m, Low Priority

Less than 2.4m, High Priority

Less than 2.4m, Medium Priority

Less than 2.4m, Low Priority Temporary Link

Missing Links Priority

Long Term Planning Option

Property Boundaries Geotagged Photos







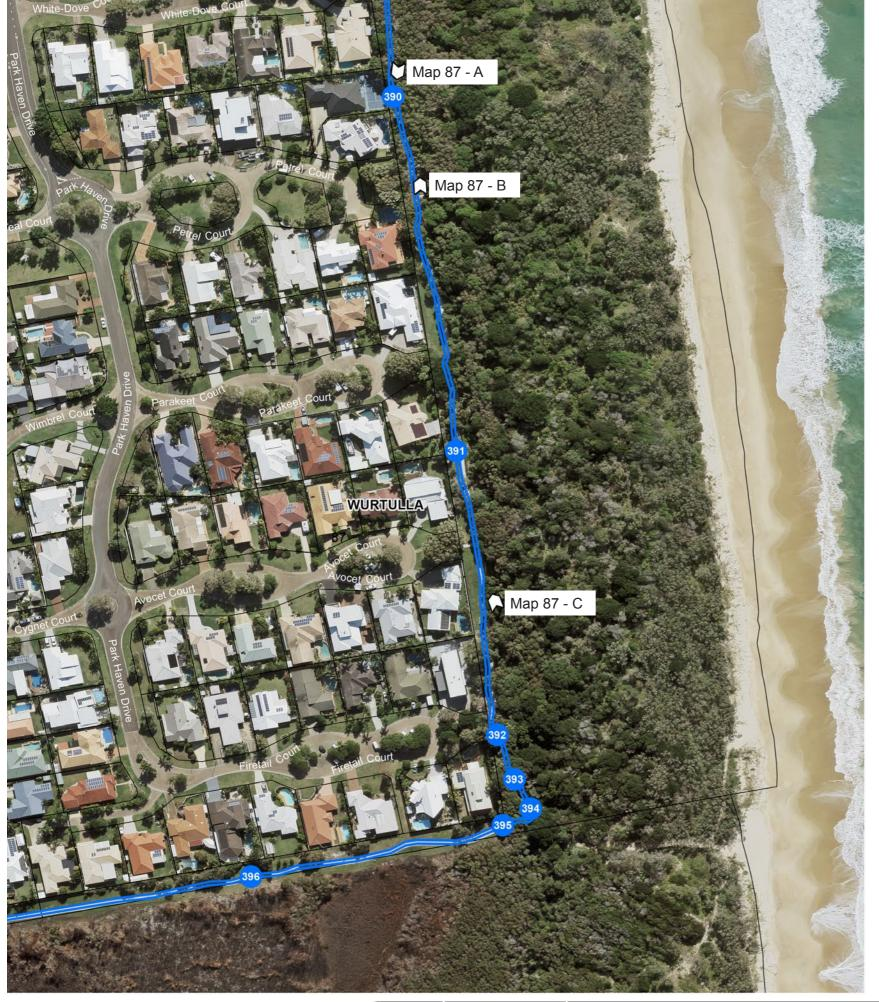
100 m





Sunshine Coast...
COUNCIL







Map 87 - A



Map 87 - B



Map 87 - C



Completed

2.4 - 2.9m, Low Priority

Less than 2.4m, High Priority

Less than 2.4m, Medium Priority

Less than 2.4m, Low Priority Temporary Link

Missing Links Priority

High

Long Term Planning Option

Property Boundaries

Geotagged Photos

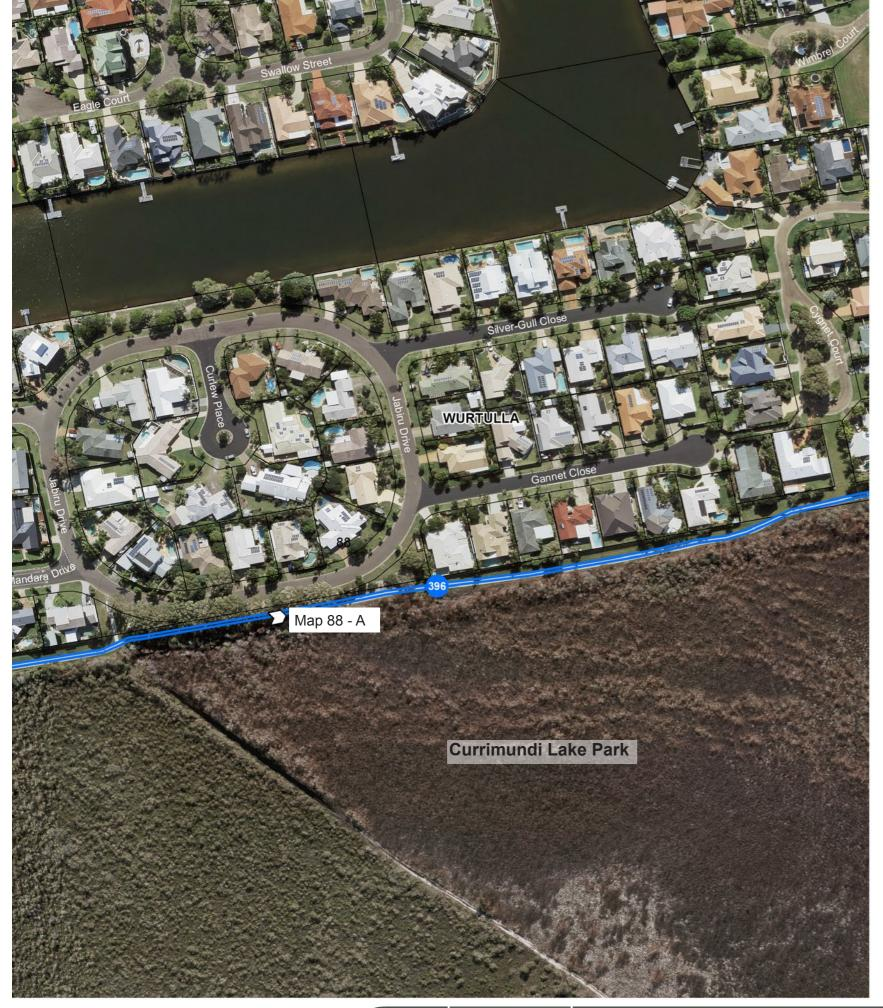














Map 88 - A



Completed

2.4 - 2.9m, Low Priority

Less than 2.4m, High Priority

Less than 2.4m, Medium Priority

Less than 2.4m, Low Priority Temporary Link

Missing Links Priority

Long Term Planning Option **Property Boundaries**

Geotagged Photos

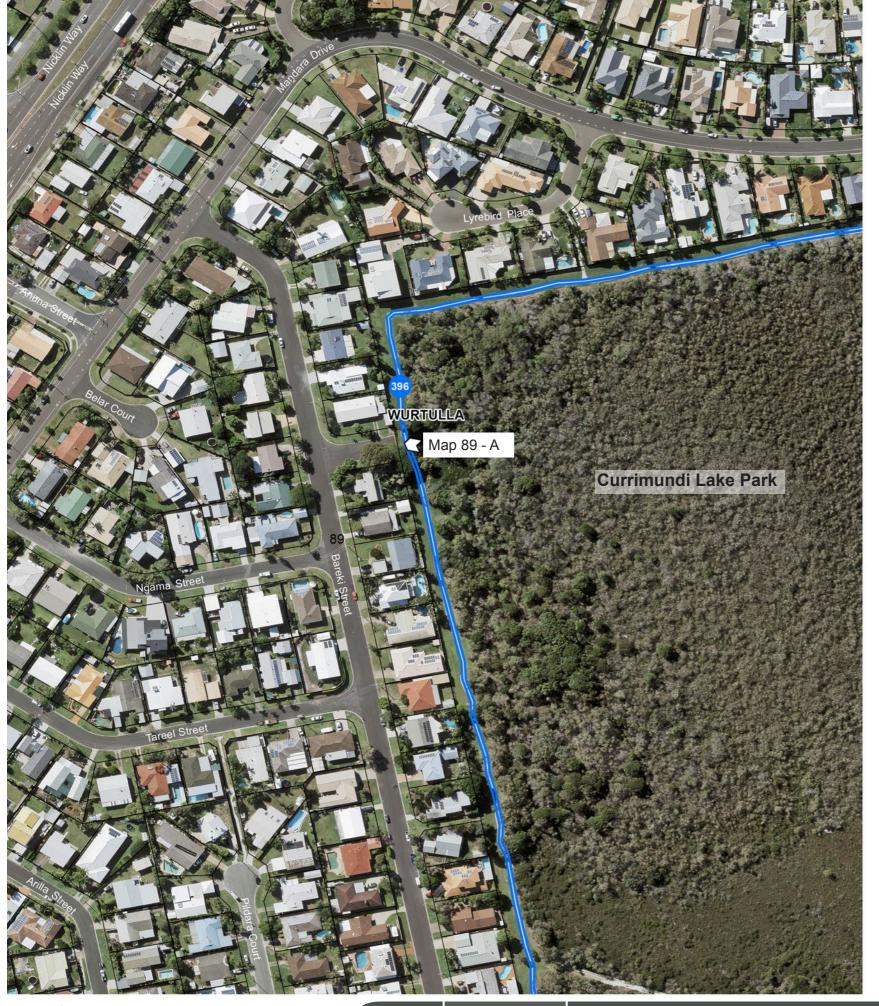










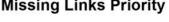




Map 89 - A







High

Long Term Planning Option

Property Boundaries Geotagged Photos







