





OM Attachment Page 127 of 408

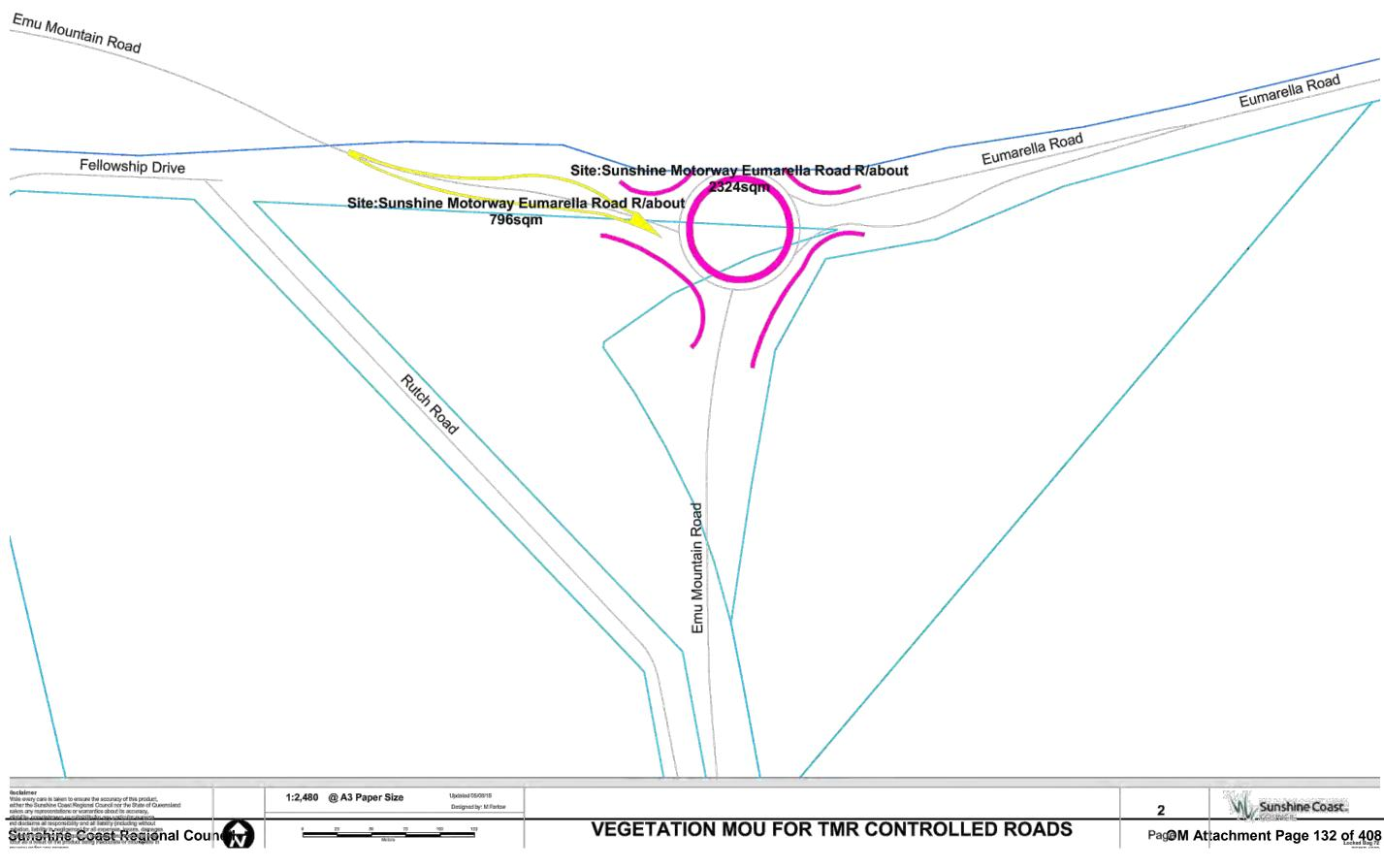
Name	UBDRef	Area m2	Mapbook Page
Beerburrum Turnoff	136 D3	1,034.47	46
Beerwah Turnoff	106 E20	4,759.25	42,43,44
Bruce Highway Bli Bli Road R/abouts	56 M13	8,643.23	14
Bruce Highway Eumundi Noosa Road R/about	25 Q16	4,387.81	4
Bruce Highway Maroochydore Road Interchange	67 C18	12,108.70	20
Bruce Highway Yandina R/abouts	46 F.H8	8,491.19	9
Caloundra Road Corbold Way R/about	99C6	8,824.74	37
Caloundra Road Service Lane verge	99 H8	164.25	38
Caloundra Road Verge	99 K8	2,460.36	38,39
Caloundra Road Verge	99 E6	11,707.20	37
David Low Way Emu Mountain Road R/about	39 J1	2,430.76	7
Dixon Road Interchange Buderim	78 R15	10,045.84	33
Dixon Road Interchange Chancellor Park	78 R15	7,698.66	33
Eumundi Noosa Caplick Way R/about	26 B10	4,547.90	3
Eumundi Noosa Memorial Drive R/about	26 B15	2,274.18	4
Glasshouse Tumoff	116 D18	1,385.12	45
Horton Pde Medians, F/paths	68 H10	173.10	30
Kawana Way West R/about, T/islands	79 G16	2,339.07	34
Kawana Way West R/about, T/islands	79 G16	1,341.81	34
Landsborough Turnoff	96 L 17	1,753.16	40
Maroochydore Rd Main Roads Area	68 A3		21,24,25,26,27,28,2
Maroochydore Rd Main Roads Area	68 A3	12,740.19	21,22,23,23,26
Maroochydore Road Sunshine Motorway Interchange	68 P13	6,508.46	27
Maroochydore Road Sunshine Motorway Interchange	68 P13	6,527.49	27
Maroochydore Road Sunshine Motorway Interchange	68 P13	2,238.39	27
Memorial Drive Eumundi North R/about	25 L6	2,640.06	1
Mooloolaba Entry	79 R8	5,319.61	32
Mooloolaba Rd , Sunshine Motorway Ramp Verges	69 L 19	707.42	31
Mooloolah Turnoff	97 K6	4,844.67	35,36
Mooloolah Turnoff	97 K6	644.82	36
Nambour M/strips	56 H13	3,932.00	10,11,12,13
North Shore Connection Road Motorway to Airport	59 D10	3,044.51	16
Pacific Paradise Interchange	58 R15	4,034.92	17
Pacific Paradise Interchange	58 R15	2,936.92	17
Pacific Paradise Interchange	58 R15	1.375.62	17
Palmwoods Woombye Interchange	66 L15,16	5,541.53	19
Peachester Road Old Gympie Road Intersection	105 M19	1,480.41	41
Sunshine Motorway Bradman Ave Ramp Verges	68 Q6	2,941.29	18
Sunshine Motorway Buderim Avenue Ramp Verges	69 L20	713.34	31
Sunshine Motorway Coolum Interchange	39 A17	7,638.82	8
Sunshine Motorway Eumarella Road R/about	18 B16	796.76	2
Sunshine Motorway Eumarella Road R/about	18 B16	2,324.98	2
Sunshine Motorway Mountain Creek Verges	79 P9	2,312.13	32
Sunshine Motorway North Shore Connection Road Interchange	59 A11	36,146.23	15
Sunshine Motorway Peregian Springs Interchange North	28 P12	9,570.65	5

Memorial Drive 1 Drive Merno Site:Memorial Drive Eumundi North R/about 2640sqm Memorial Drive ChambersLane Memorial Drive Eumundi-Kenilworth Road Bruce Highway West Eumundi Road Isclaimer Wate every care is taken to ensure the accuracy of this product, when the Sushen Coast Regional Council nor the State of Coursesland nakes any representations or vorantice about its accuracy. White Courses and the council on the State of Courses and every second state of the State of Courses and the State of Courses and the State of Courses and participation, including of all courses of parses, damages State of Courses of the State of Course of Courses and the State of Course of Courses and the State of Course total as a total of the participation of the State of Courses of the State of the total as a total of the participation of the State of the State of the total as a total of the participation of the State of the State of the total as a total of the participation of the State of the State of the State of the total as a total of the participation of the State of 1:2,480 @ A3 Paper Size Updated 05/08/15 Designed by: M Farlow **VEGETATION MOU FOR TMR CONTROLLED ROADS**

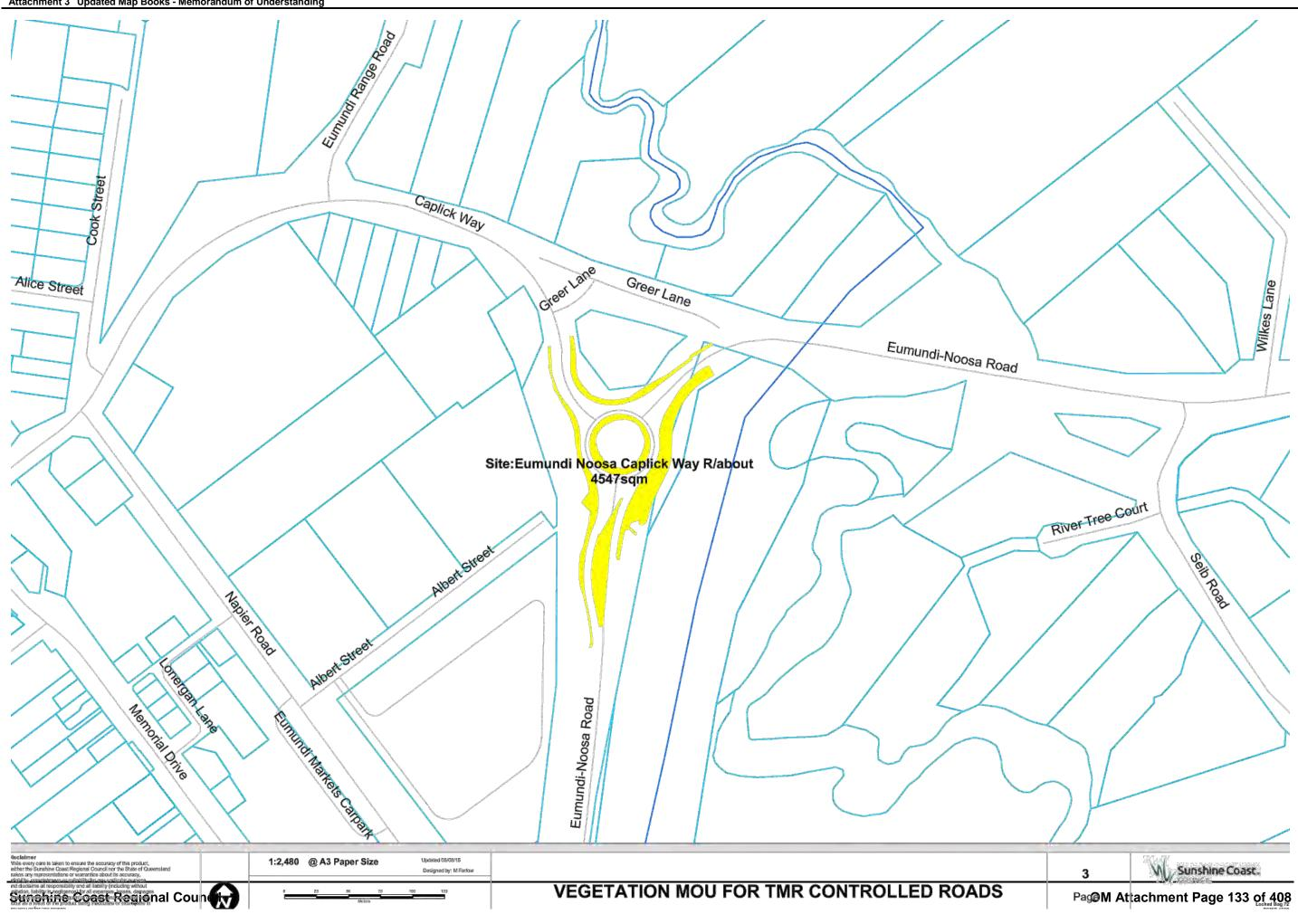
PageM Attachment Page 131 of 408

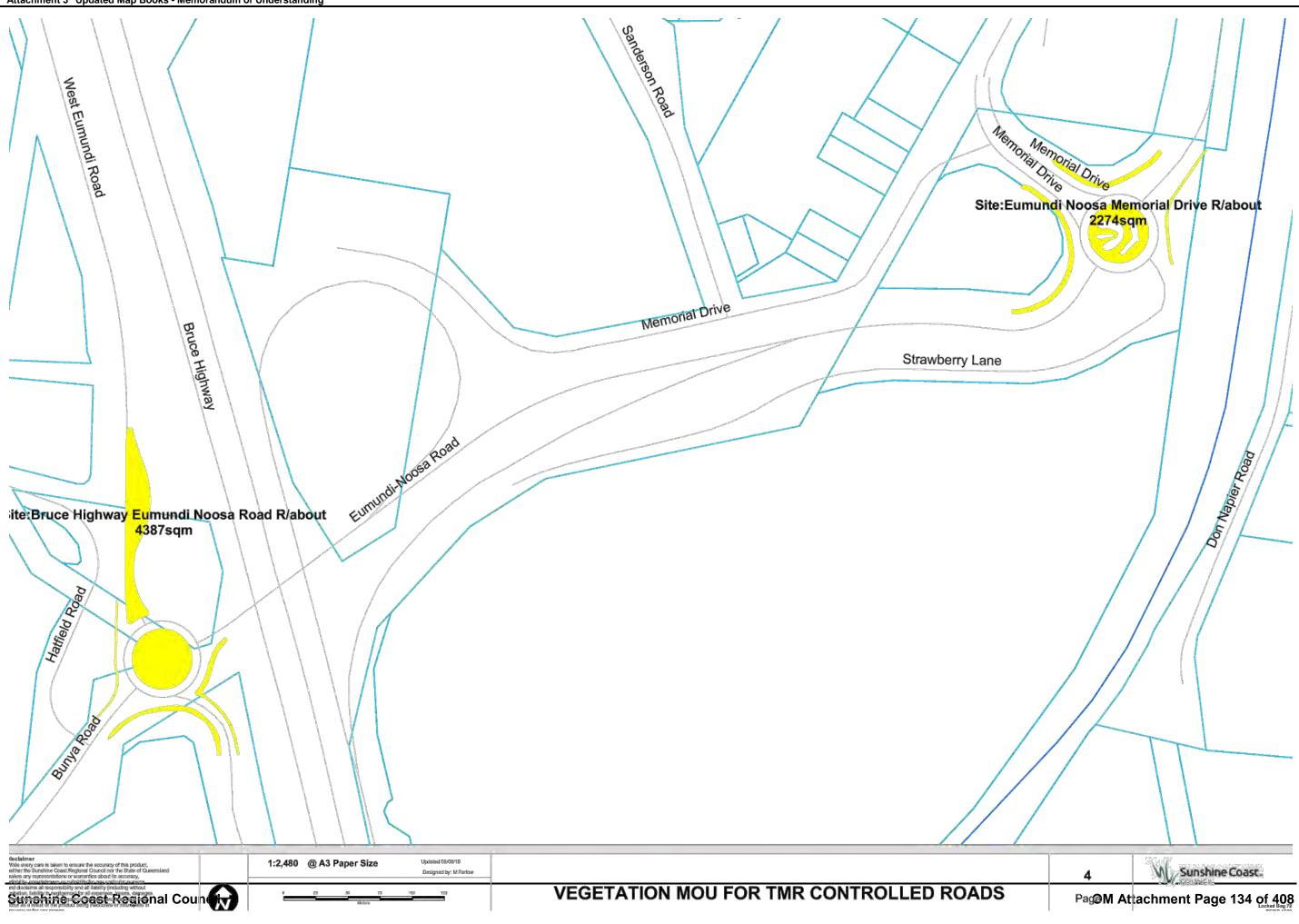
1

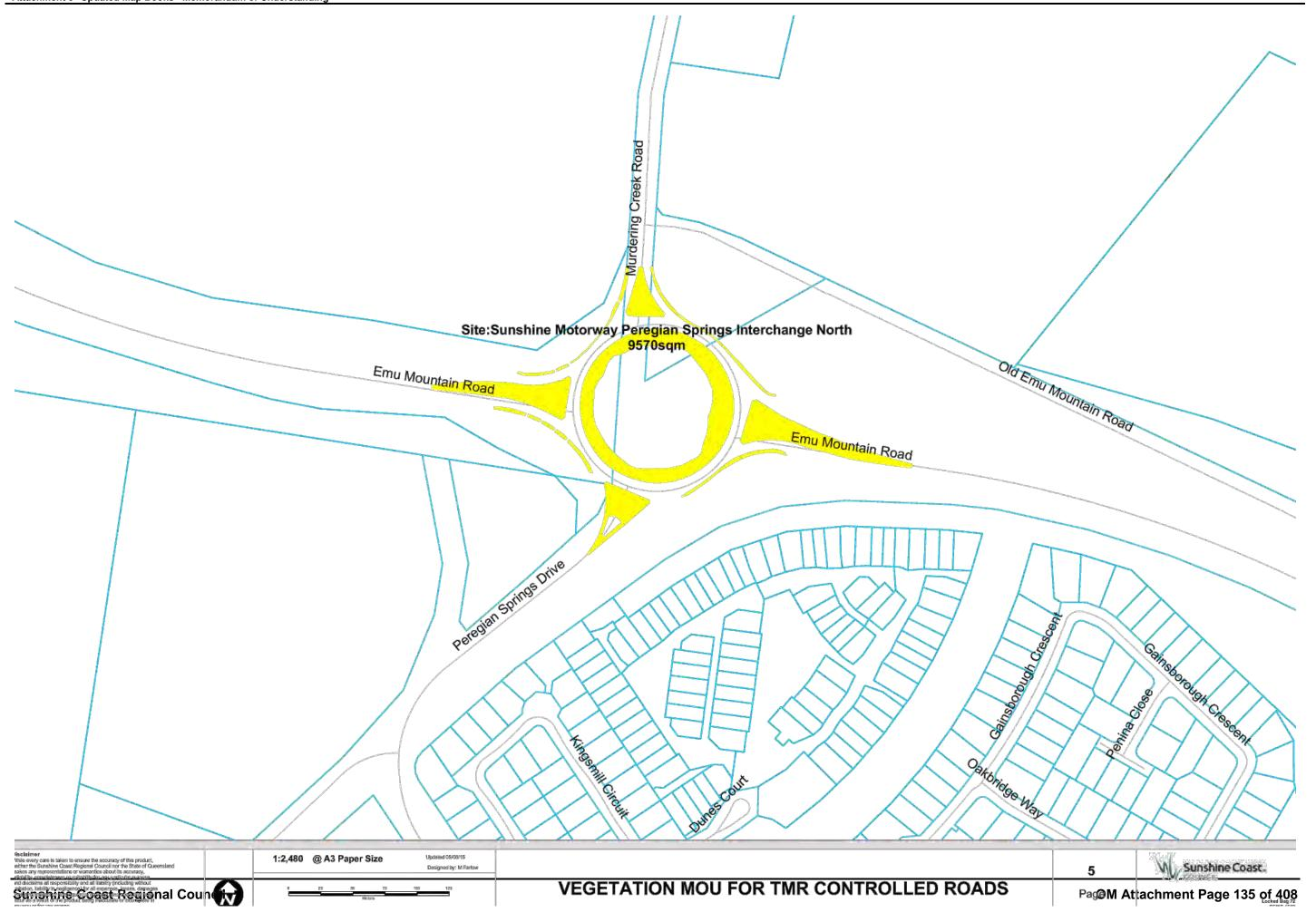
W Sunshine Coast.

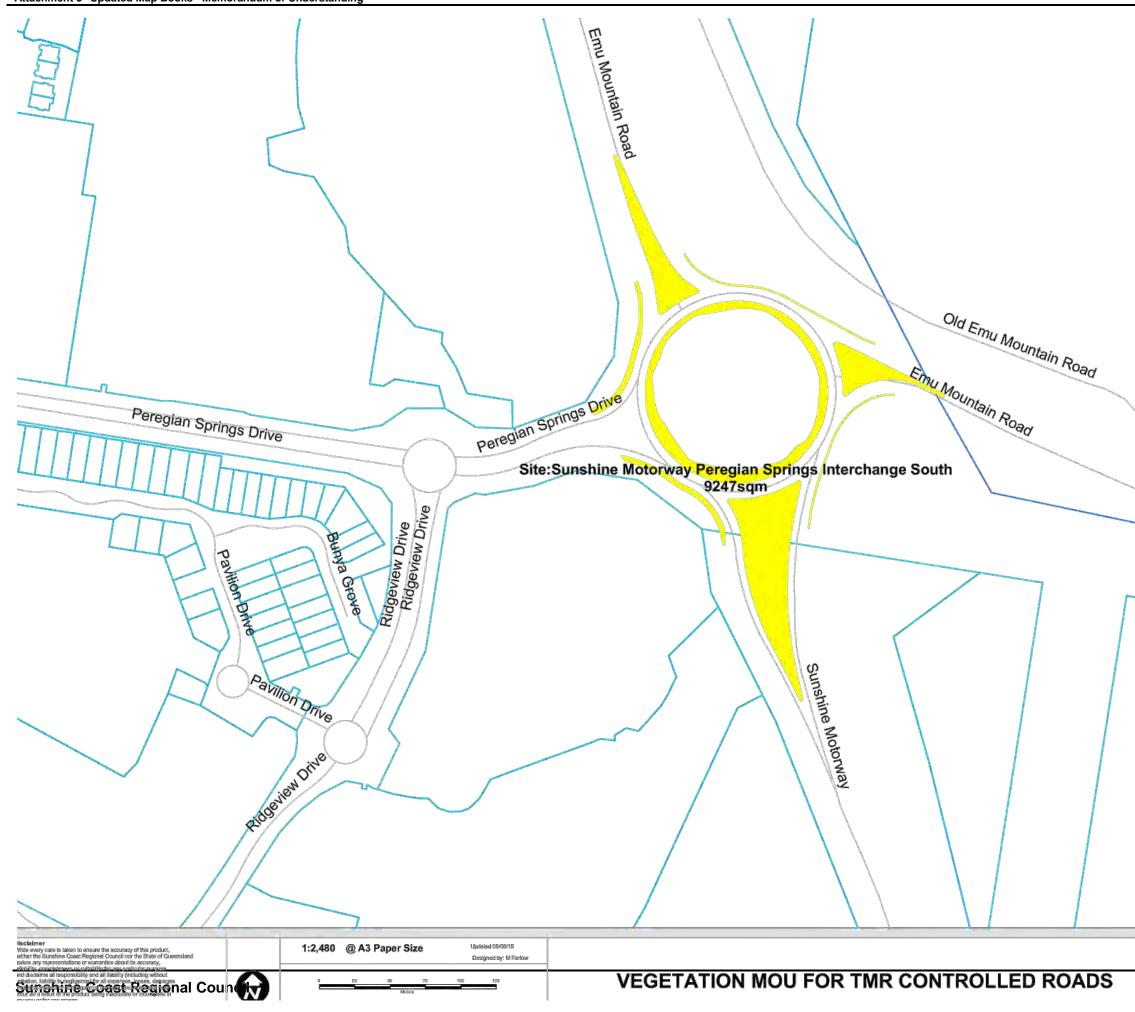



Attachment 3 Updated Map Books - Memorandum of Understanding





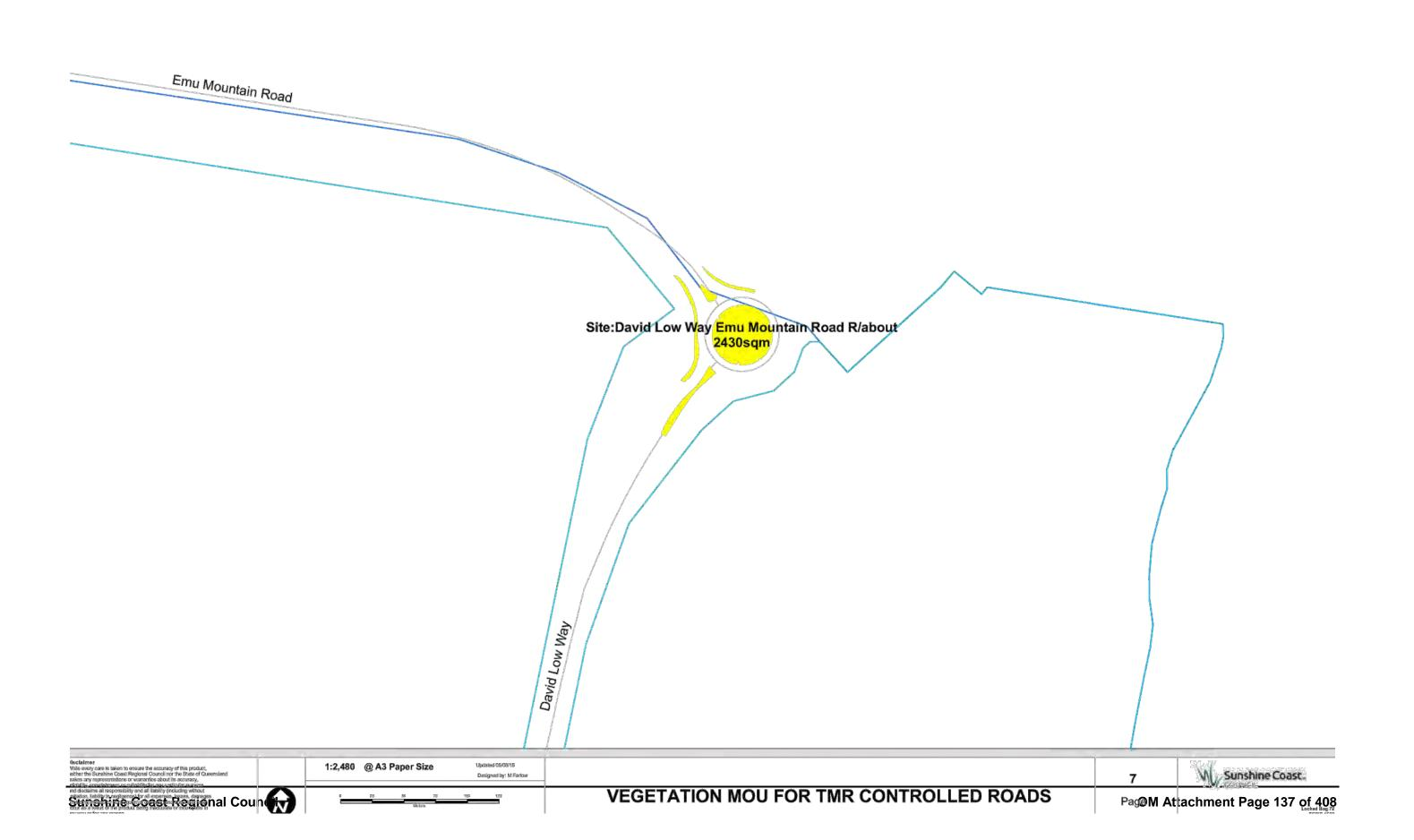


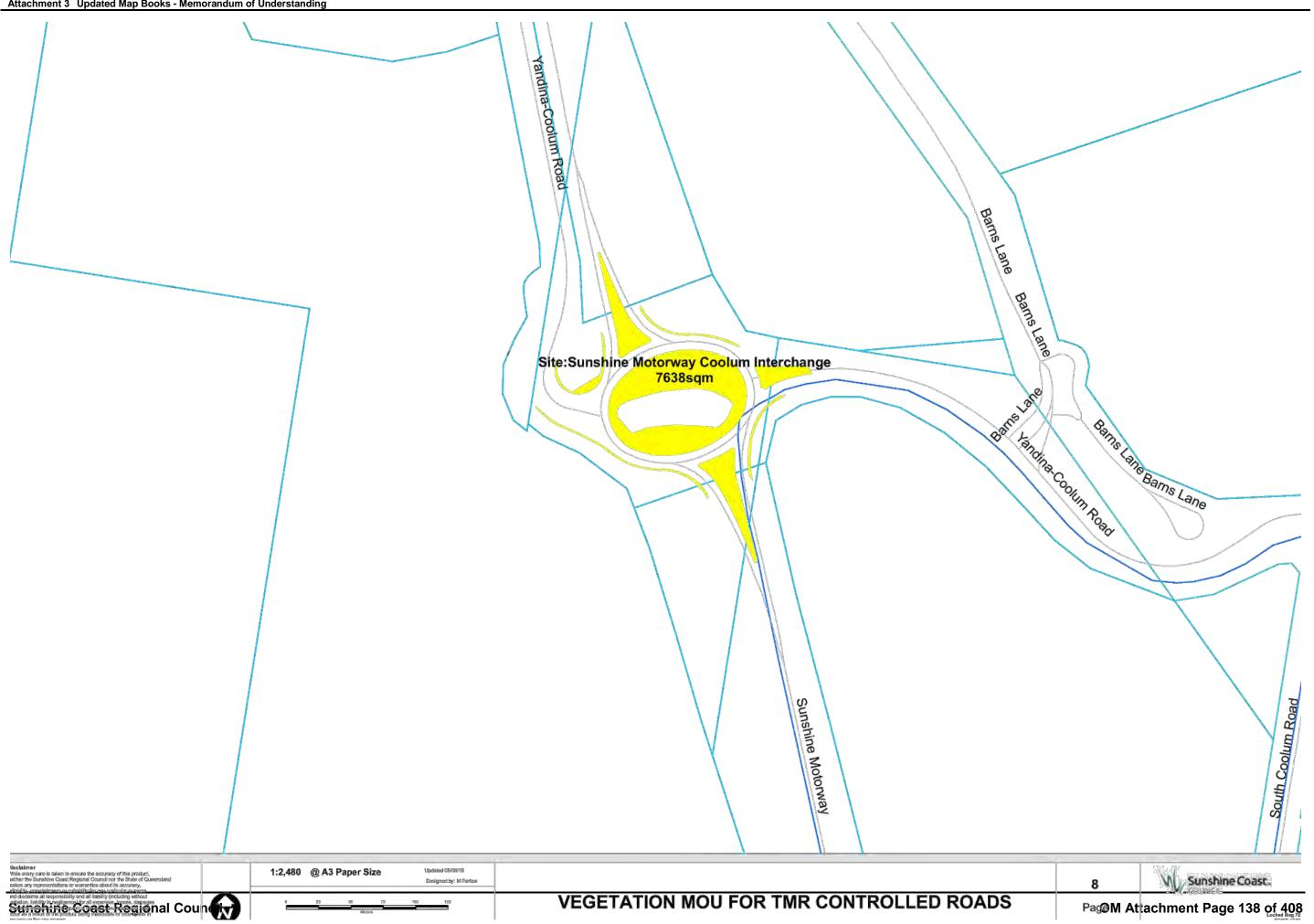


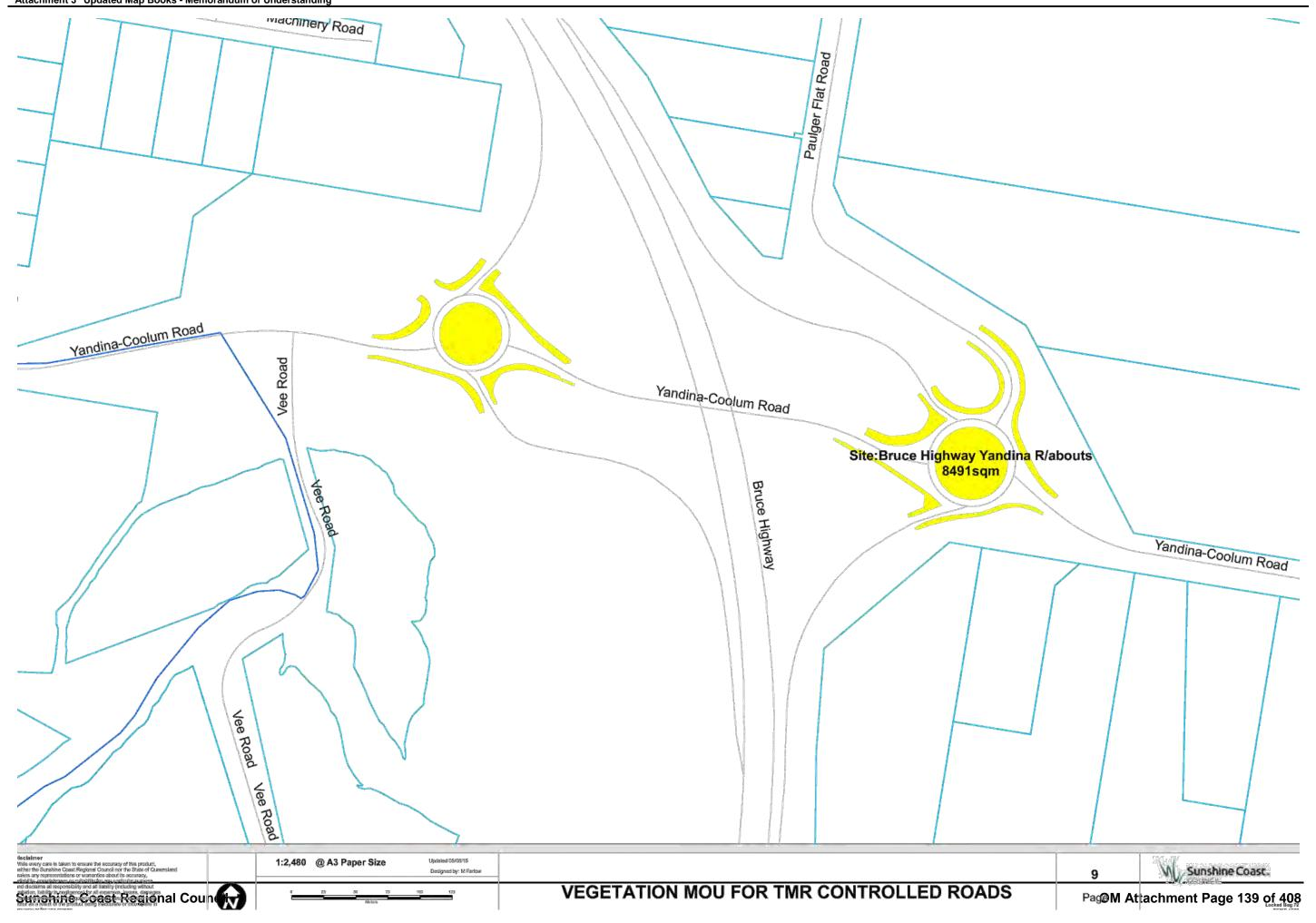


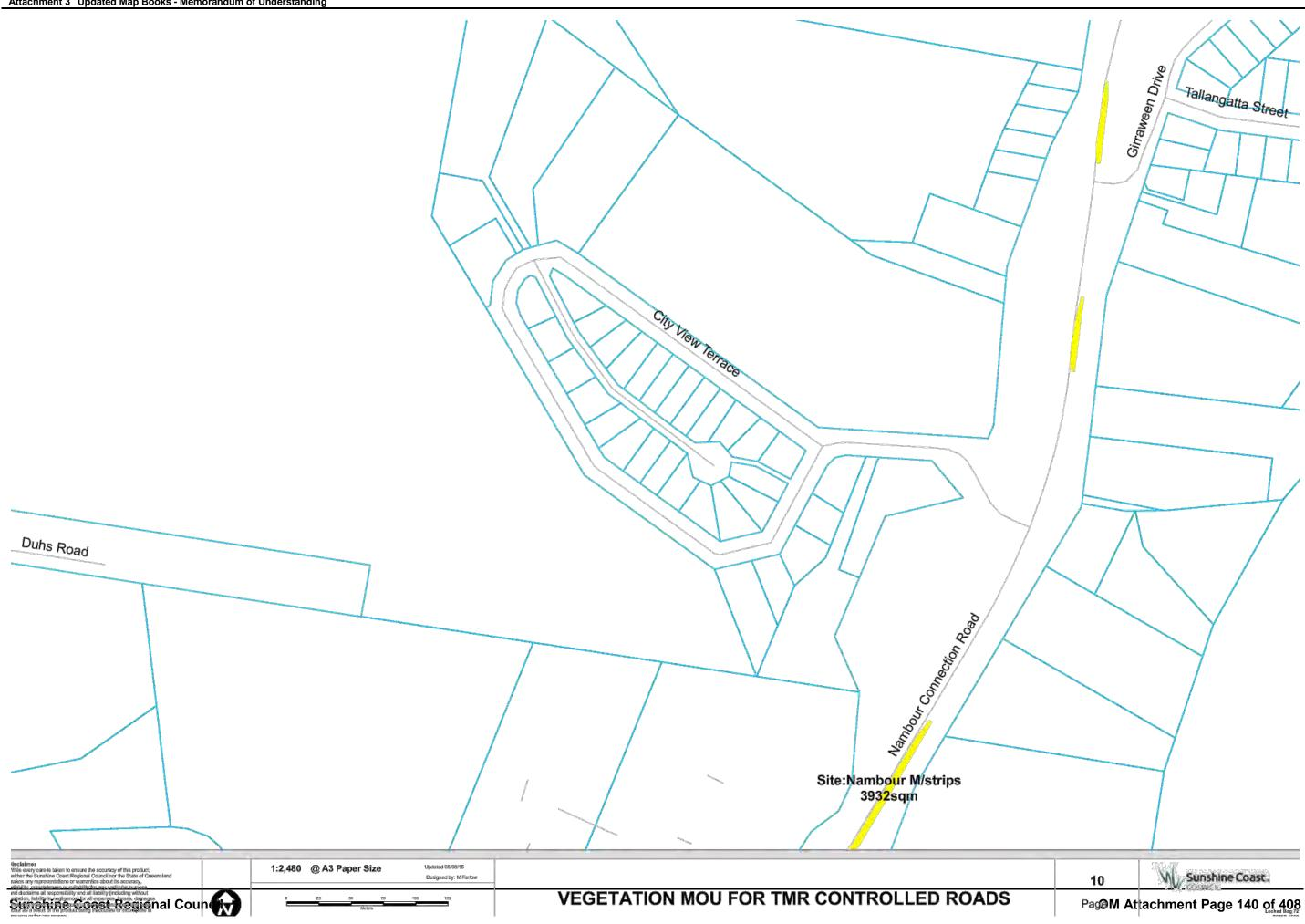


PageM Attachment Page 136 of 408

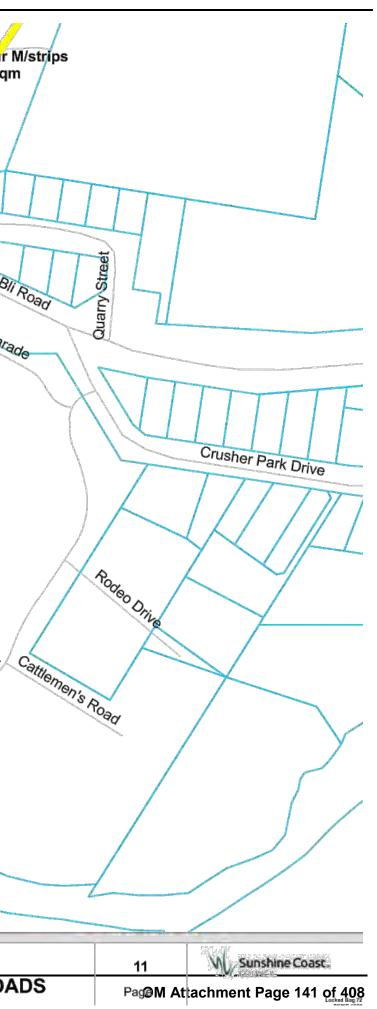


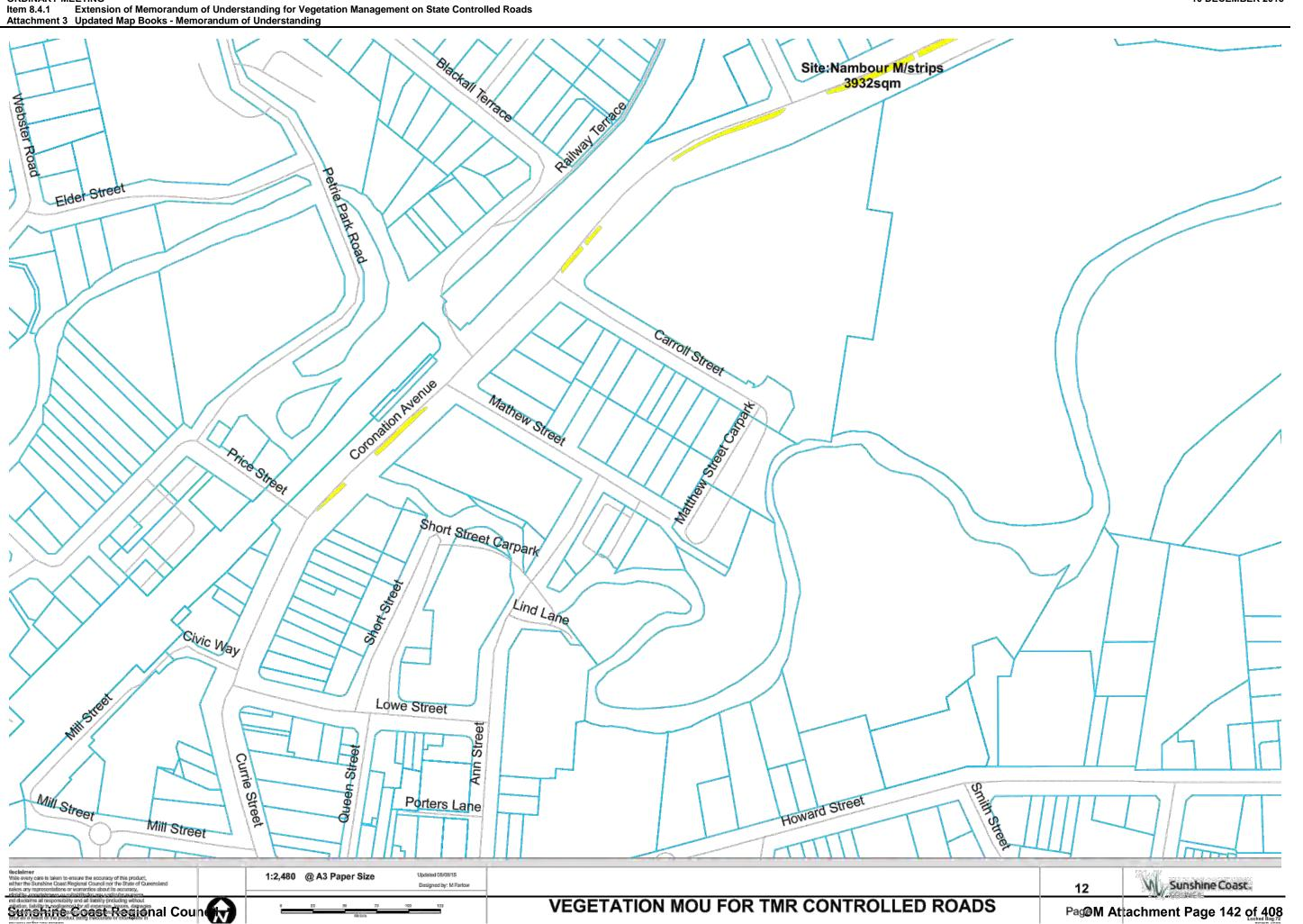




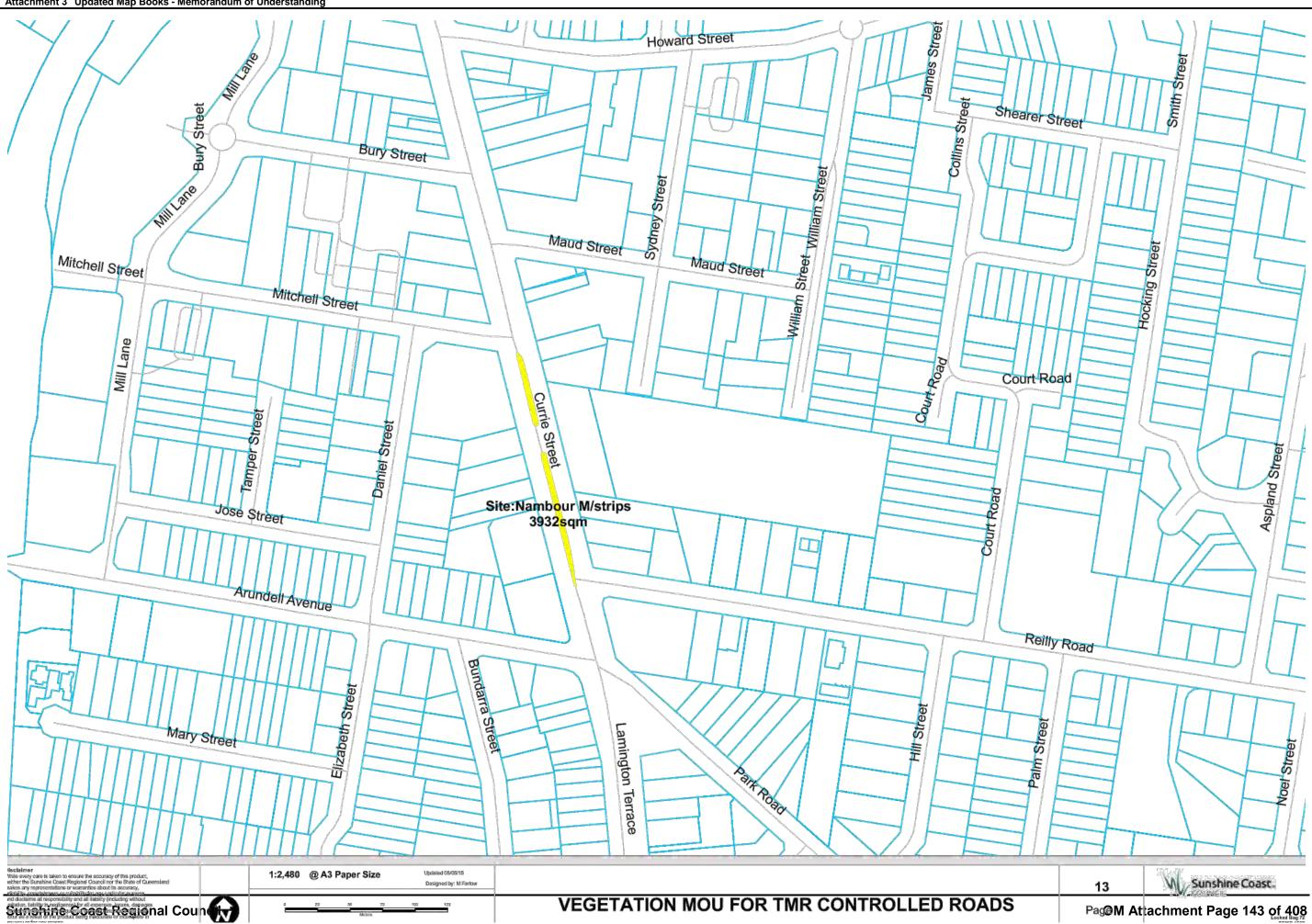


Site:Nambour M/strips 39<mark>32</mark>sqm National Park Road Stamel Street Bli Bli Road Sports Parade Sports Parade Eric Street Coronettion Alenue Rigby Donaldson Road Shee Grandstand Drive George Street Sports Parade Cresses, Exhibition Street Heiltage Terrace O-treese Showgrounds Road Tradelare Genlano School Street Isclaimer Wile every care is taken to ensure the socuracy of this product, sither the Sushan Coast Regional Council nor the State of Courentiand nakes any representations or varantike shout its accuracy. High Sy, received areas on contribution or warantike whoul its accuracy, which is a social to the state of the state of the state of the station, inbiting in nonlinemed for all emerges, damages SUSTICE THE STATE OF CONSTITUTION OF THE STATE State of the state of th 1:2,480 @ A3 Paper Size Updated 05/08/15 Designed by: M Farlow **VEGETATION MOU FOR TMR CONTROLLED ROADS**

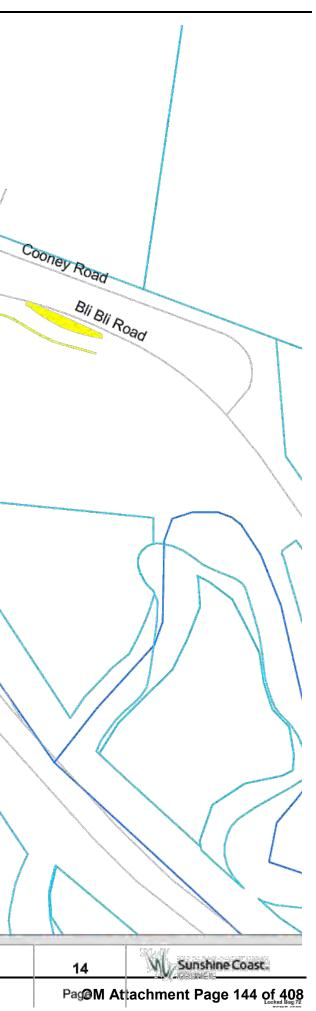




Attachment 3 Updated Map Books - Memorandum of Understanding



Aitle Range Road Bruce Highway Bli Bli Road BIBIROad BliBliRoad Site:Bruce Highway Bli Bli Road R/abouts 8643sqm Bli Bli Road Semerage Plant Road Idectainer Wild eveny care is taken to ensure the socuracy of this product, within the Sureshine Coast Registral Gonal nor the State of Gueensland within the Sureshine Coast Registral Gonal nor the State of Gueensland within the Sureshine Coast Registral Gonal Gonal Coast within the Coast Registral Coast Registral Gonal Coast state of a coast of the product coast of the Registral Gonal Coast but of a coast of the product coast of the Registral Factors and the Registral Coast but of a coast of the product coast of the Registral Factors and the Registr 1:2,480 @ A3 Paper Size Updated 05/08/15 Designed by: M Farlow **VEGETATION MOU FOR TMR CONTROLLED ROADS**



Site:Sunshine Motorway North Shore Connection Road Interchange 36146sqm

Court

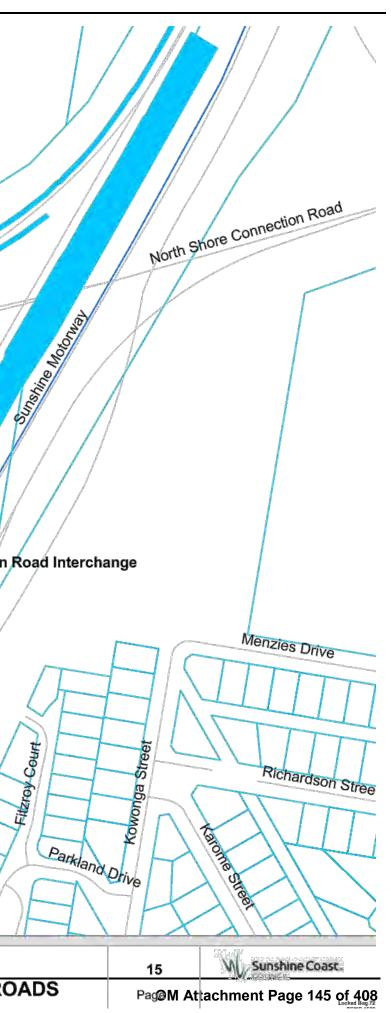
Fitzroy

Isclaimer Viile every care is taken to ensure the sourcary of this product, either the Surahine Coast Regional Council nor the State of Cusensland nakes any representations or warrantice about its accuracy. *editibility, concerning withing for any acciduate purports* and declarins all responsibility and all liability (including without registration, liability, nordingment/or all conserved. Joseph Alexanese relation). Isolation, proceedings of the sources of the sources and declarins all responsibility and all liability (including without relation). Isolation, proceedings of the sources of the sources relation. Isolation is accurate the sources of

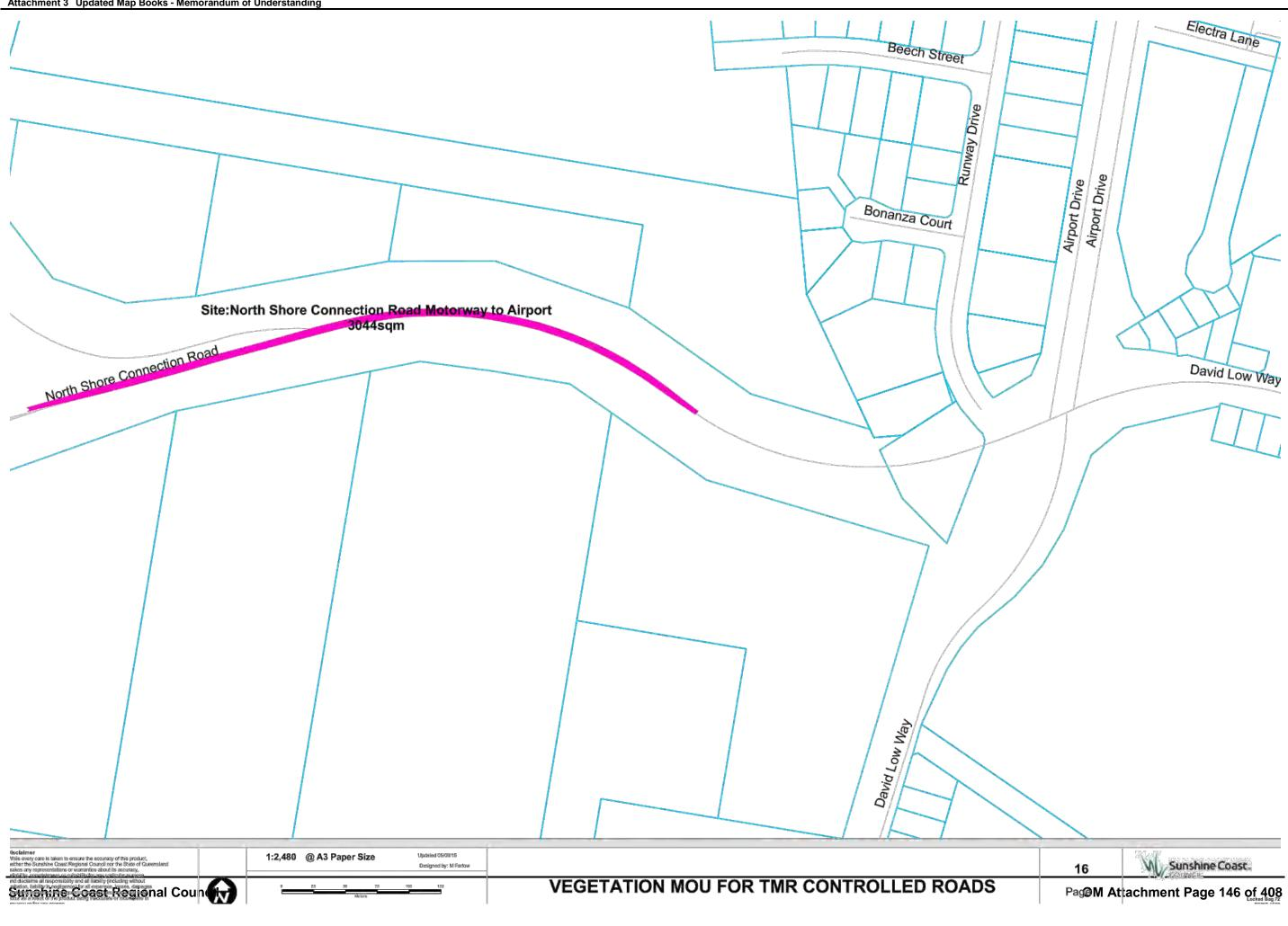
Fintand Road

1:2,480 @ A3 Paper Size Updated 05/08/15 Designed by: M Farlow

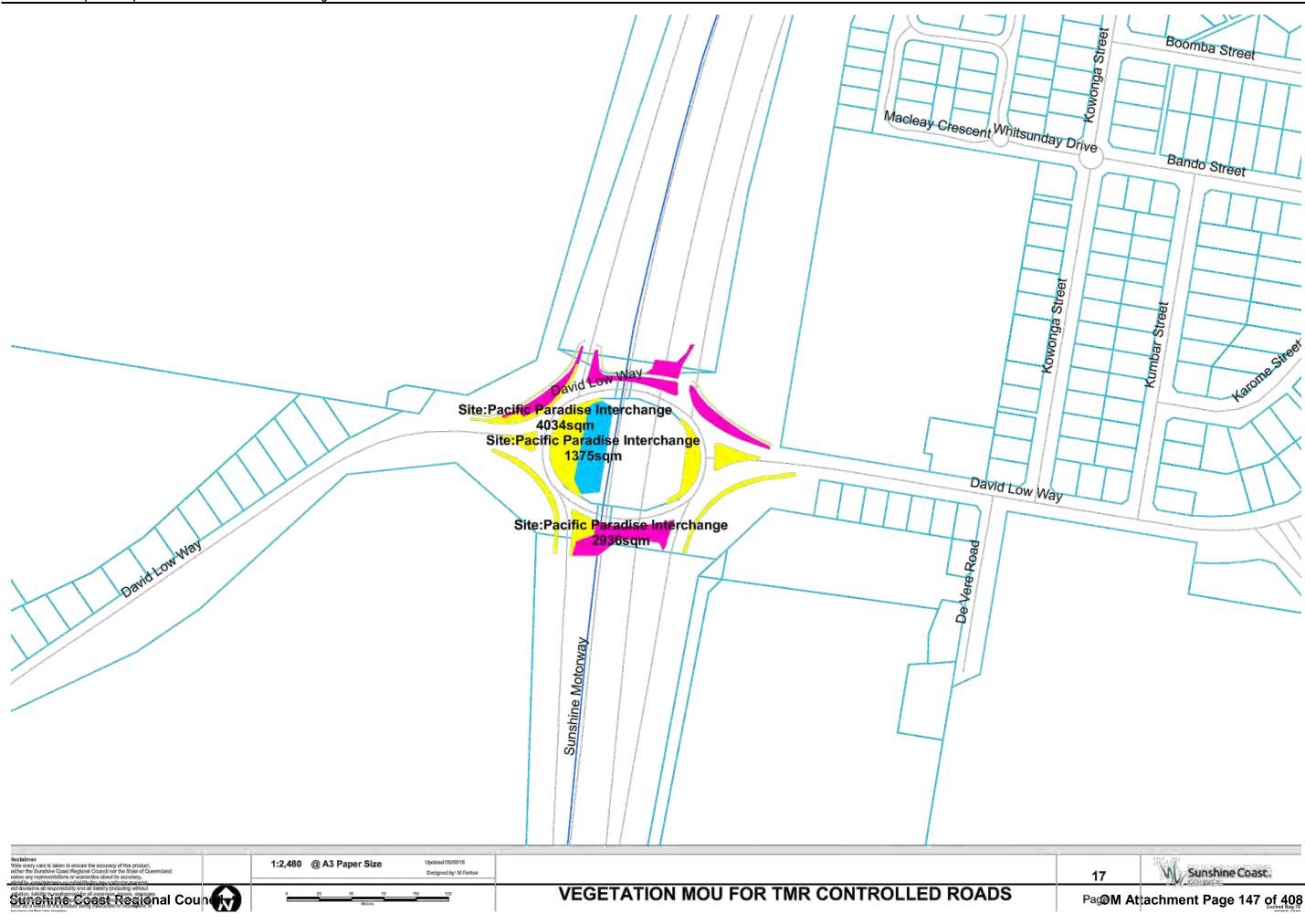
VEGETATION MOU FOR TMR CONTROLLED ROADS



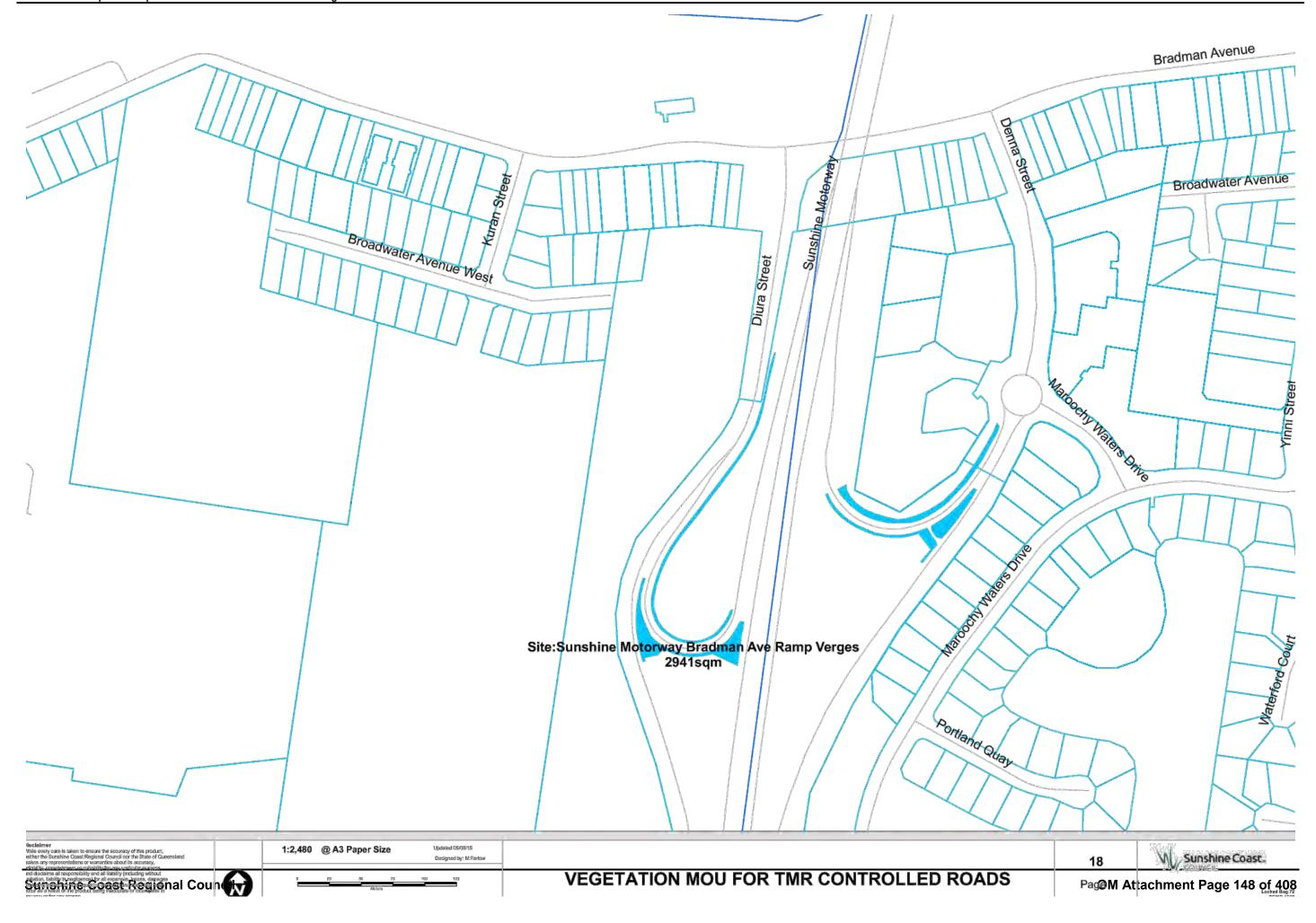
ORDINARY MEETING Item 8.4.1 Extension of Memorandum of Understanding for Vegetation Management on State Controlled Roads Attachment 3 Updated Map Books - Memorandum of Understanding



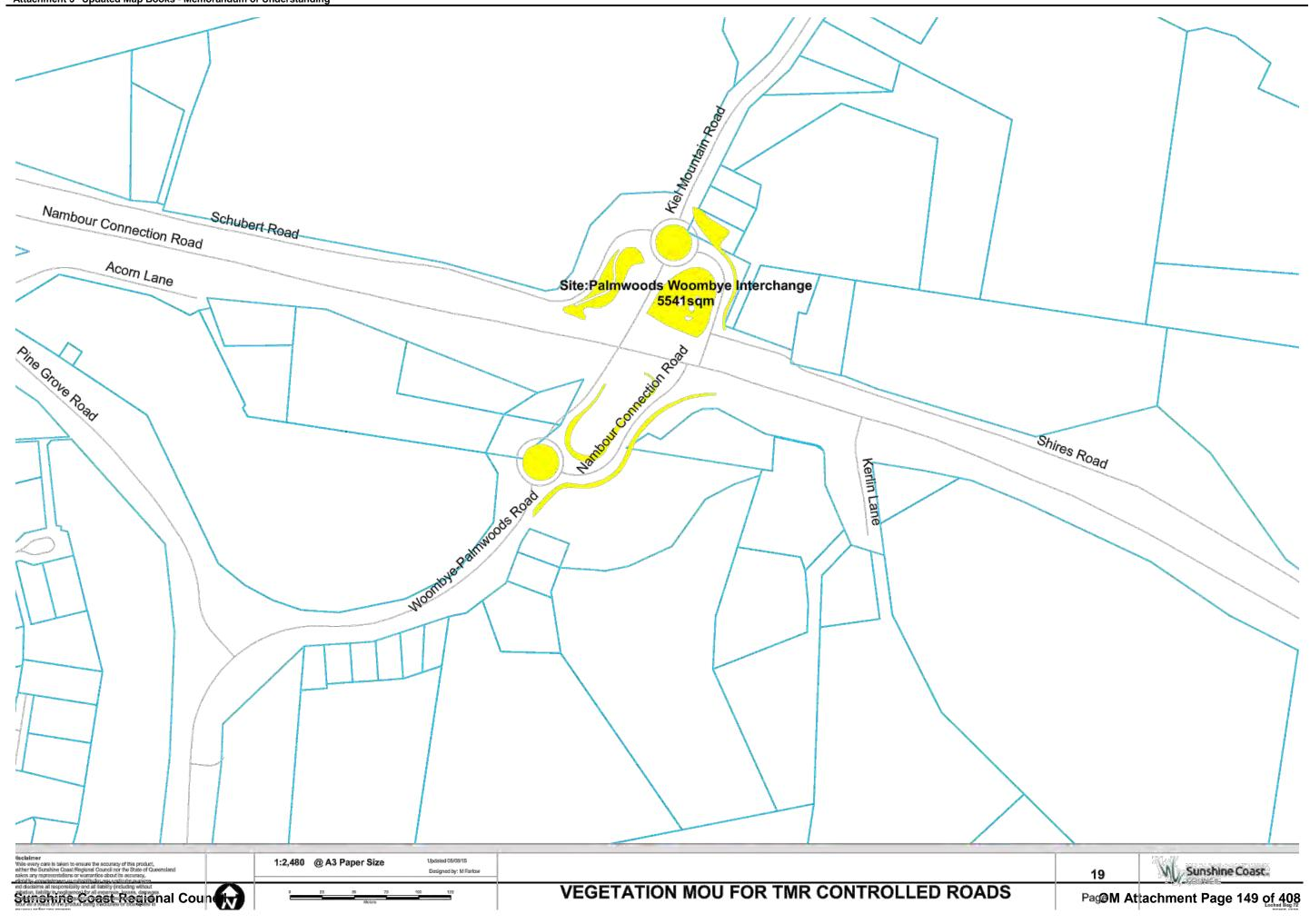
10 DECEMBER 2015

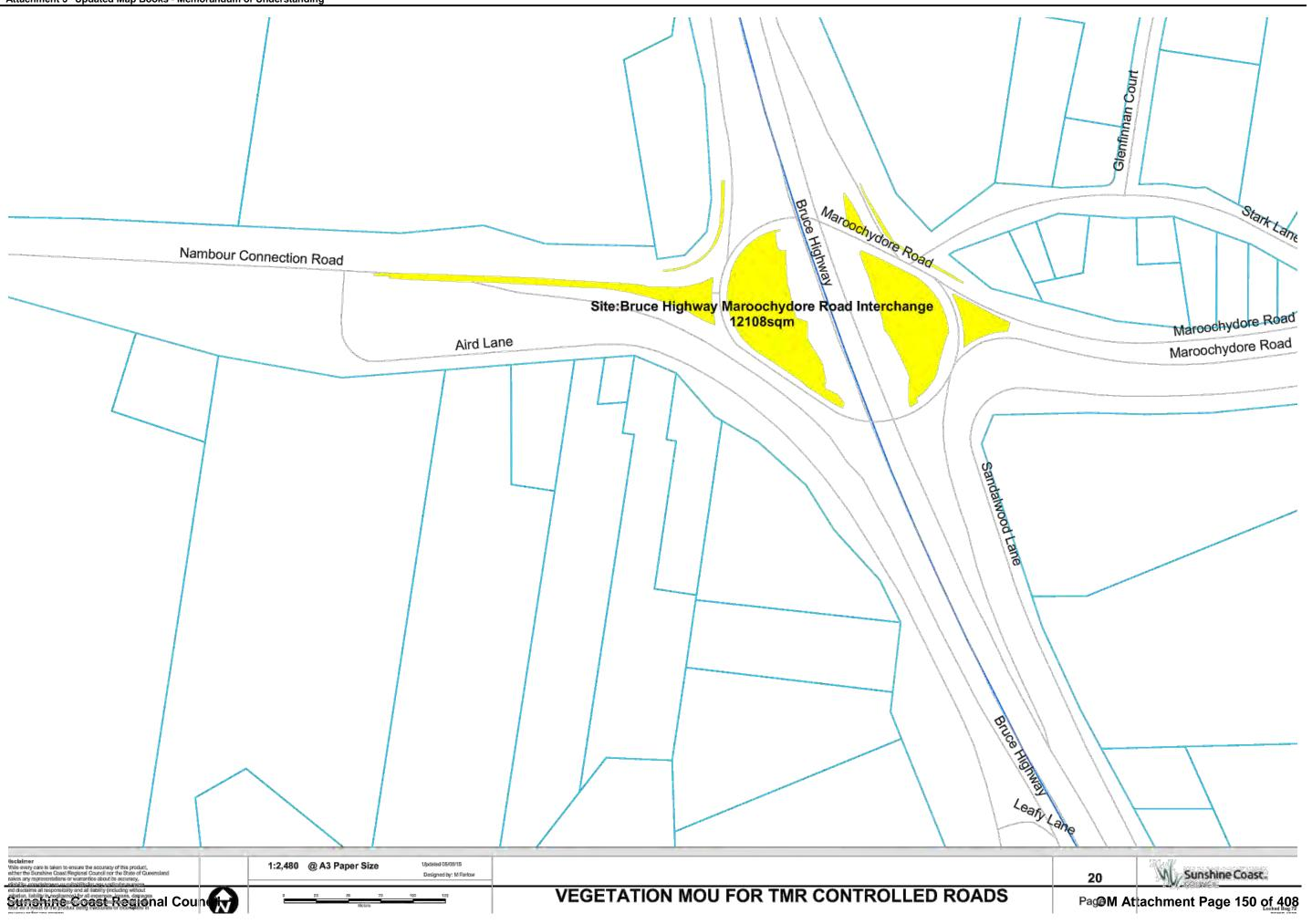


10 DECEMBER 2015

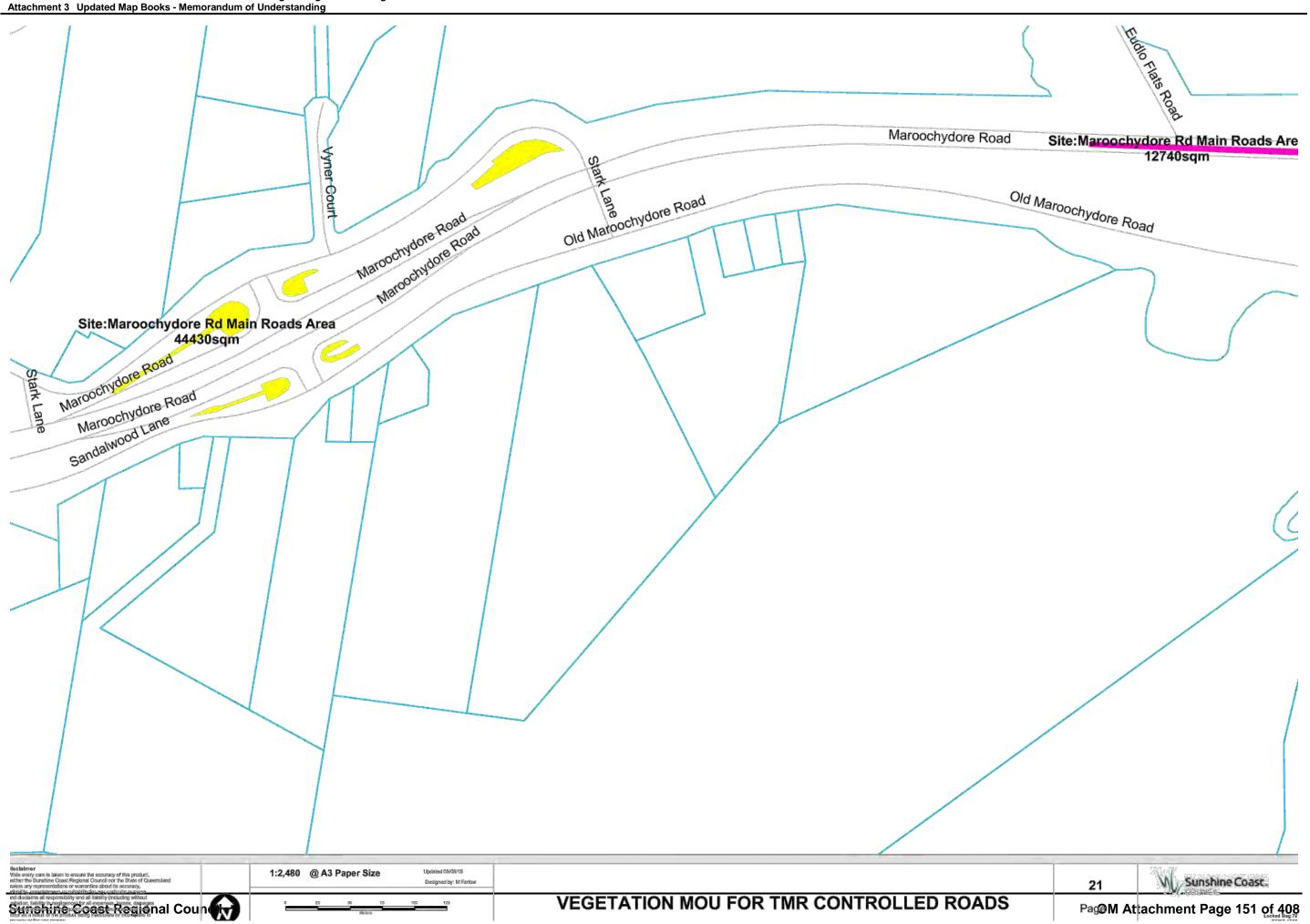


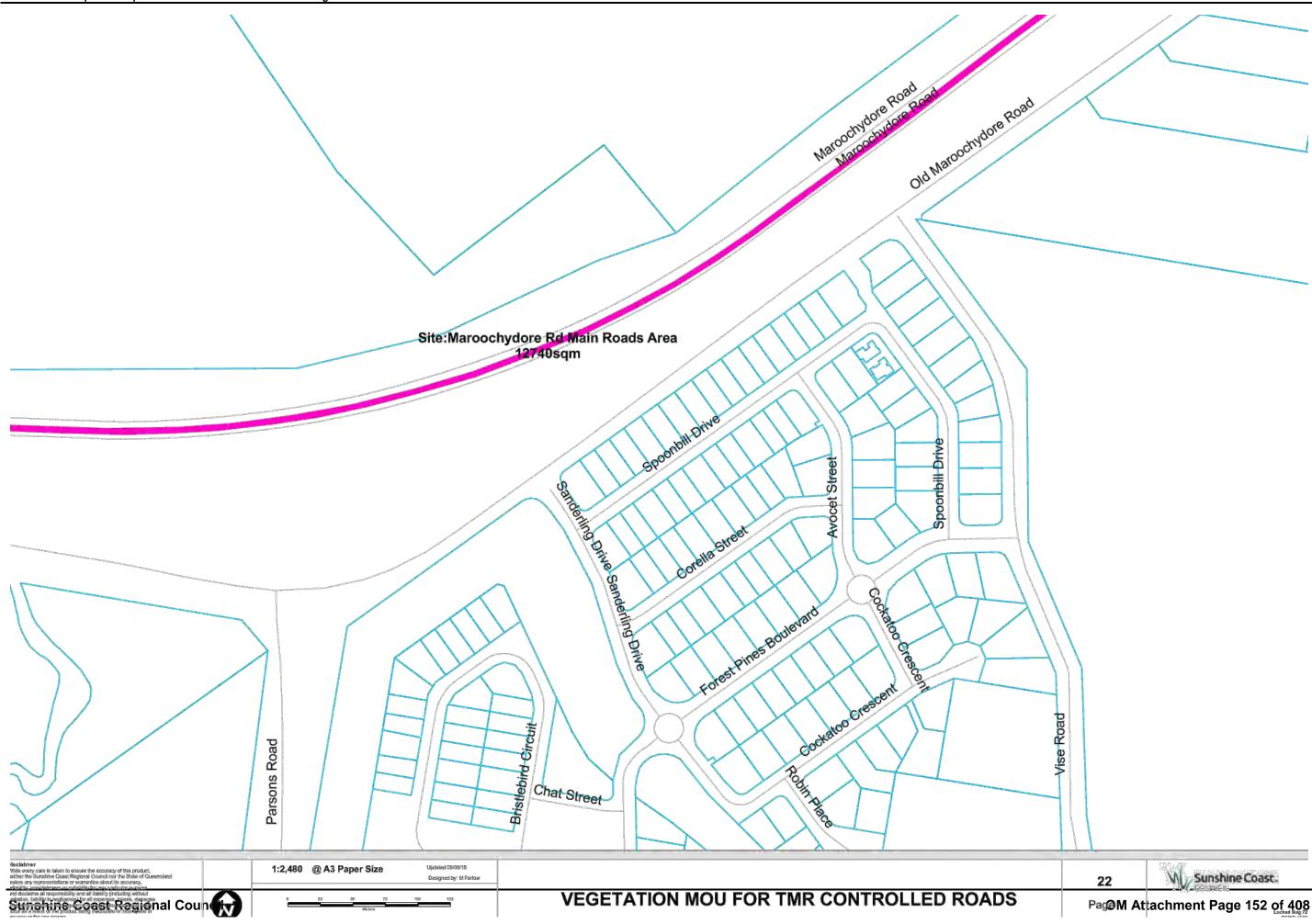
ORDINARY MEETING Item 8.4.1 Extension of Memorandum of Understanding for Vegetation Management on State Controlled Roads Attachment 3 Updated Map Books - Memorandum of Understanding

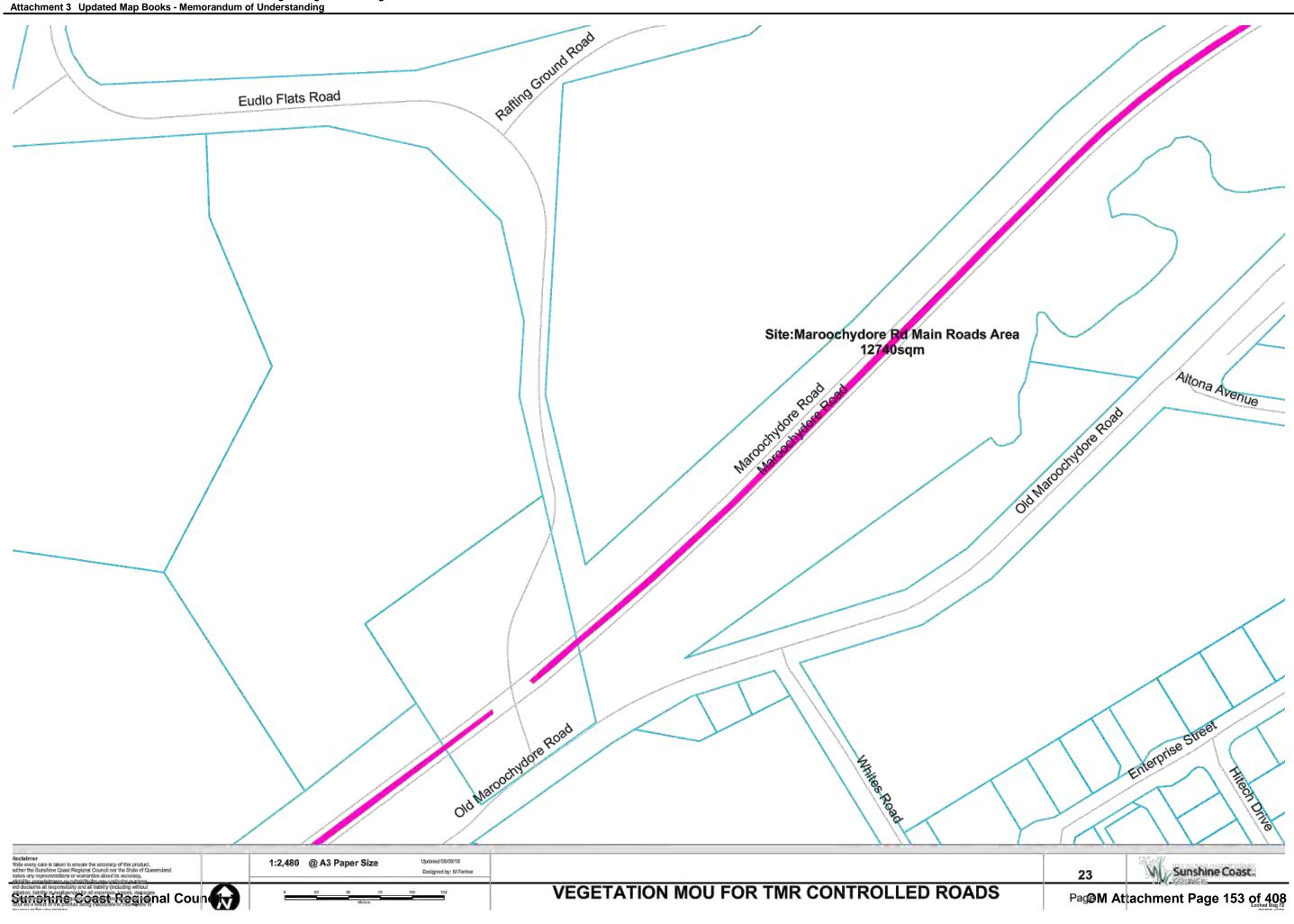




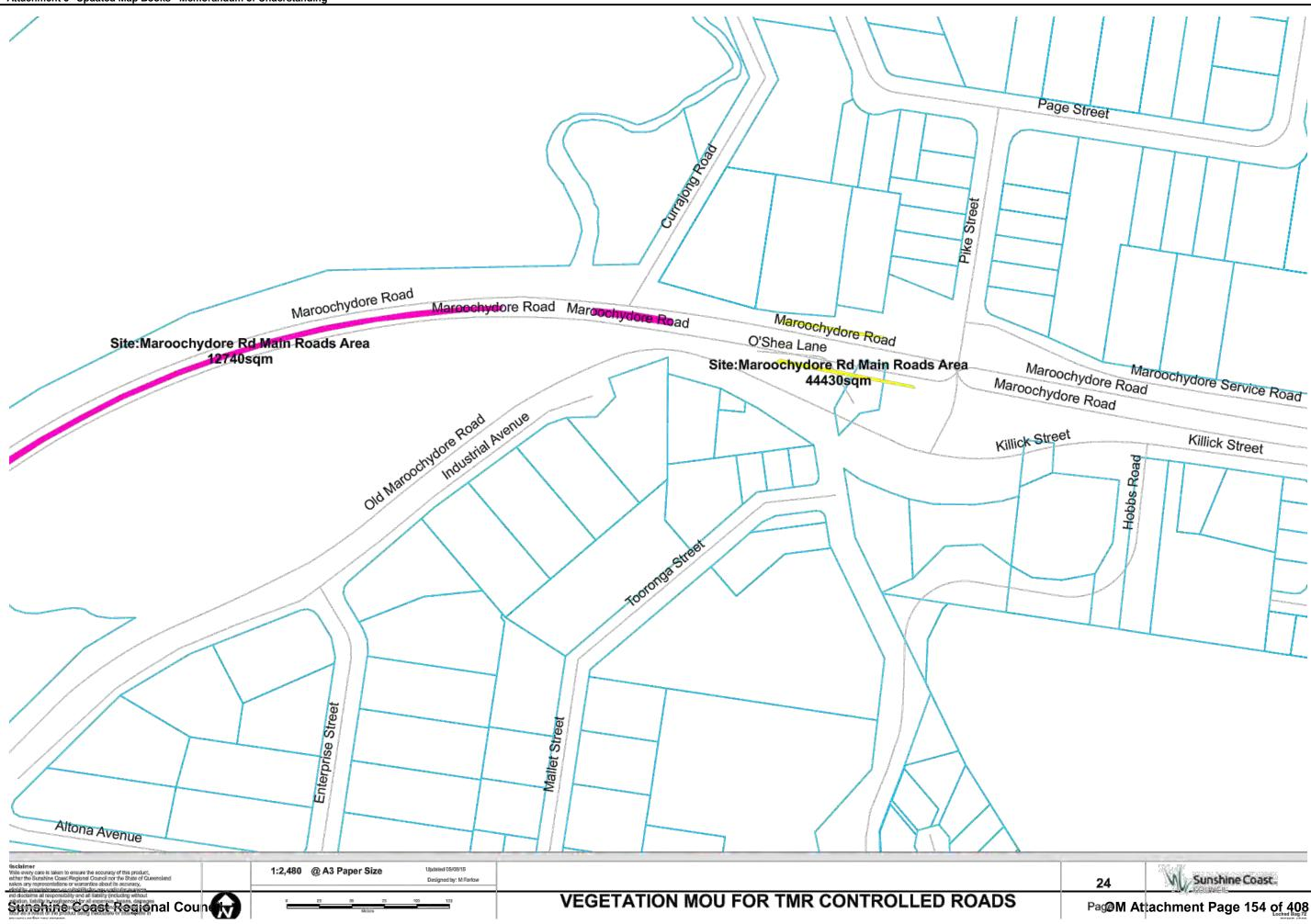
10 DECEMBER 2015

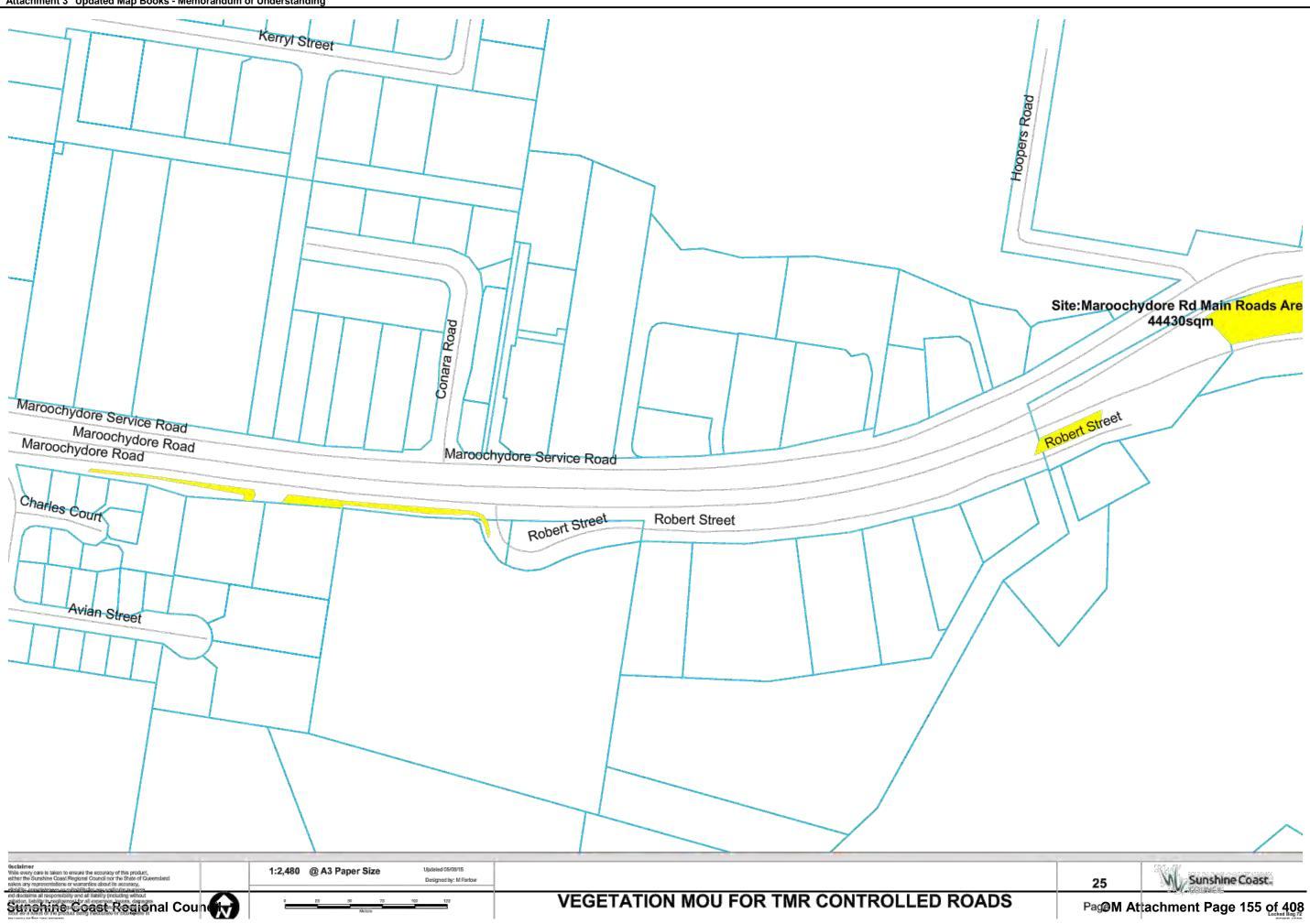


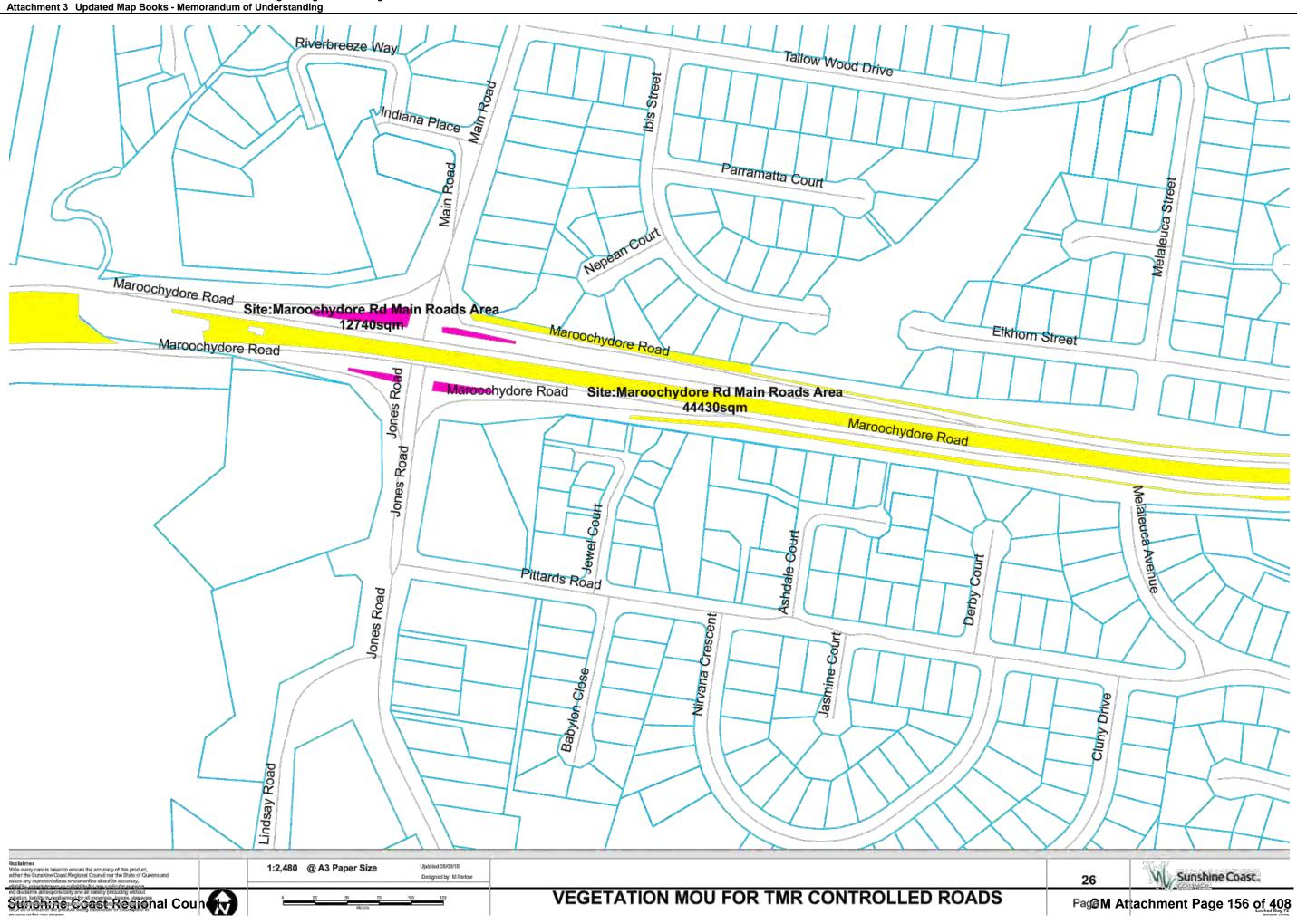




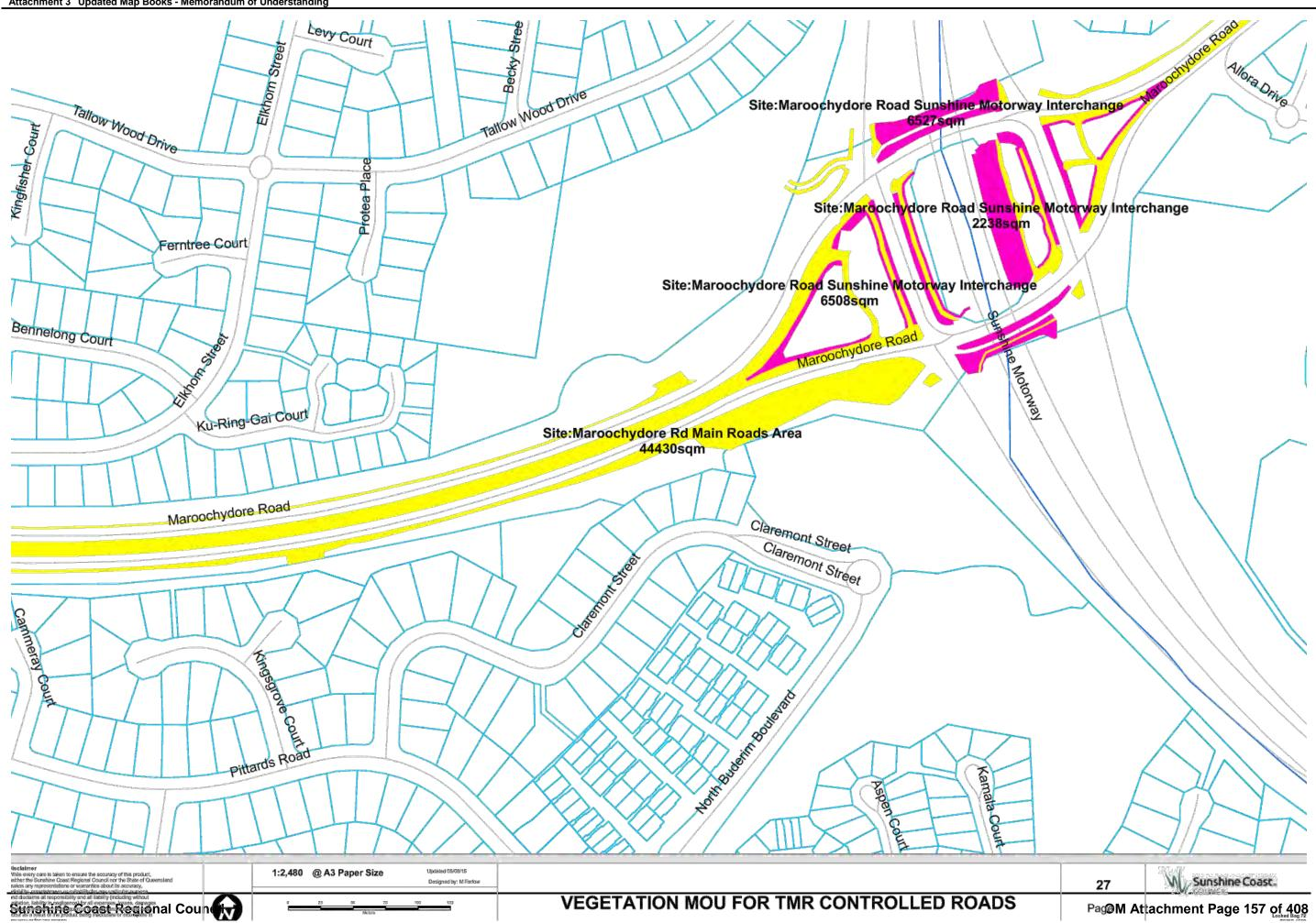
ORDINARY MEETING Item 8.4.1 Extension of Memorandum of Understanding for Vegetation Management on State Controlled Roads Attachment 3 Updated Map Books - Memorandum of Understanding

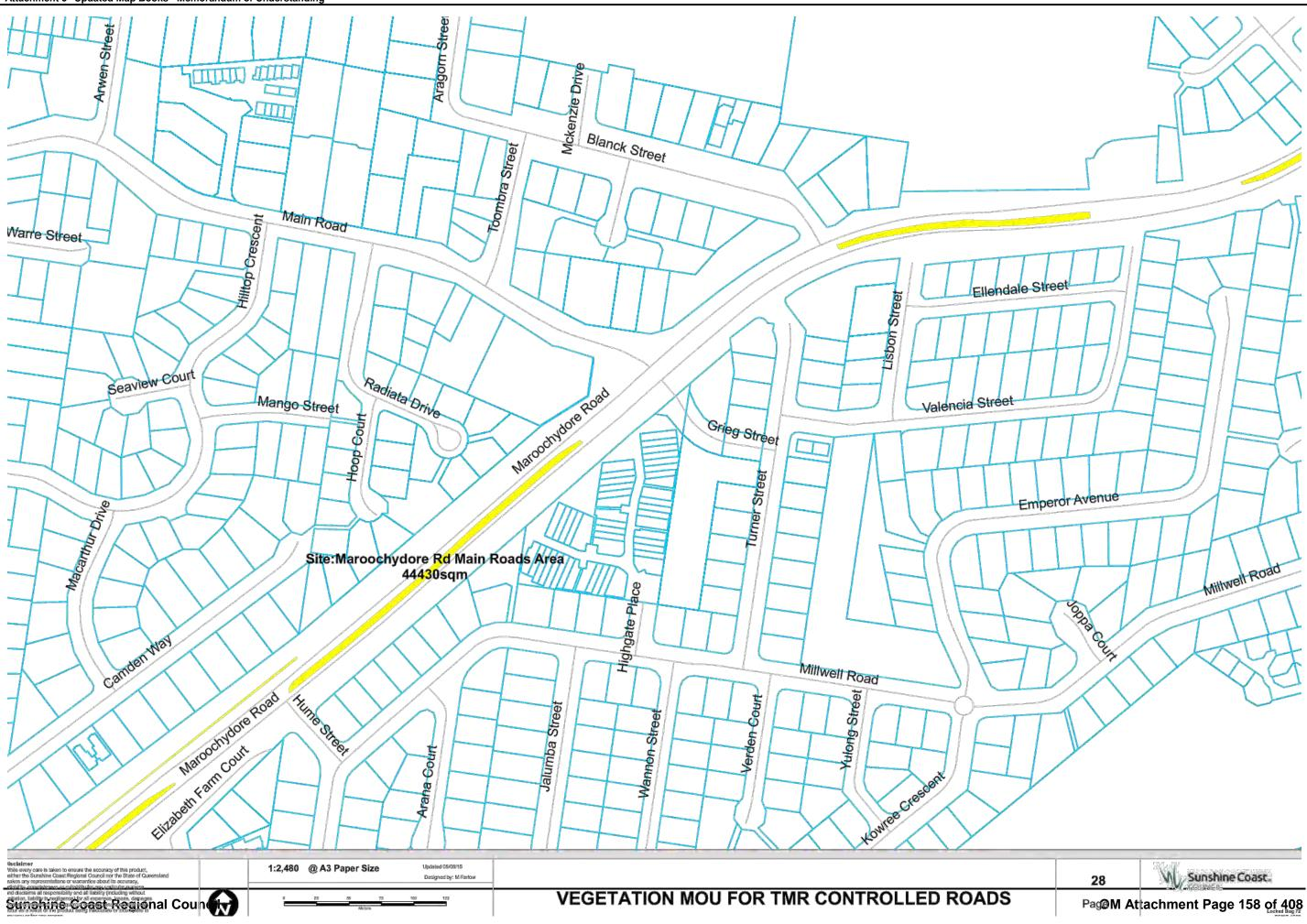


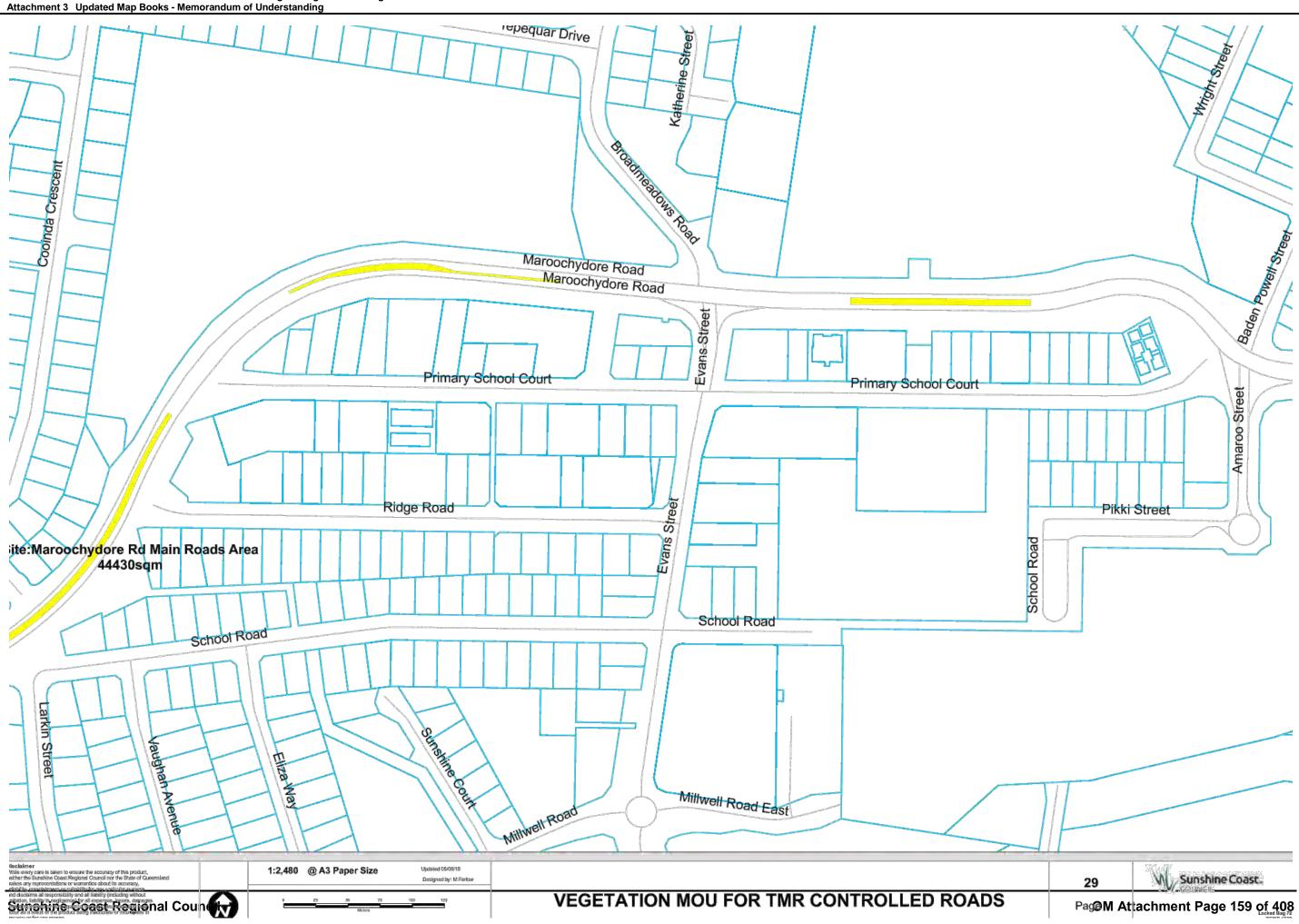




Attachment 3 Updated Map Books - Memorandum of Understanding

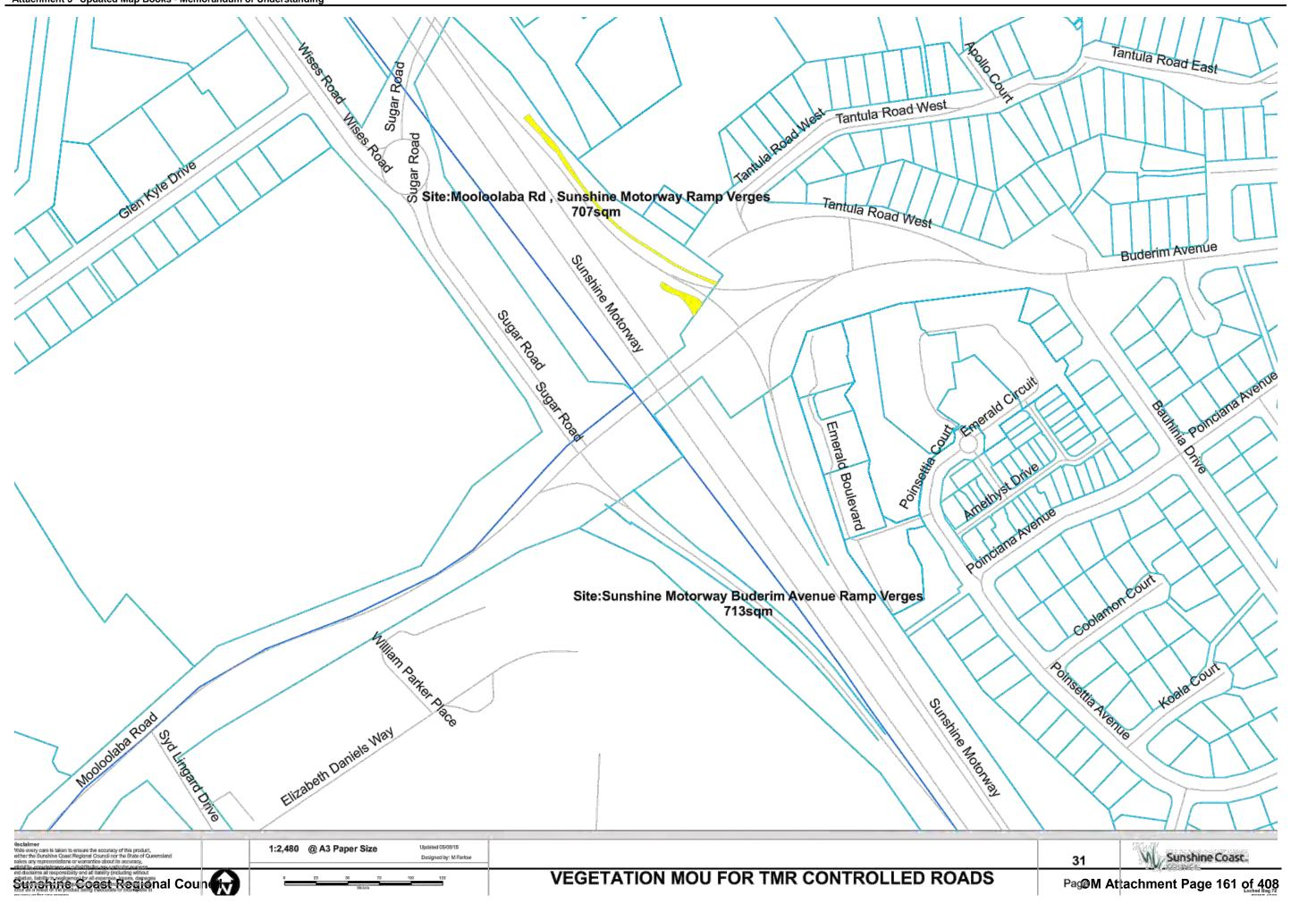




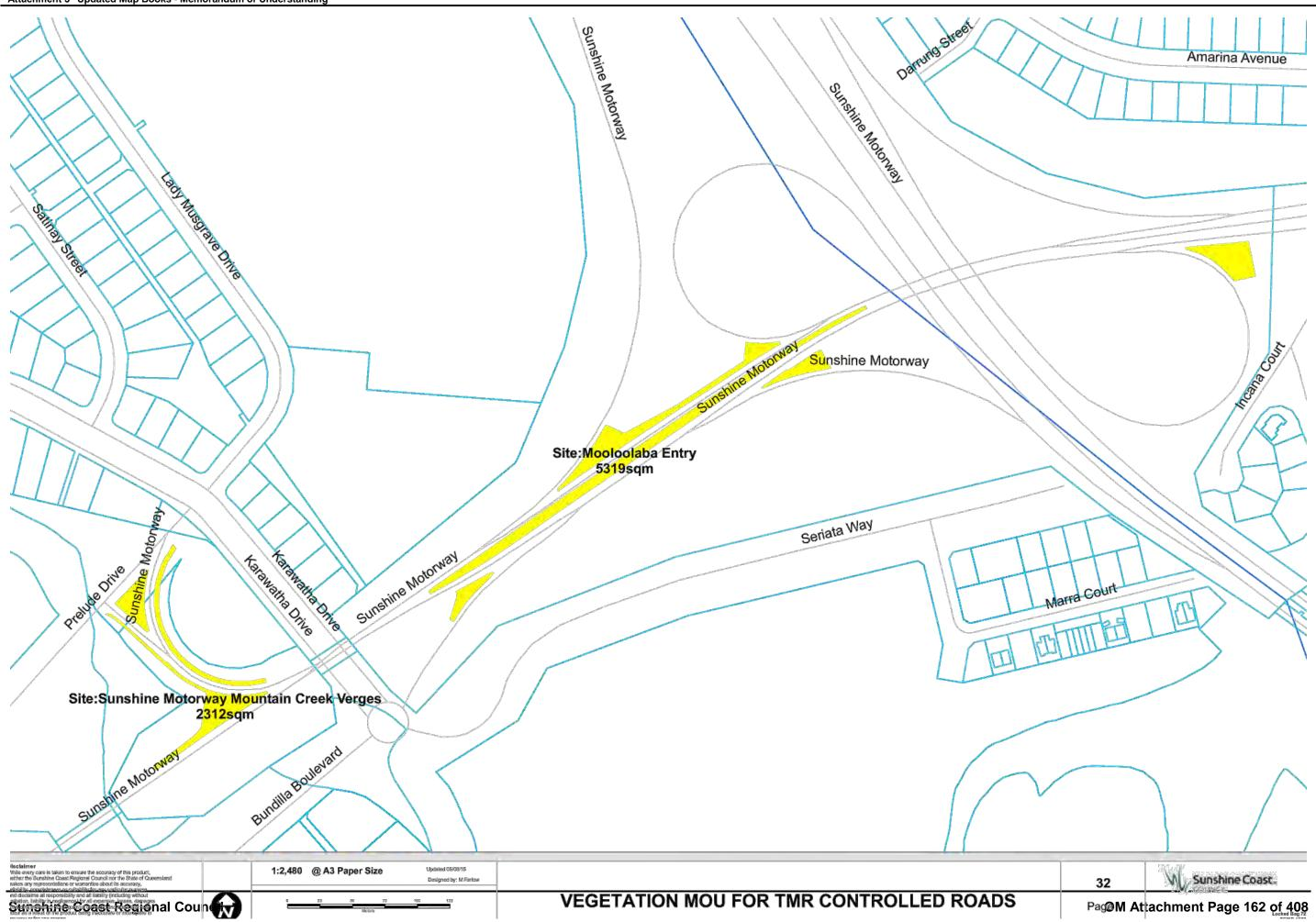


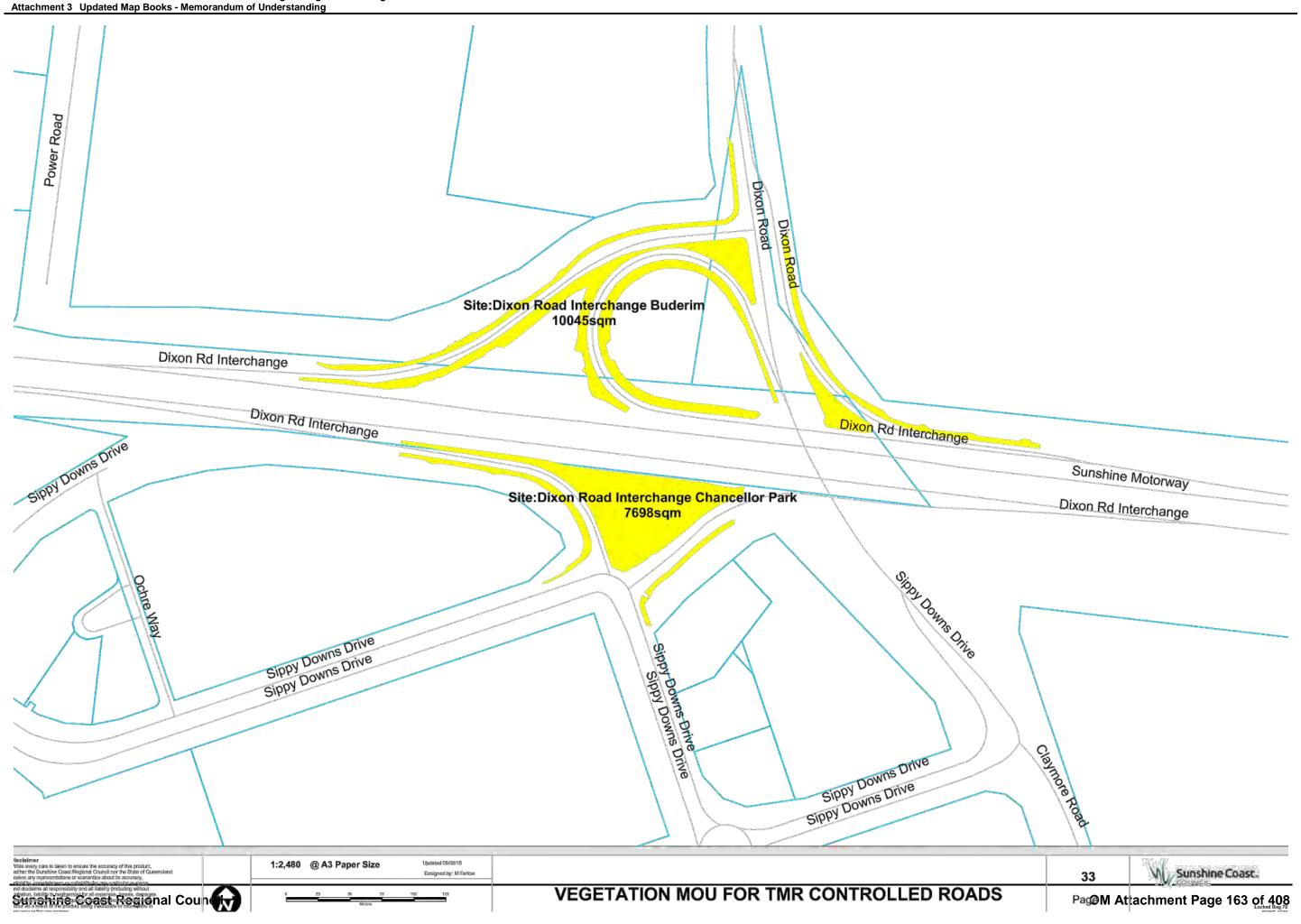
Duporth Avenue Beach Road Church Street locean Stree OceanStreet Maroochydore Road Maroochydore Road Ocean Street Dup porth Avenue Sunseeker Parade Horton Parade The Esplanade First Avenue Commeal Parade Site:Horton Pde Medians, F/paths 173sgm Commeal Parade Memorial Avenue George Street Plaza Parade Plaza Parade Plaza Parade Mungar Street Aerodrome Road Maud Street Golf Street Isclaimer Wile every care is taken to ensure the accuracy of this product, either the Sunshine Coast Regional Council nor the State of Queensland nakes any representialiens or warrantics about its accuracy, effekting to considerances on article to protein propose and declarins all responsibility and all liability (including without patients, liability in performance for all compression. Jasse, Jasse, Alamanas 1:2,480 @ A3 Paper Size Updated 05/08/15 Designed by: M Farlow VEGETATION MOU FOR TMR CONTROLLED ROADS

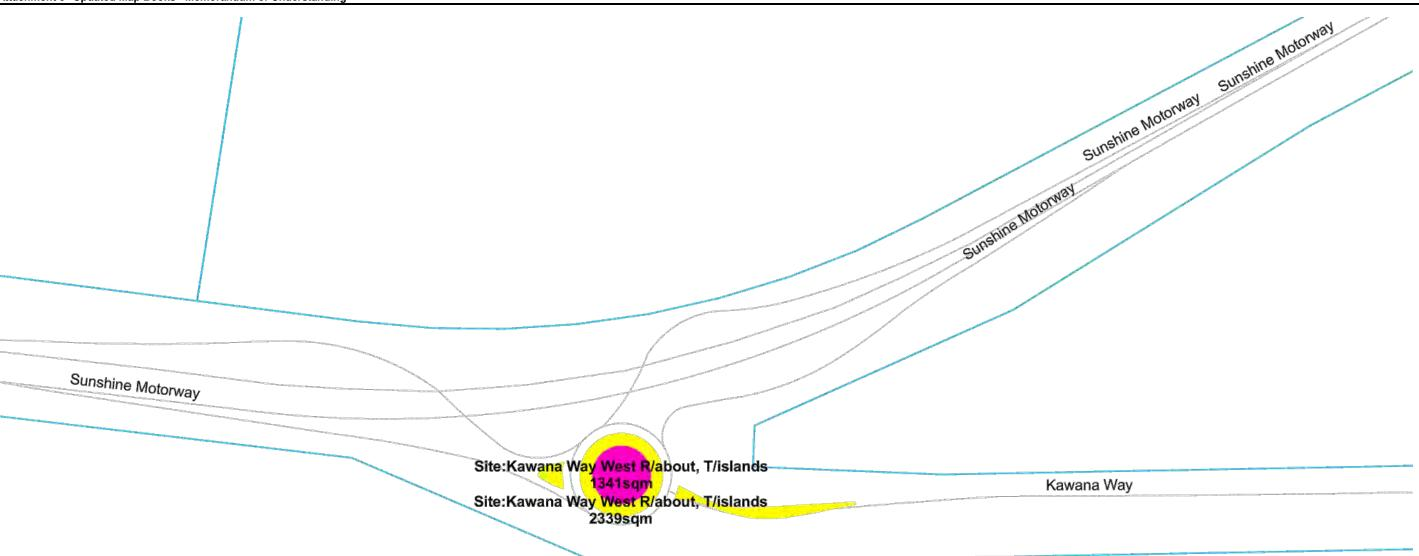




ORDINARY MEETING Item 8.4.1 Extension of Memorandum of Understanding for Vegetation Management on State Controlled Roads Attachment 3 Updated Map Books - Memorandum of Understanding







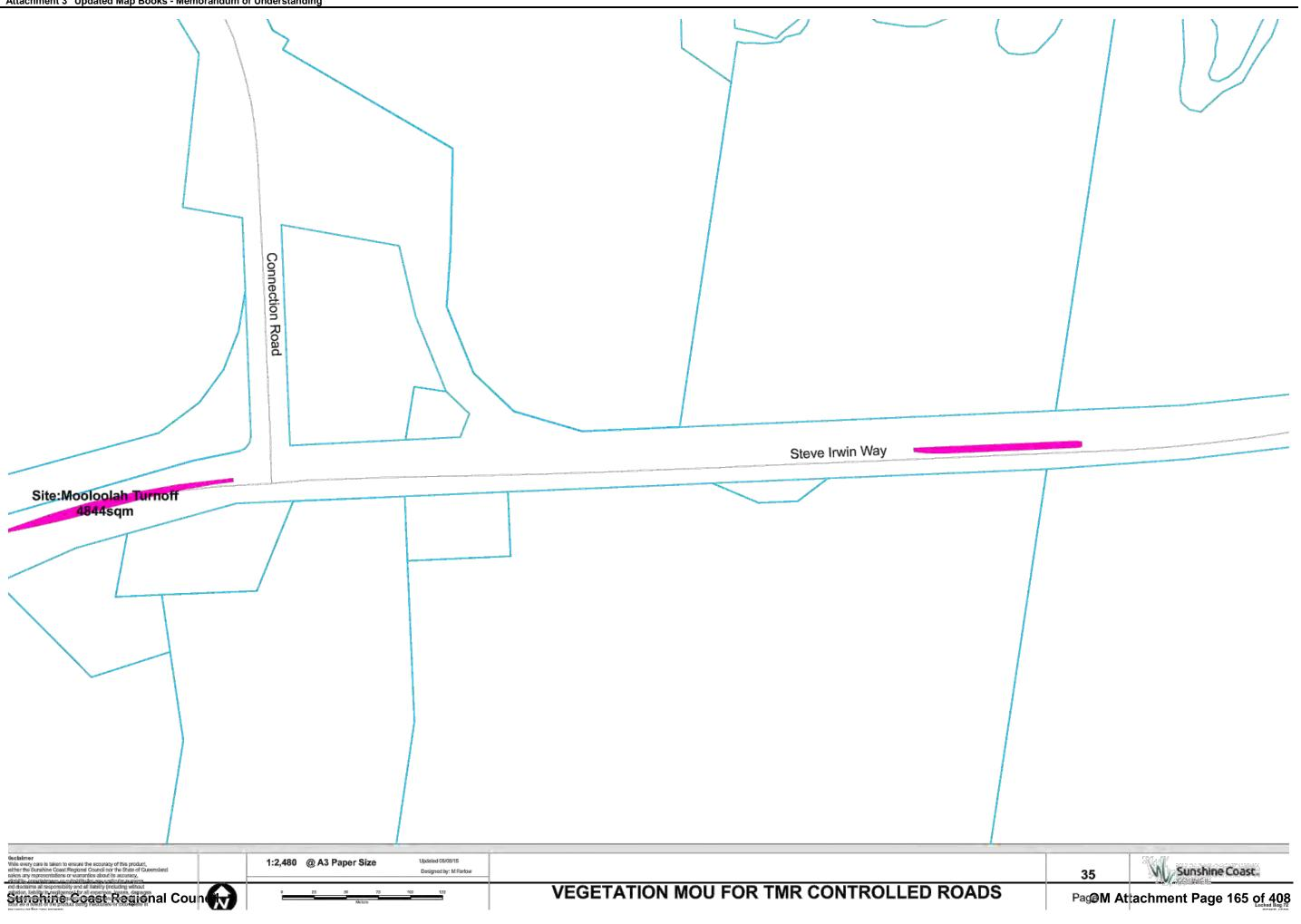


125

VEGETATION MOU FOR TMR CONTROLLED ROADS

34	Sunshine Coast

PageM Attachment Page 164 of 408



10 DECEMBER 2015

Site:Mooloolah Turnoff 4844sqm Steve Irwin Way Iscalarer Wile every care is taken to ensure the accuracy of this product, when the buschine Coast Regional Council nor the State of Counciland nakes any representations or warrandice should be accuracy, white the verselectaneous on construction recursors white the verselectaneous on construction recursors and docking a negoonability and all latitity (including without relation, latitity functions for all ensuring including without relation, latitity functions for all ensuring the council of the second out as a related of the product being frequencies of model and the manuacy of exists of the product being frequencies of model and the second busces of related of the product being frequencies of model and the manuacy of the product being frequencies of model and the second of the second of the product being frequencies of model and the manuacy of the product being frequencies of model and the second of the product being frequencies of model and the second of the product being frequencies of model and the second of the product being frequencies of model and the second of the product being frequencies of model and the second of the product being frequencies of model and the second of the product being frequencies of model and the second of the product being frequencies of the product being frequencies of the second of the product being frequencies of the product being frequencies of the second of the product being frequencies of the product being frequencies of the second of the product being frequencies of the product being frequencies of the second of the product being frequencies of the product being frequencies of the second of the product being frequencies of the product being frequencies of the second of the product being frequencies of the product being 1:2,480 @ A3 Paper Size Updated 05/08/15 Designed by: M Farlow **VEGETATION MOU FOR TMR CONTROLLED ROADS**

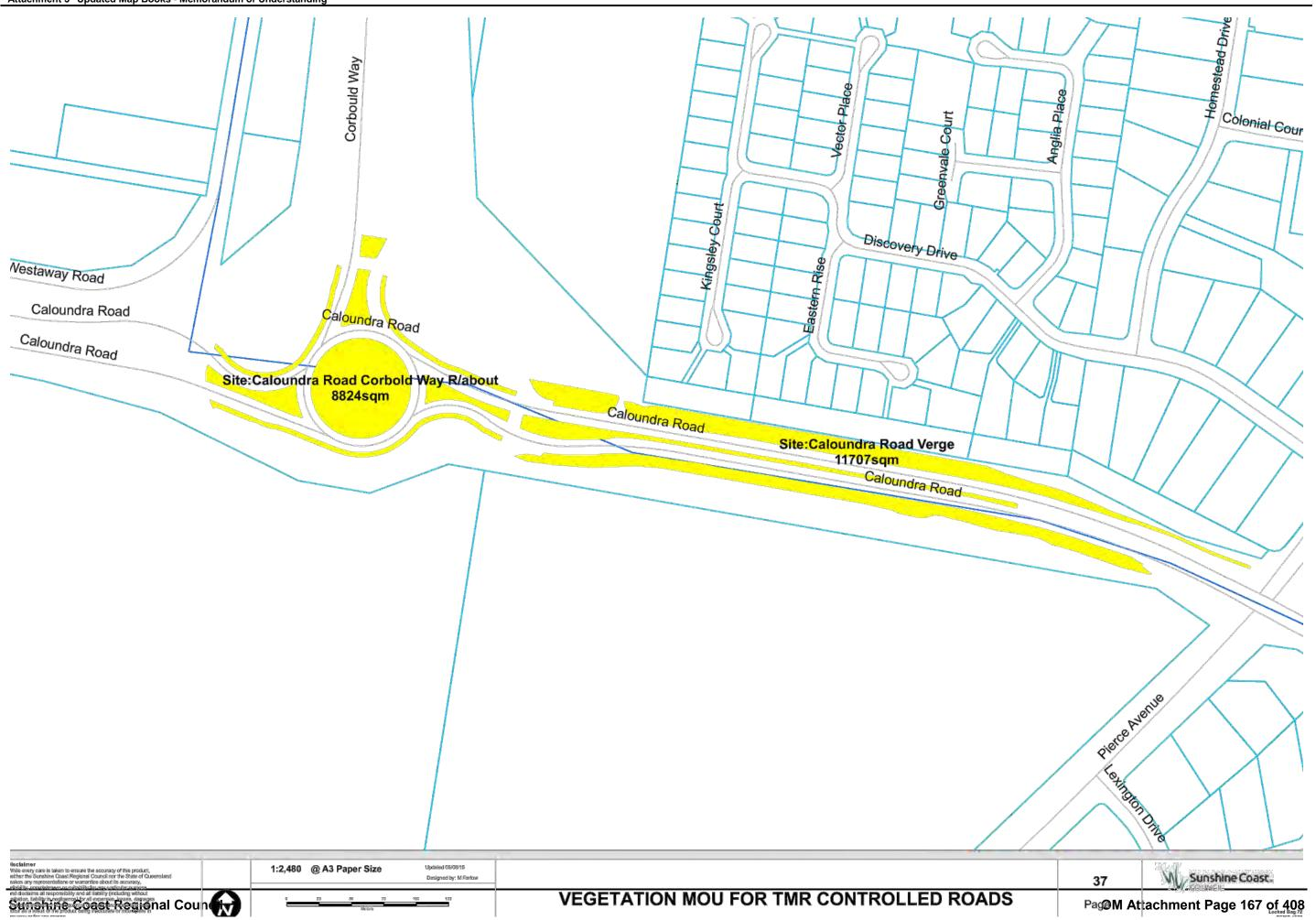




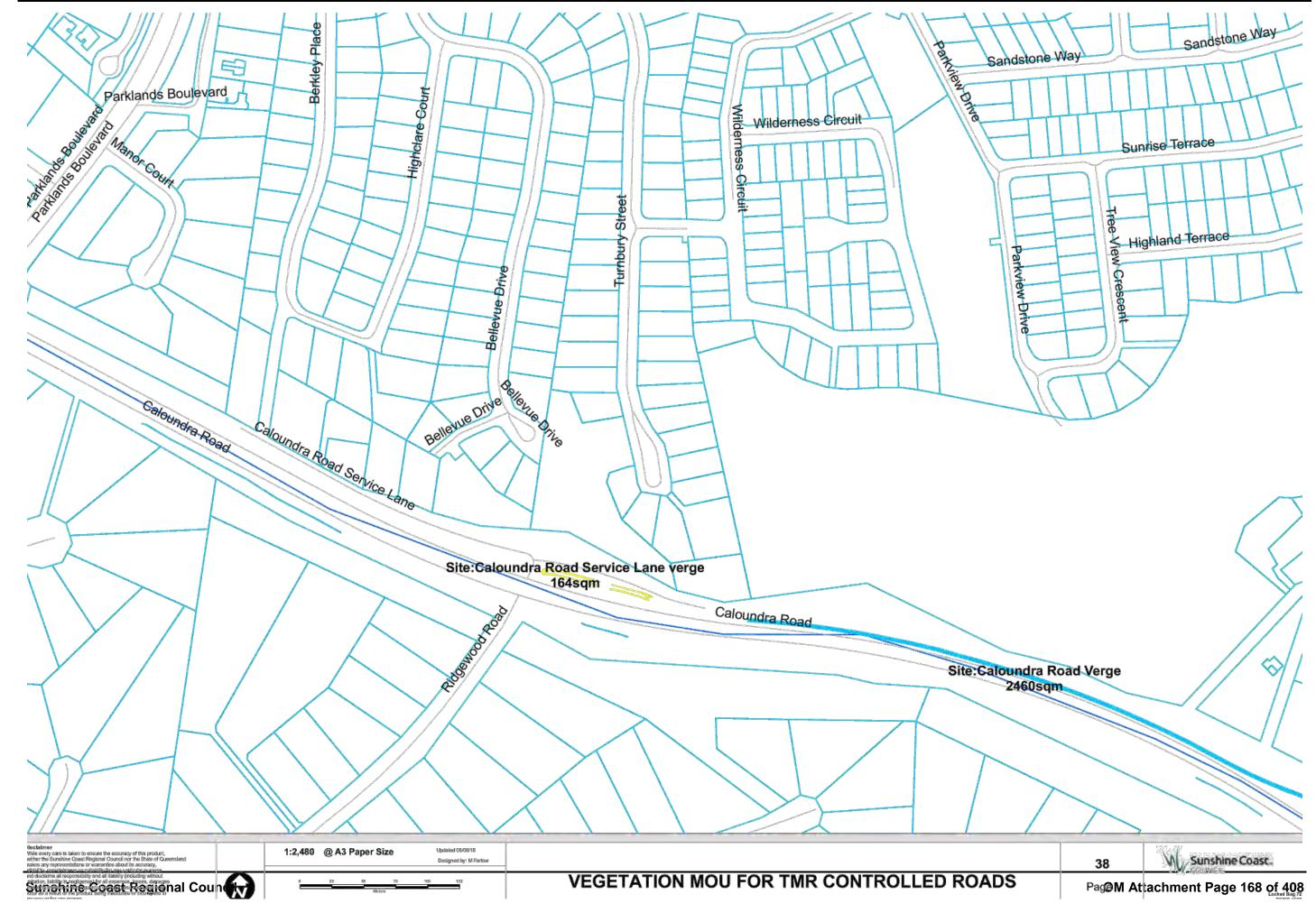
PageM Attachment Page 166 of 408

ORDINARY MEETING Item 8.4.1 Extension of Memorandum of Understanding for Vegetation Management on State Controlled Roads

Attachment 3 Updated Map Books - Memorandum of Understanding



Attachment 3 Updated Map Books - Memorandum of Understanding



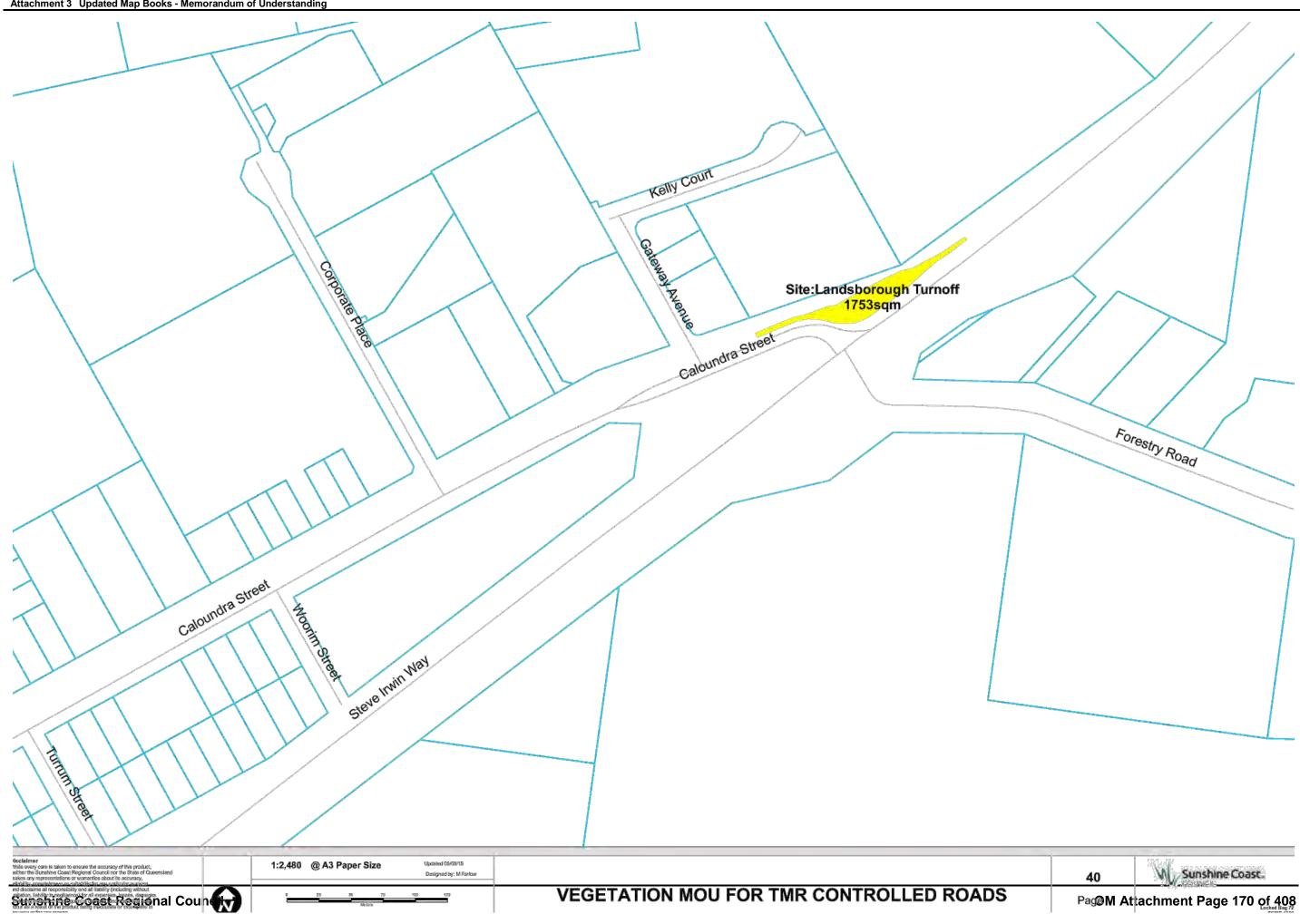
10 DECEMBER 2015

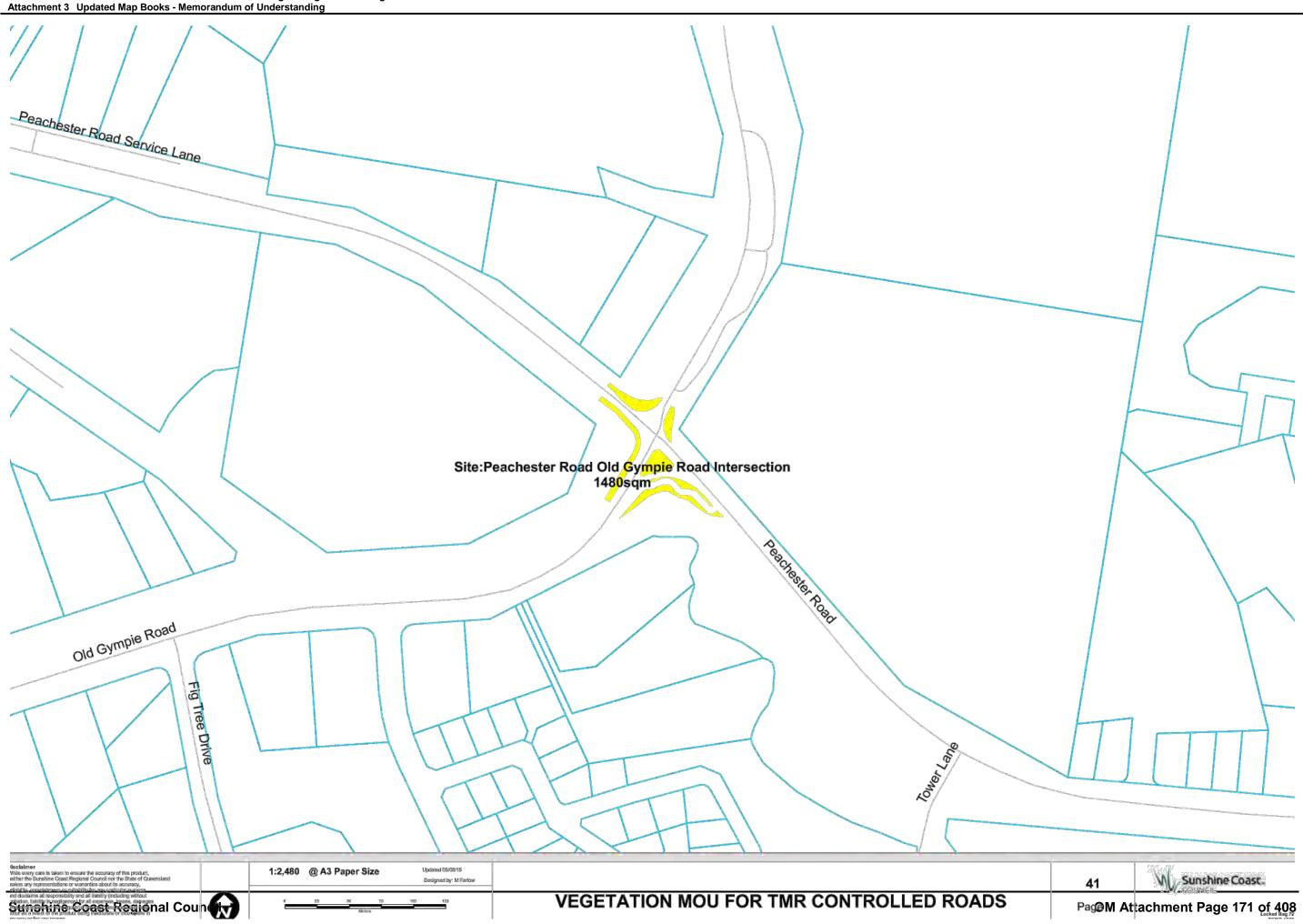
ORDINARY MEETING Item 8.4.1 Extension of Memorandum of Understanding for Vegetation Management on State Controlled Roads Attachment 3 Updated Map Books - Memorandum of Understanding

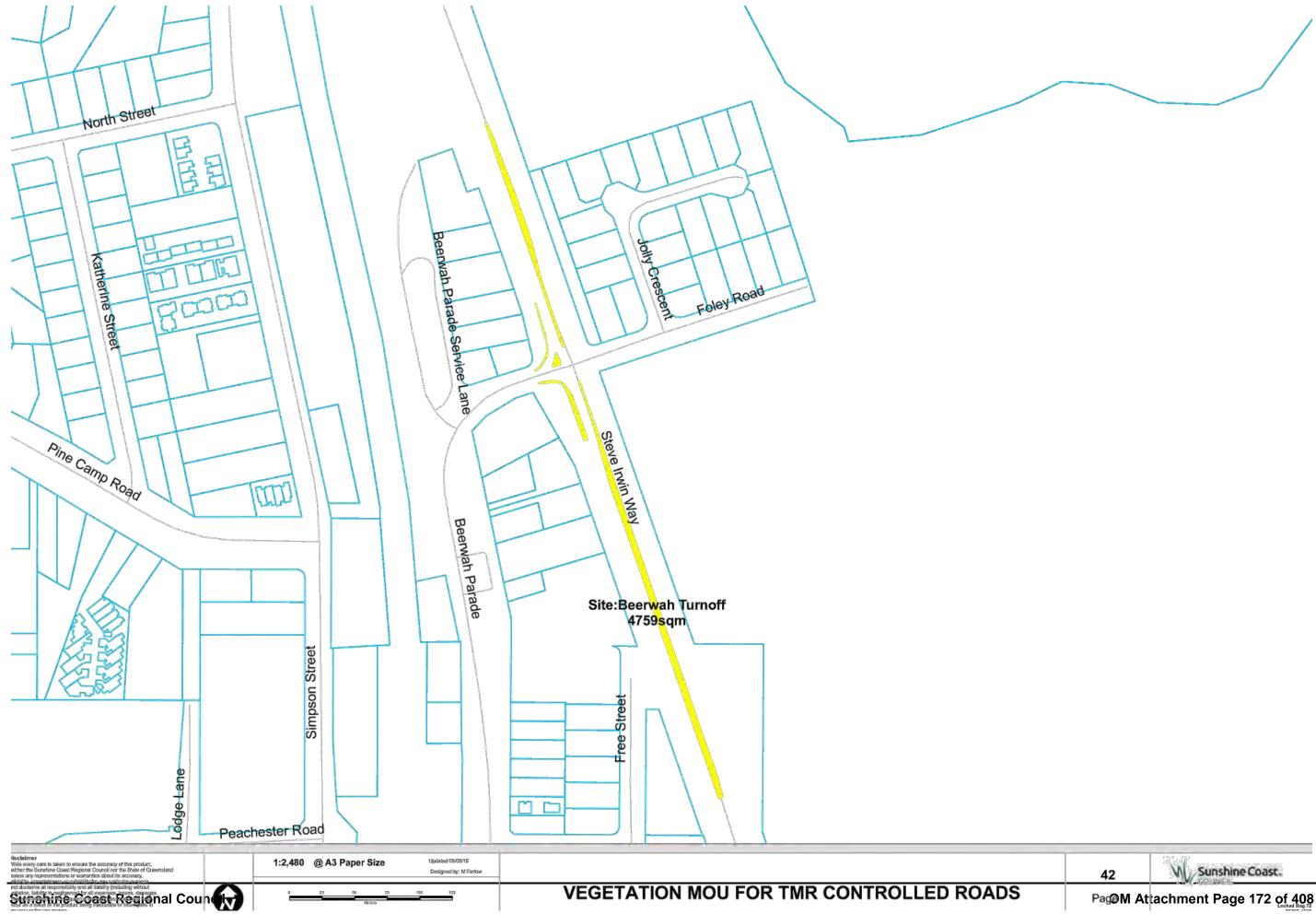
Sugar Bag Road Jason Place **Dunk-Place** ite:Caloundra Road Verge 2460sqm Hotspur Crescent Mark Road West St Helena Street Hinchinbrook Court Orpheus Court entre of the office off Court Fraser Court Curtis Snapper Street Caloundra Road Caloundra Road Old Caloundra Road Caloundra Road Iscalarer Wile every care is taken to ensure the socuracy of this product, where the Sunshine Coast Regional Council nor the Shale of Queensland makes any representations or waterariles about its accuracy, deals by recellations on a public biology, without manyons and doclams and negonisations of a statistic production without material in responsibility functions of the socuracy of the social social of the social of the social of the social of the social social of the social of the social of the social of the social social of the social box of a vest of the social of the social product social of the social of the box of a vest of the social of a vest of the social of a vest of the social of th 1:2,480 @ A3 Paper Size Updated 05/08/15 Designed by: M Farlow VEGETATION MOU FOR TMR CONTROLLED ROADS

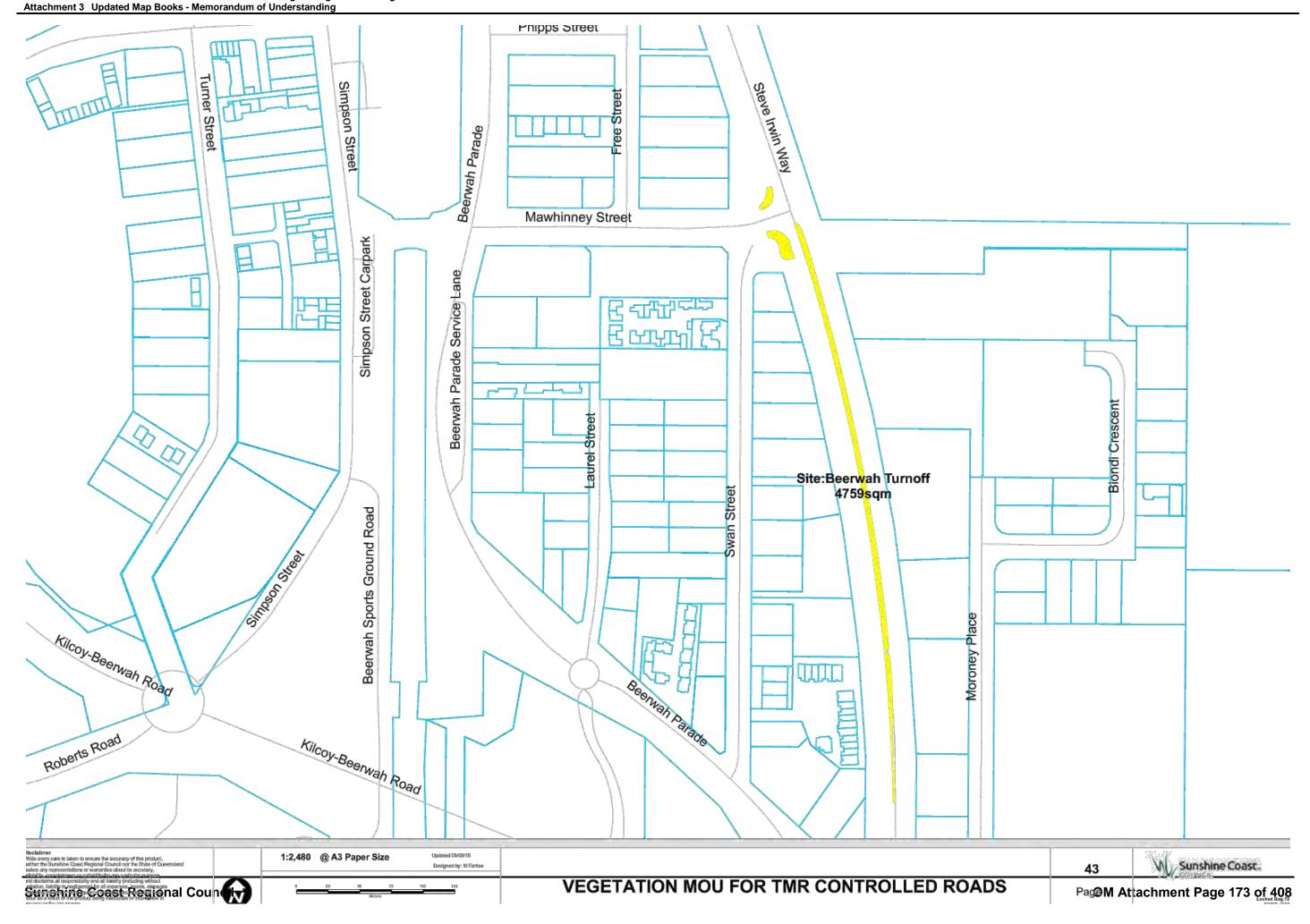


Attachment 3 Updated Map Books - Memorandum of Understanding

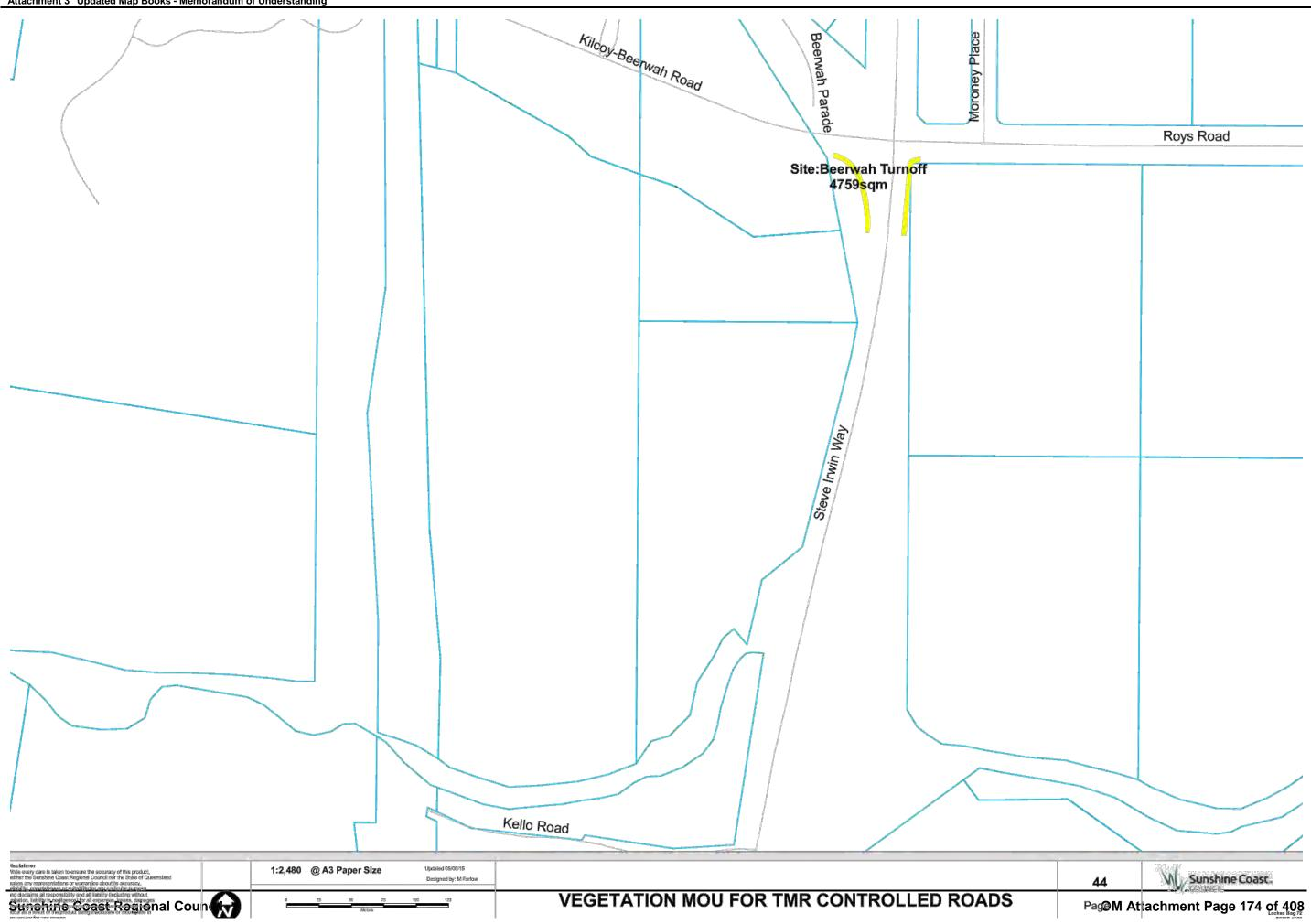




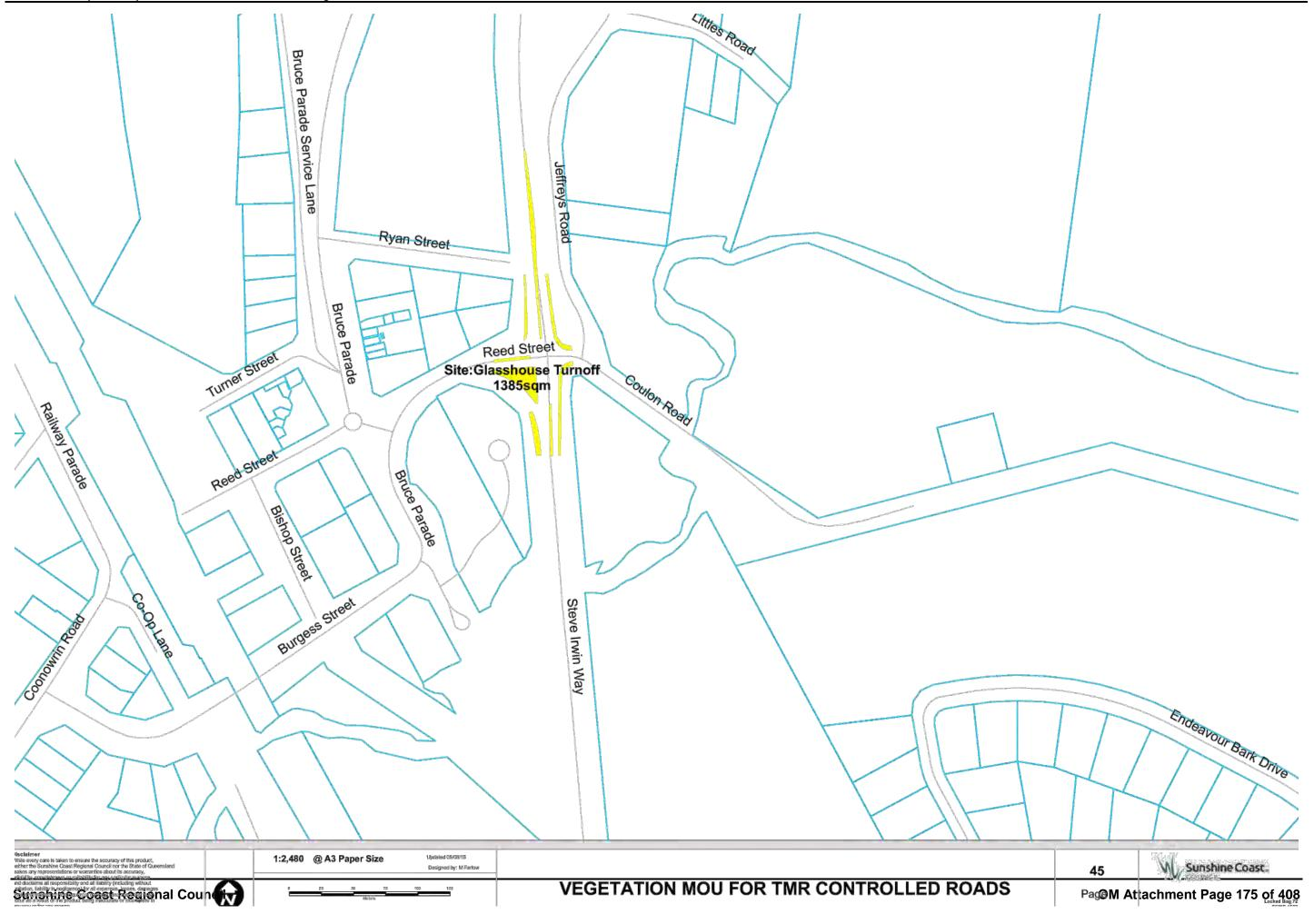




ORDINARY MEETING Item 8.4.1 Extension of Memorandum of Understanding for Vegetation Management on State Controlled Roads Attachment 3 Updated Map Books - Memorandum of Understanding



Attachment 3 Updated Map Books - Memorandum of Understanding



ORDINARY MEETING Item 8.4.1 Extension of Memorandum of Understanding for Vegetation Management on State Controlled Roads Attachment 3 Updated Map Books - Memorandum of Understanding

