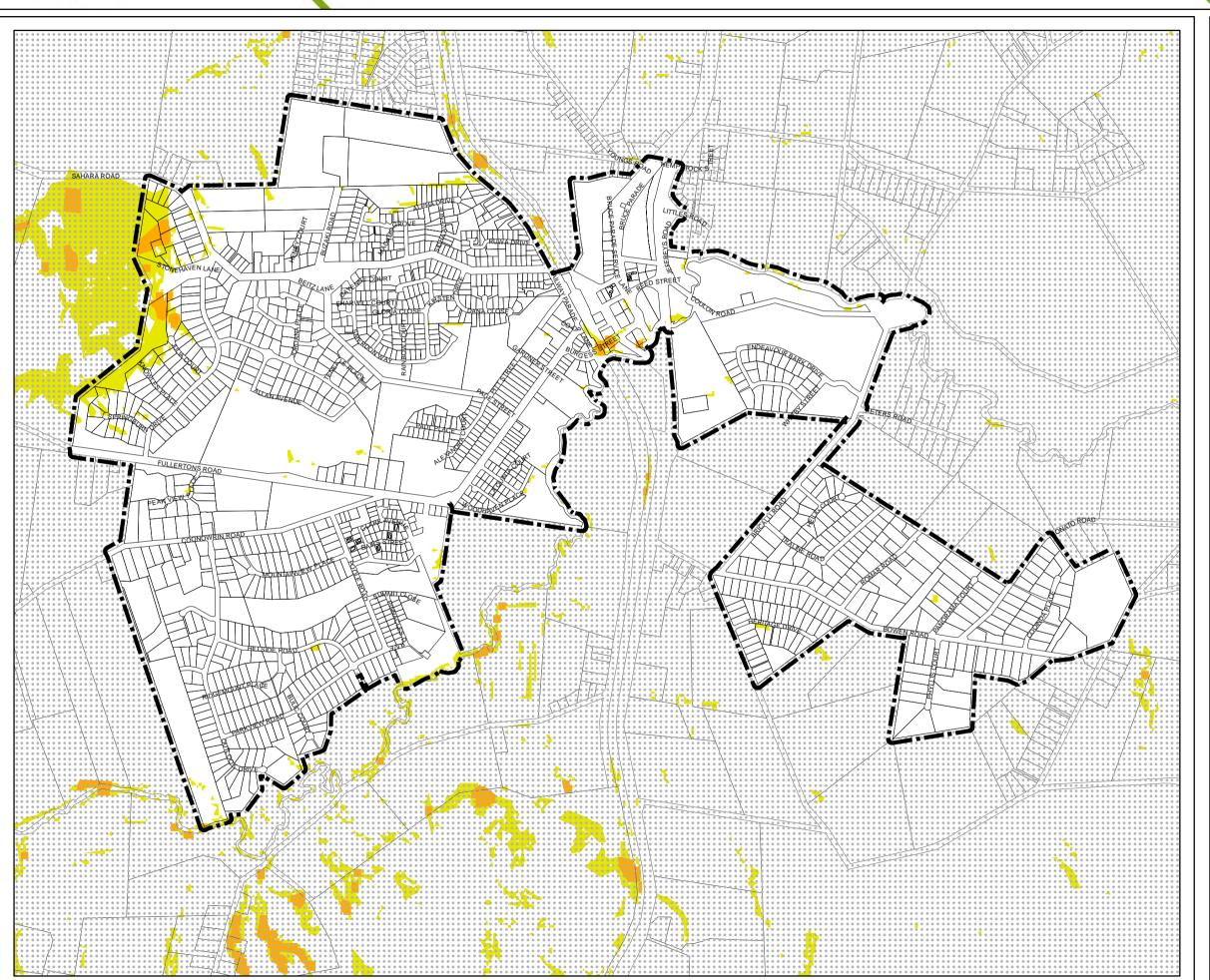


Sunshine Coast Planning Scheme 2014 **Glass House Mountains Local Plan Area**



Landslide Hazard and Steep Land Overlay Map (i) (Landslide)

Land Subject to Landslide Hazard and Steep Land Overlay

Landslide Hazard Area

High Hazard Area

Very High Hazard Area

Other Elements

Local Plan Area Boundary

Declared Master Planned Area (see Part 10 - Other Plans)

Waters which is the subject of the Kawana Waters Development Agreement (see Section 1.2 - Planning

Priority Development Area

(subject to the *Economic Development Act 2012*)

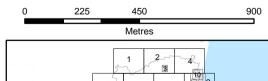
DCDB 6 March 2019 © State Government

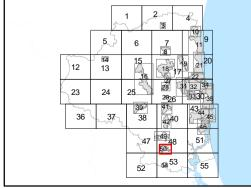
Note — Overlays provide a trigger for consideration of an overlay issue to be verified by further on-site investigations.

Disclaimer

While every care is taken to ensure the accuracy of this product, neither the Sunshine Coast Regional Council nor the State of Queensland makes any representations or warranties about its accuracy, reliability, completeness or suitability for any particular purpose and disclaims all responsibility and all liability (including without limitation, liability in negligence) for all expenses, losses, damages (including indirect or consequential damage) and costs that may occur as a result of the arradict being inaccurate or incomplete in any way or for any reason.

Approx Scale @ A3 1:14,852





Overlay Map OVM50J(i)