

## Regional Infrastructure Overlay Map

Land Subject to Regional Infrastructure Overlay

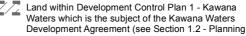
- Gas Pipeline Corridor and Buffer
  - High Voltage Electricity Line and Buffer (Electricity Distribution)
- High Voltage Electricity Line and Buffer (Electricity Transmission) .....
- Water Supply Pipeline and Buffer
- Wastewater Treatment Plant and Buffer
- Major Road Corridor and Buffer (Note 1)
  - Railway Corridor and Buffer
  - Dedicated Transit Corridor and Buffer

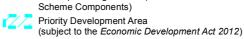
## **Other Elements**





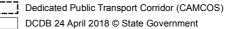












## Note 1 : The Major Road Corridor and Buffer layer incorporates designated Transport Noise Corridors for the purposes of the *Building Act* 1975.


Disclaimer While every care is taken to ensure the accuracy of this product, neither the Sunshine Coast Regional Council nor the State of Queensland makes any representations or warranties about its accuracy, reliability, completeness or suitability for any particular purpose and disclaims all responsibility and all liability (including without limitation, liability in negligence) for all expenses, losses, damages (including indirect or consequential damage) and costs that may occur as a result of the product being inaccurate or incomplete in any way or for any reason.

© Crown and Council Copyright Reserved 2018

Geocentric Datum of Australia 1994 (GDA94)







Path: W.ICommon/GeoiProjects/130101\_SunshinecoastPlanningScheme2014/Queue\_Version/SCPS2014\_A13R2/Maps/Schedule2te\_OverlayMaps/SCC\_PS\_OVK\_LPA\_Portrait\_20161101.mxd

 $\square$ 

Amended 14 May 2018 Sunshine Coast Planning Scheme 2014