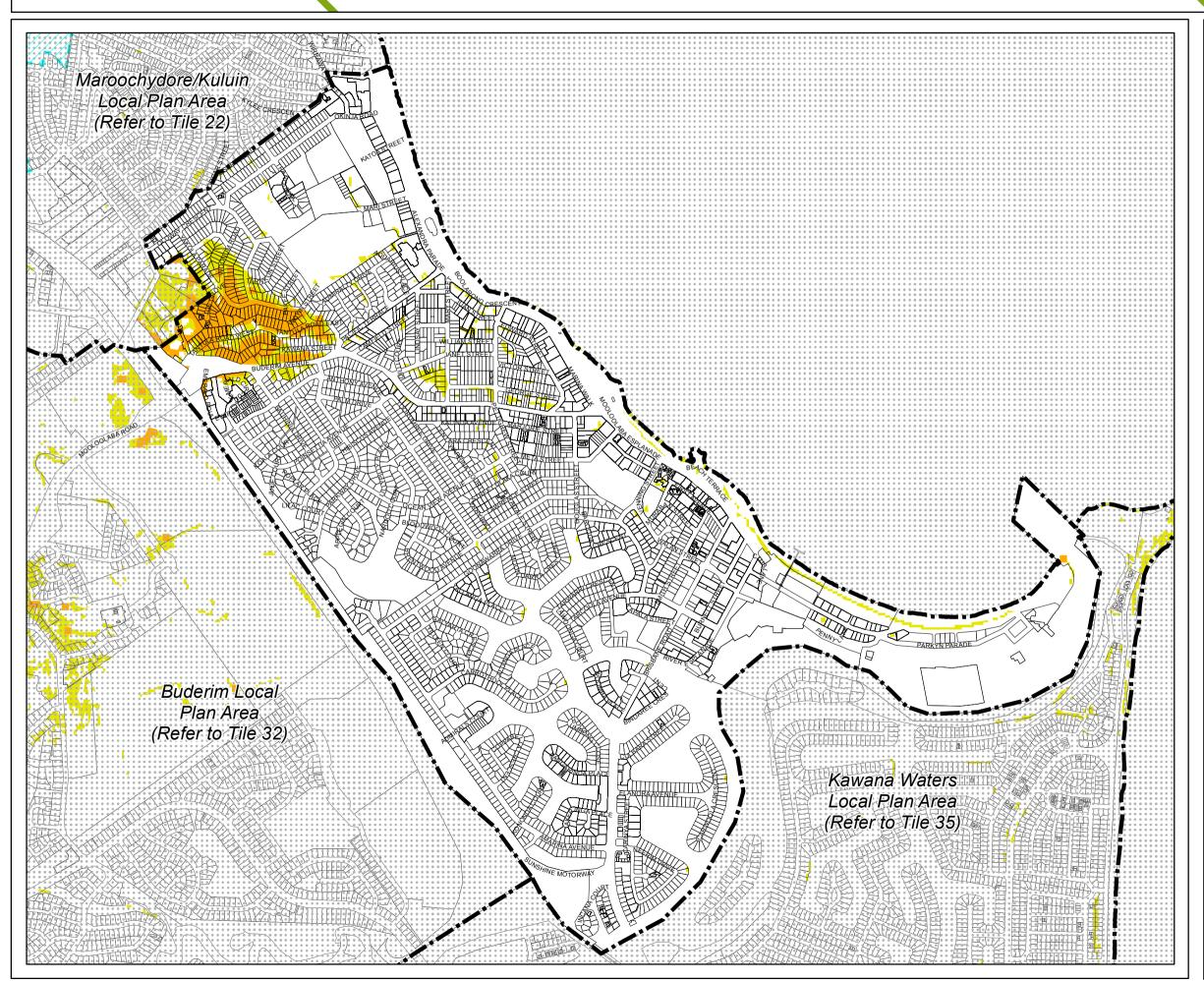


## Sunshine Coast Planning Scheme 2014 Mooloolaba/Alexandra Headland Local Plan Area

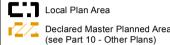


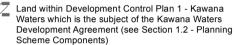
## Landslide Hazard and Steep Land Overlay Map (i) (Landslide)

Land Subject to Landslide Hazard and Steep Land Overlay









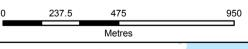
Priority Development Area (subject to the Economic Development Act 2012)

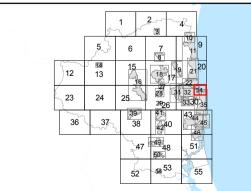
DCDB 21 May 2018 © State Government

Note — Overlays provide a trigger for consideration of an overlay issue to be verified by further on-site investigations.

Disclaimer
While every care is taken to ensure the accuracy of this product, neither the Sunshine Coast Regional Council nor the State of Queensland makes any representations or warranties about its accuracy, reliability, completeness or suitability for any particular purpose and disclaims all responsibility and all liability (including without limitation, liability in

Approx Scale @ A3 1:15,519





Overlay Map OVM34J(i)