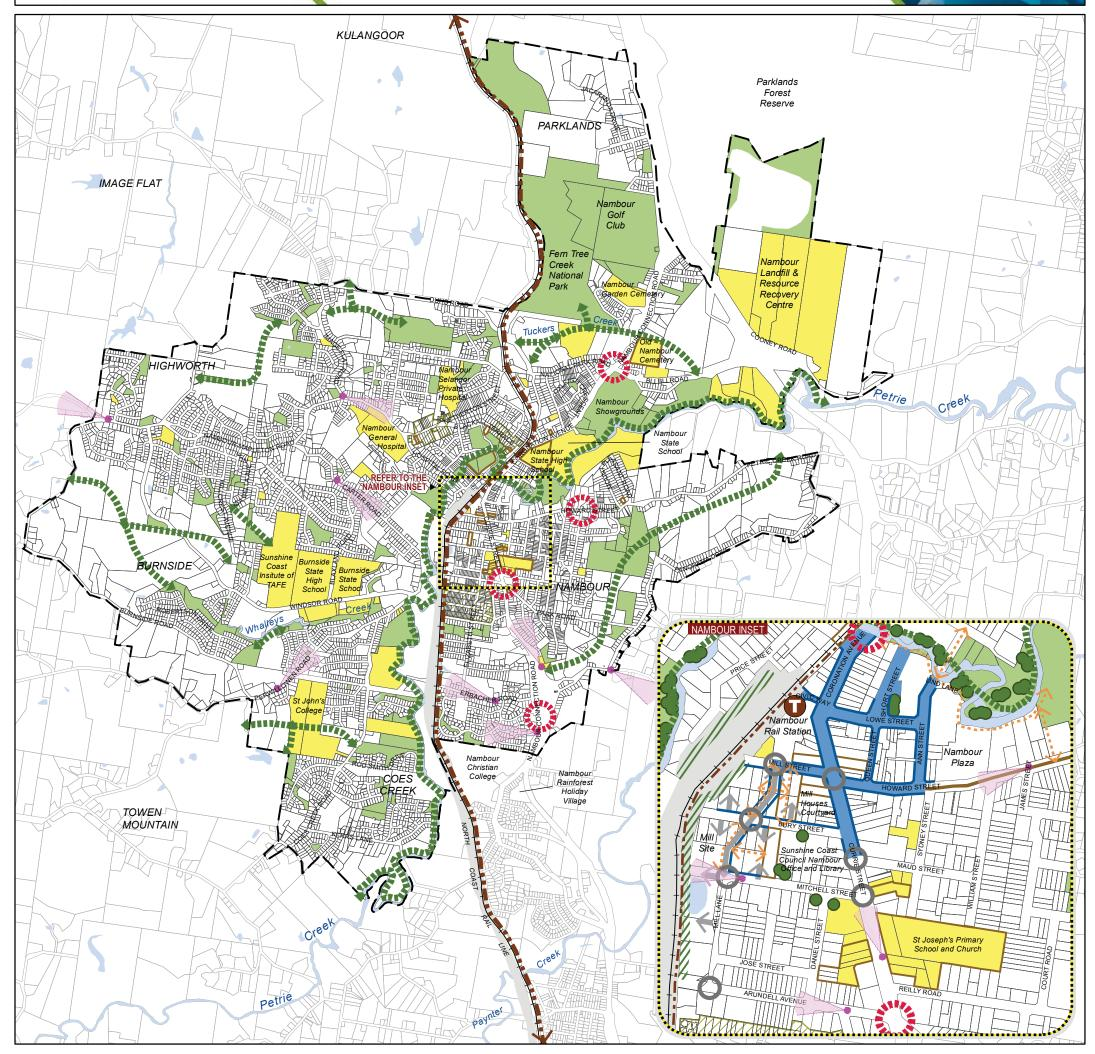


Sunshine Coast Planning Scheme 2014





LEGEND



Local Plan Area Boundary WaterwayNote 1

Primary Active Street Frontage

Primary Streetscape Treatment Area



Local Ecological Linkage



Greenspace^{Note 1}



Community Activity/Facility^{Note 1}



Character Vegetation ////// Landscape Buffer



Gateway/Entry Point



Heritage PlaceNote 2



Page 7-236

Neighbourhood Character Area^{Note 2}



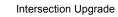
Through Block Pedestrian/Cycle Linkage Dedicated Public Transport Corridor è ←…

Transit Hub

O

Ο

Indicative Road Linkage/Access Point



Proposed Rail Corridor Upgrade

Note 1: For contextual purposes only. Note 2: Refer to Heritage and Character Overlay maps in Schedule 2 (Mapping)



Disclaimer While every care is taken to ensure the accuracy of this product, neither the Sunshine Coast Regional Council nor the State of Queensland makes any representations or warrankies about its accuracy, reliability, completeness or suitability for any particular purpose and disclaims all responsibility and all liability (including without limitation, liability in negligence) for all expenses, losses, damages (including indirect or consequential damage) and costs that may occur as a result of the product being inaccurate or incomplete in any way or or any reason.

© Crown and Council Copyright Reserved 2014 Geocentric Datum of Australia 1994 (GDA94)

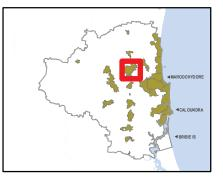


Figure 7.2.22A (Nambour Local Plan Elements)

Path: W:\Common\Geo\Projects\130101_SunshinecoastPlanningScheme2014\Maps\Part7\7_2_22A_SCC_PS_LPE_Nambour_20140220.mxd