

Palmview Master Planned Area Flood Prone Land

Boundaries

Palmview Master Planned Area Boundary

DCDB 29 March 2016 © State Government

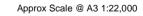
Land inundated by the defined flood event which is not suitable to be filled for inclusion as land for

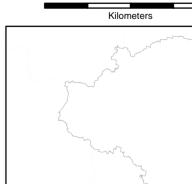
Land inundated by the defined flood event which is suitable to be filled for inclusion as land for urban

Disclaimer

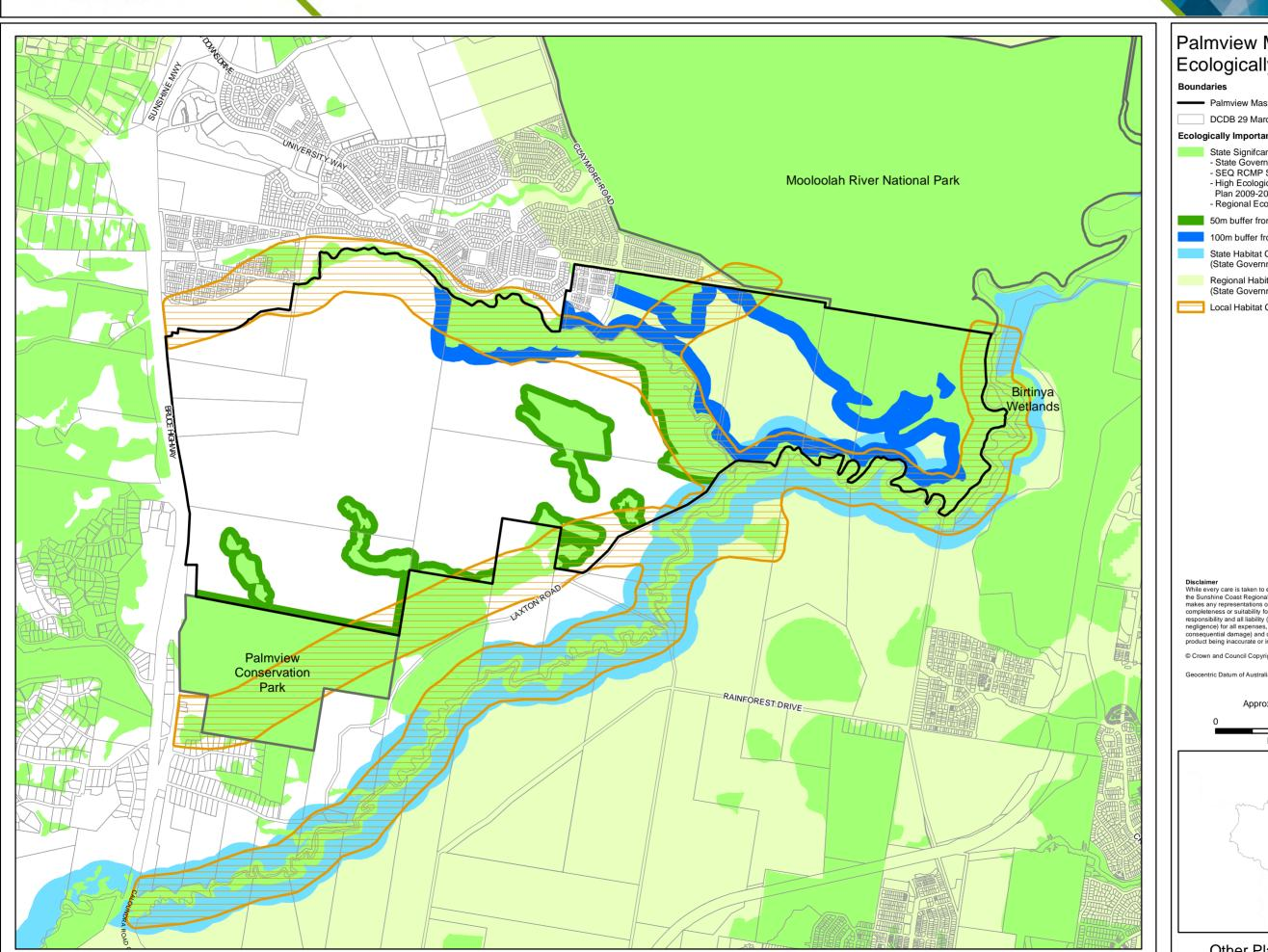
While every care is taken to ensure the accuracy of this product, neither the Sunshine Coast Regional Council nor the State of Queensland makes any representations or warranties about its accuracy, reliability, completeness or suitability for any particular purpose and disclaims all responsibility and all liability (including without limitation, liability in negligence) for all expenses, losses, damages (including indirect or consequential damage) and costs that may occur as a result of the product being inaccurate or incomplete in any way or for any reason.

© Crown and Council Copyright Reserved 2016







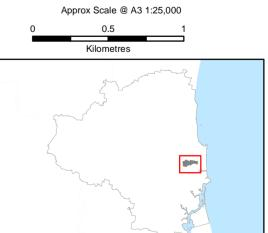


Palmview Master Planned Area Ecologically Important Areas Palmview Master Planned Area Boundary DCDB 29 March 2016 © State Government **Ecologically Important Areas** State Signifcant Vegetation - State Government referrable wetlands - SEQ RCMP Significant Wetlands - High Ecological Significance SEQ Regional Plan 2009-2031 - Regional Ecosystems Ver 6.0 50m buffer from State significant vegetation 100m buffer from State significant vegetation State Habitat Corridors (State Government) Regional Habitat Corridors (State Government) Local Habitat Corridor

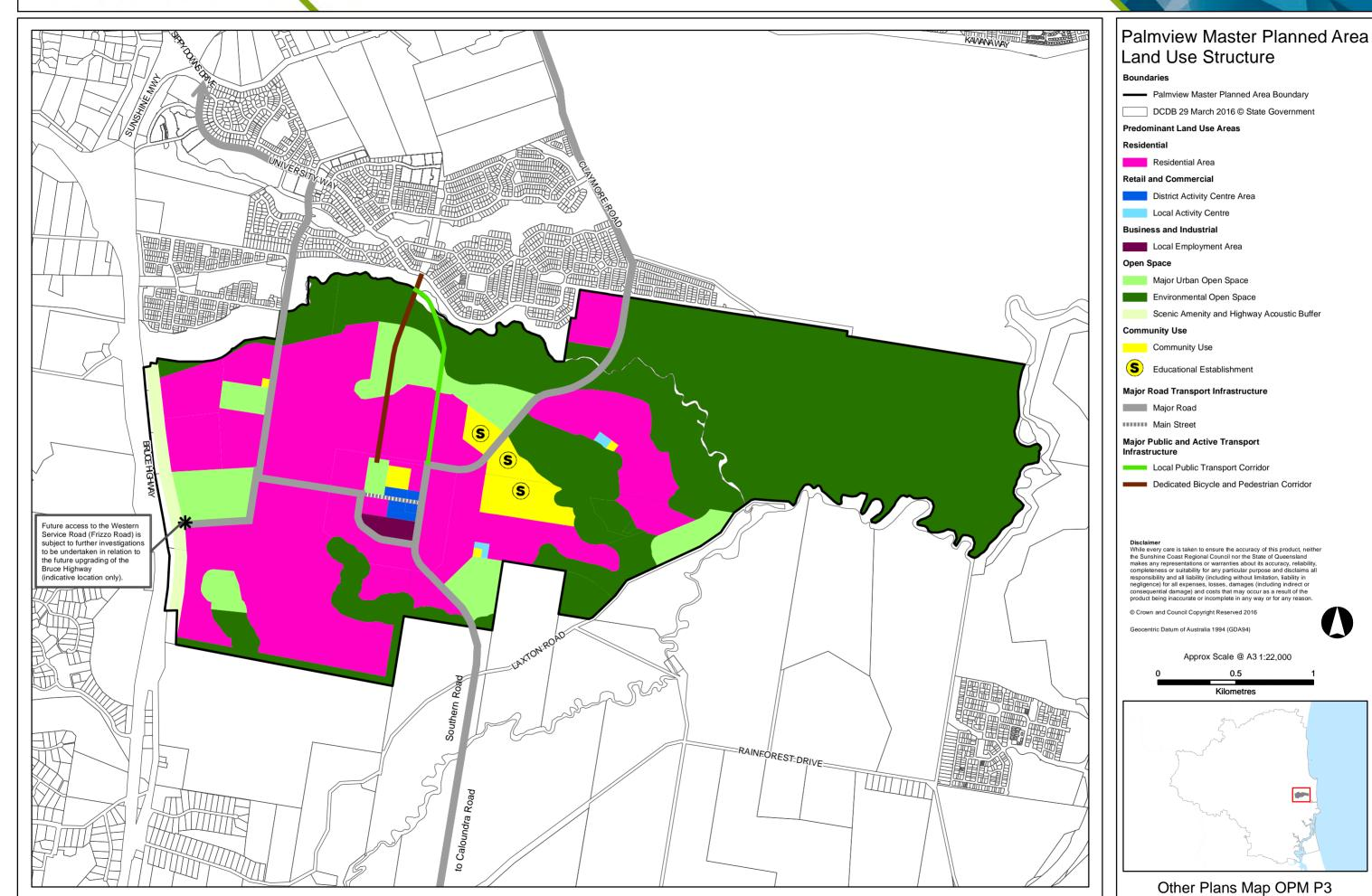
Disclaimer While every care is taken to ensure the accuracy of this product, neither the Sunshine Coast Regional Council nor the State of Queensland makes any representations or warranties about its accuracy, reliability, completeness or suitability for any particular purpose and disclaims all responsibility and all liability (including without limitation, liability in negligence) for all expenses, losses, damages (including indirect or consequential damage) and costs that may occur as a result of the product being inaccurate or incomplete in any way or for any reason.

© Crown and Council Copyright Reserved 2016

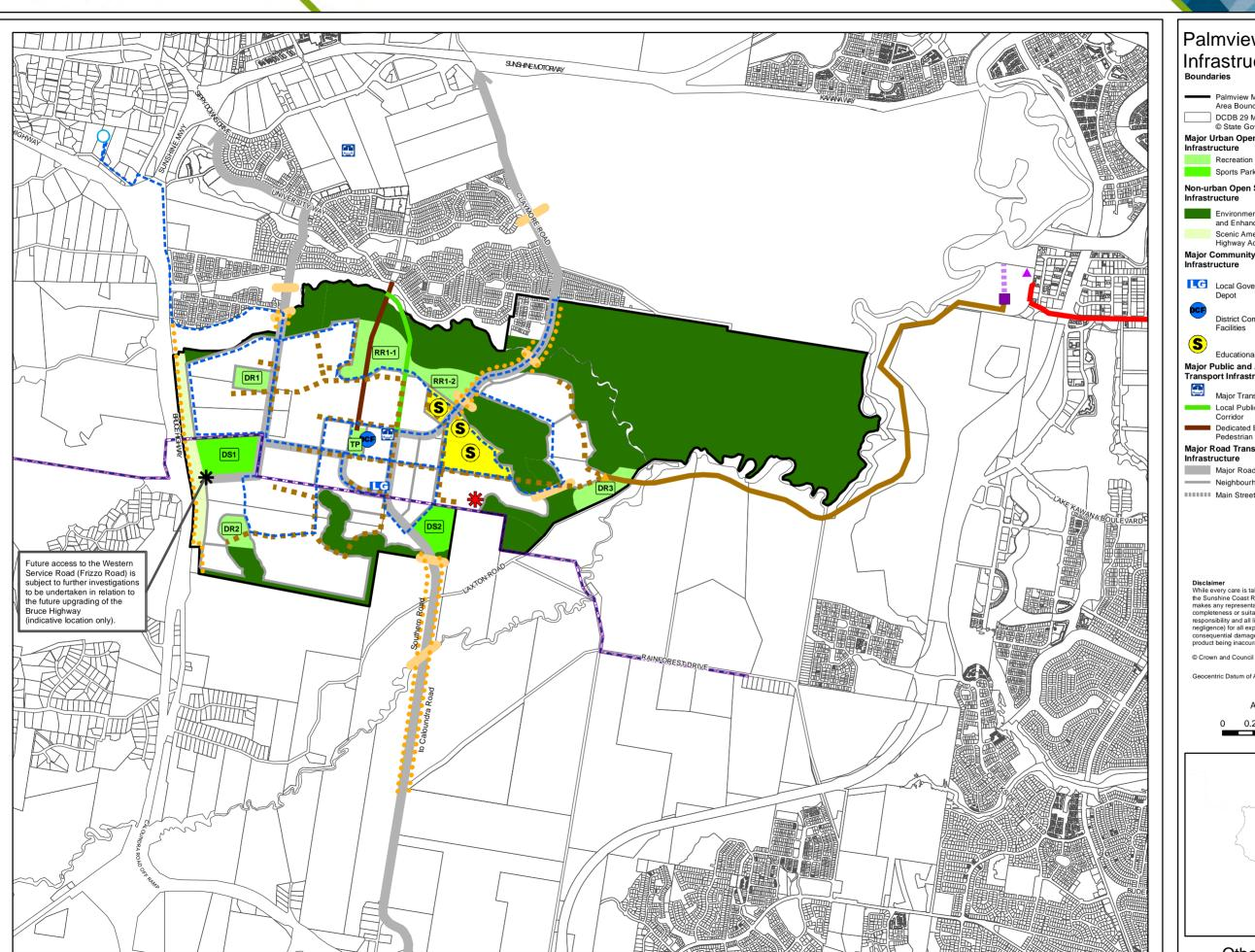
Geocentric Datum of Australia 1994 (GDA94)

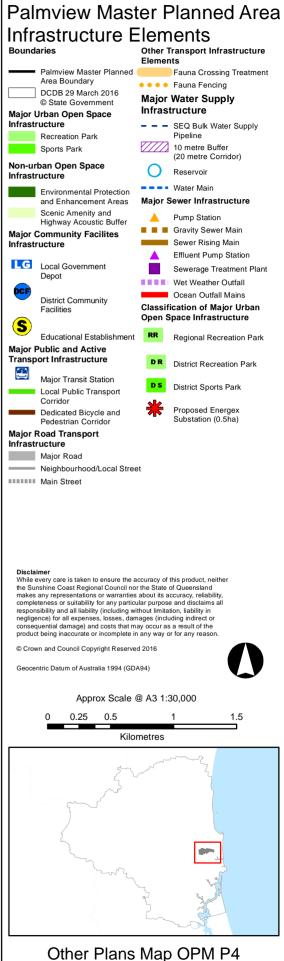




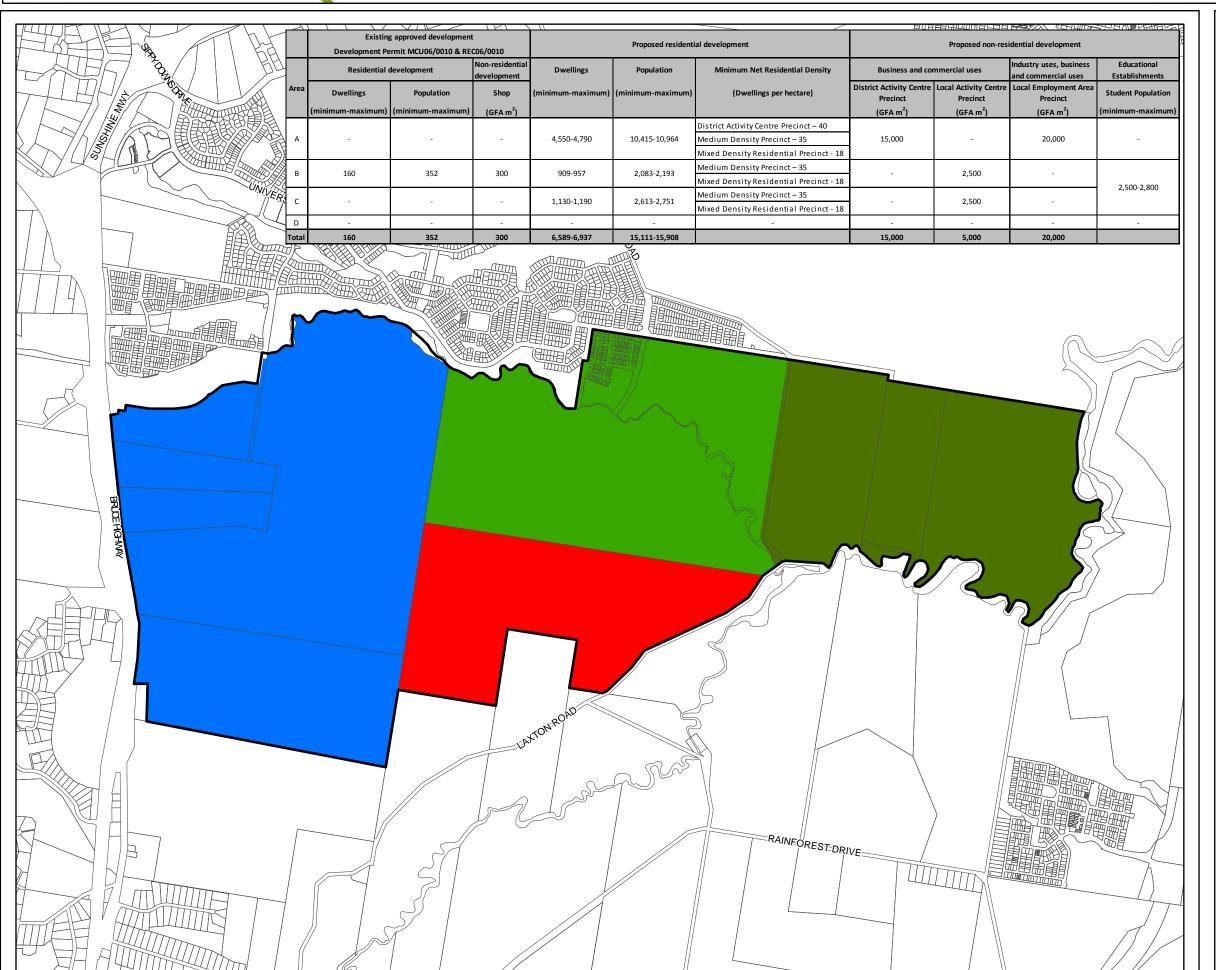


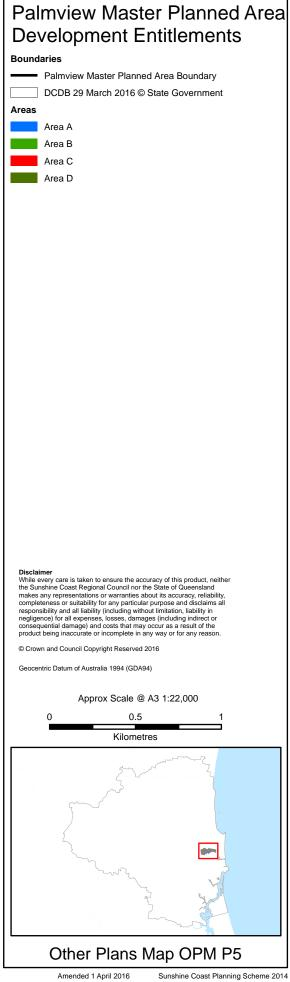




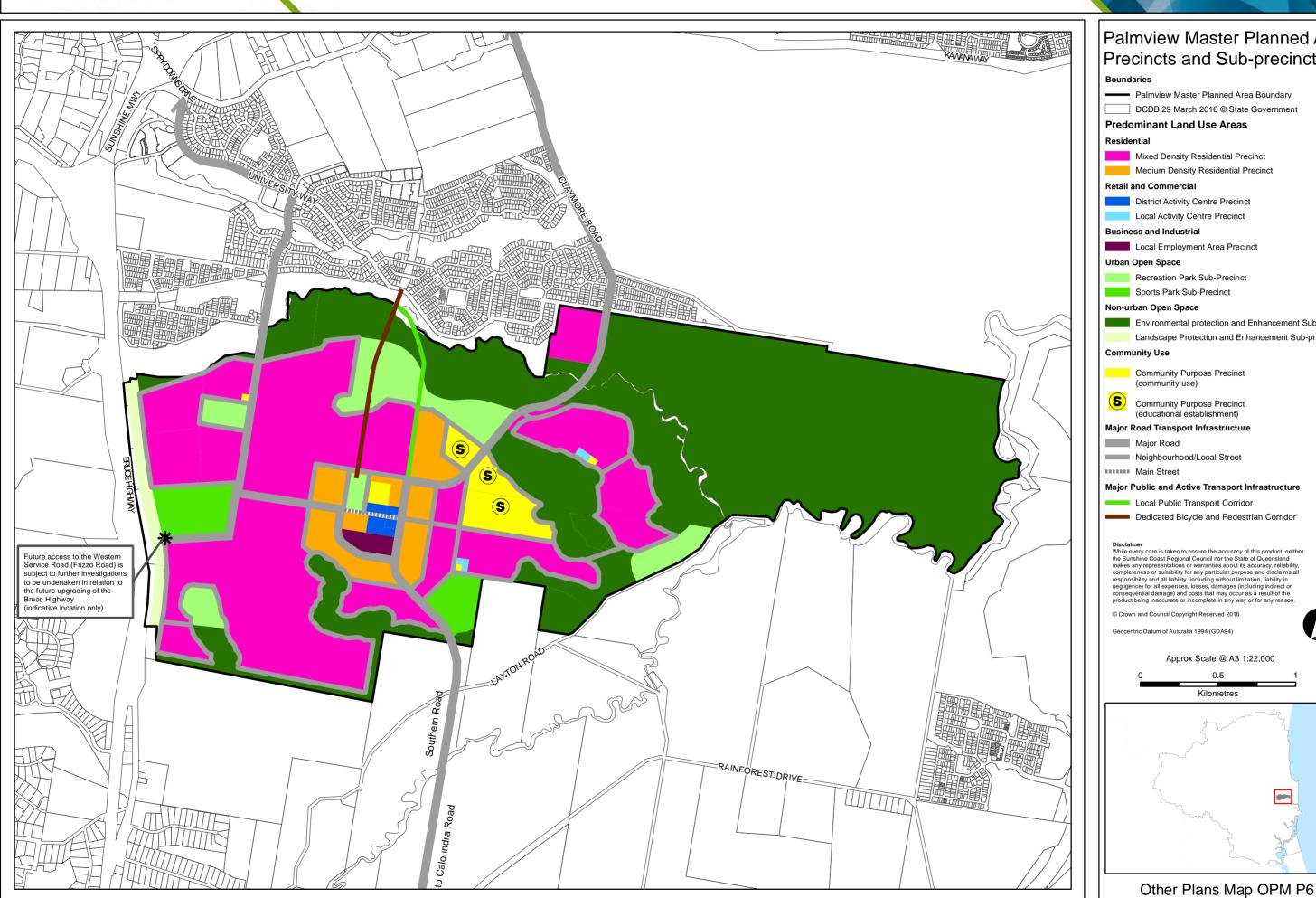




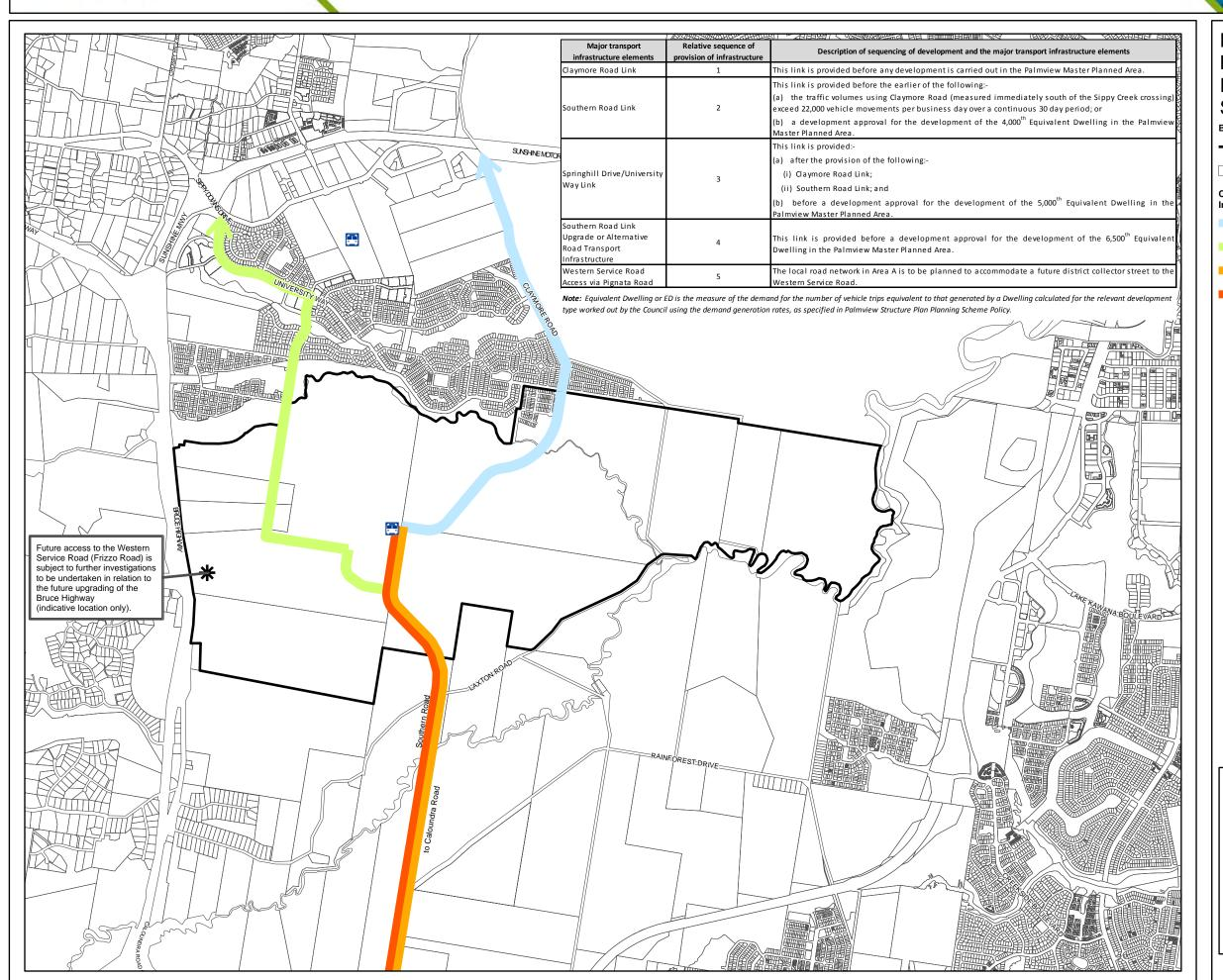


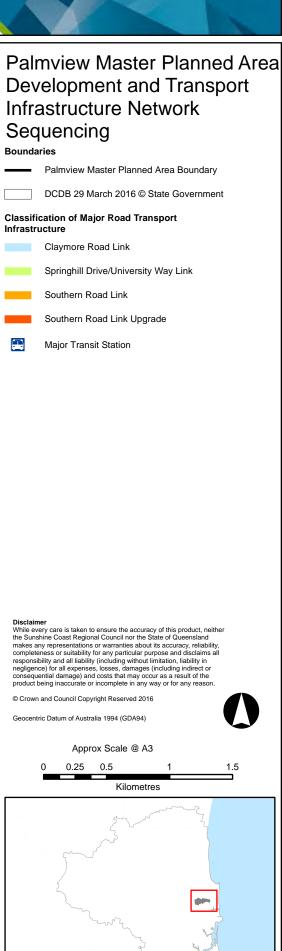




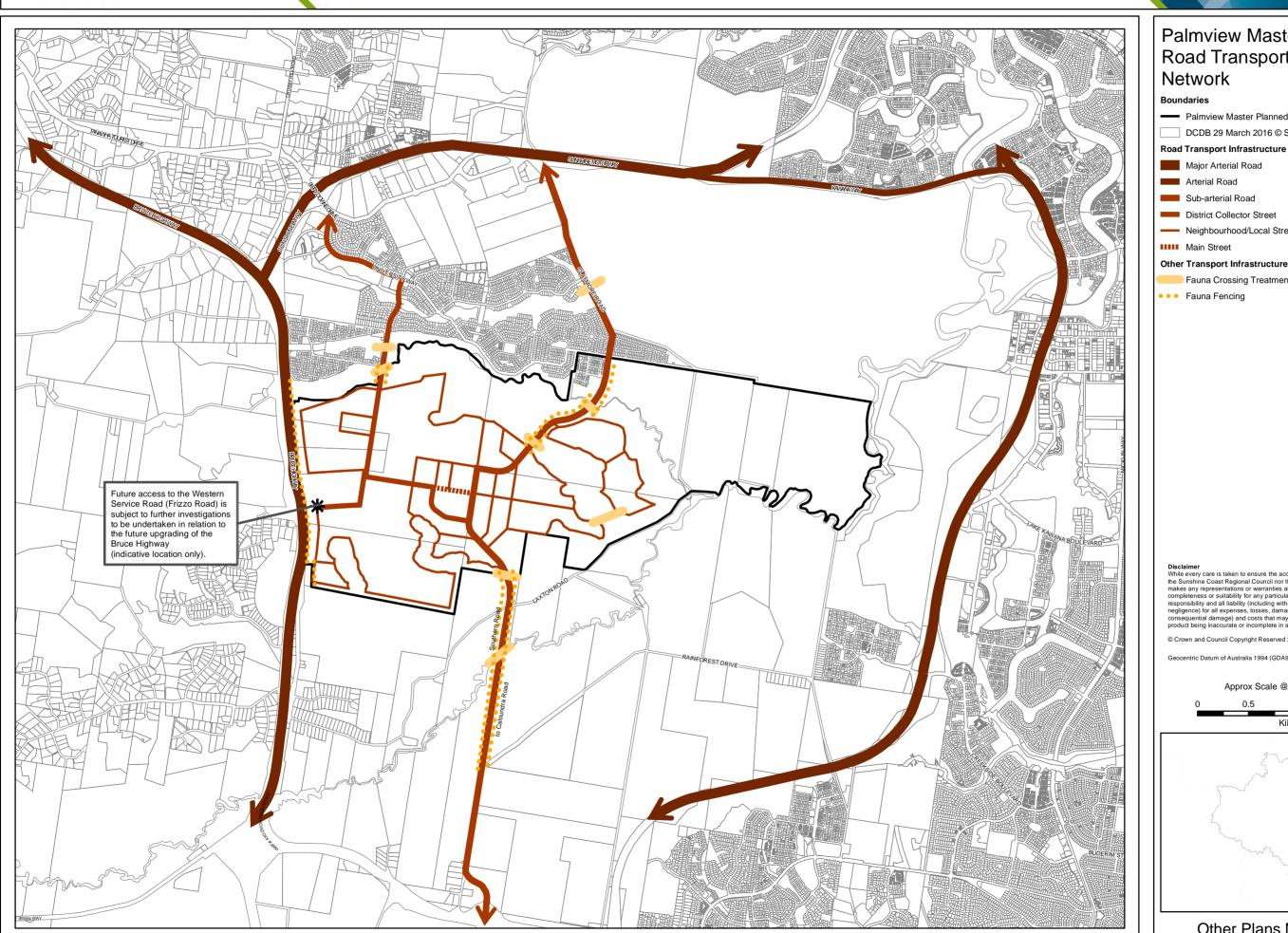












Palmview Master Planned Area Road Transport Infrastructure

Palmview Master Planned Area Boundary

DCDB 29 March 2016 © State Government

Neighbourhood/Local Street

Other Transport Infrastructure Elements

Fauna Crossing Treatment

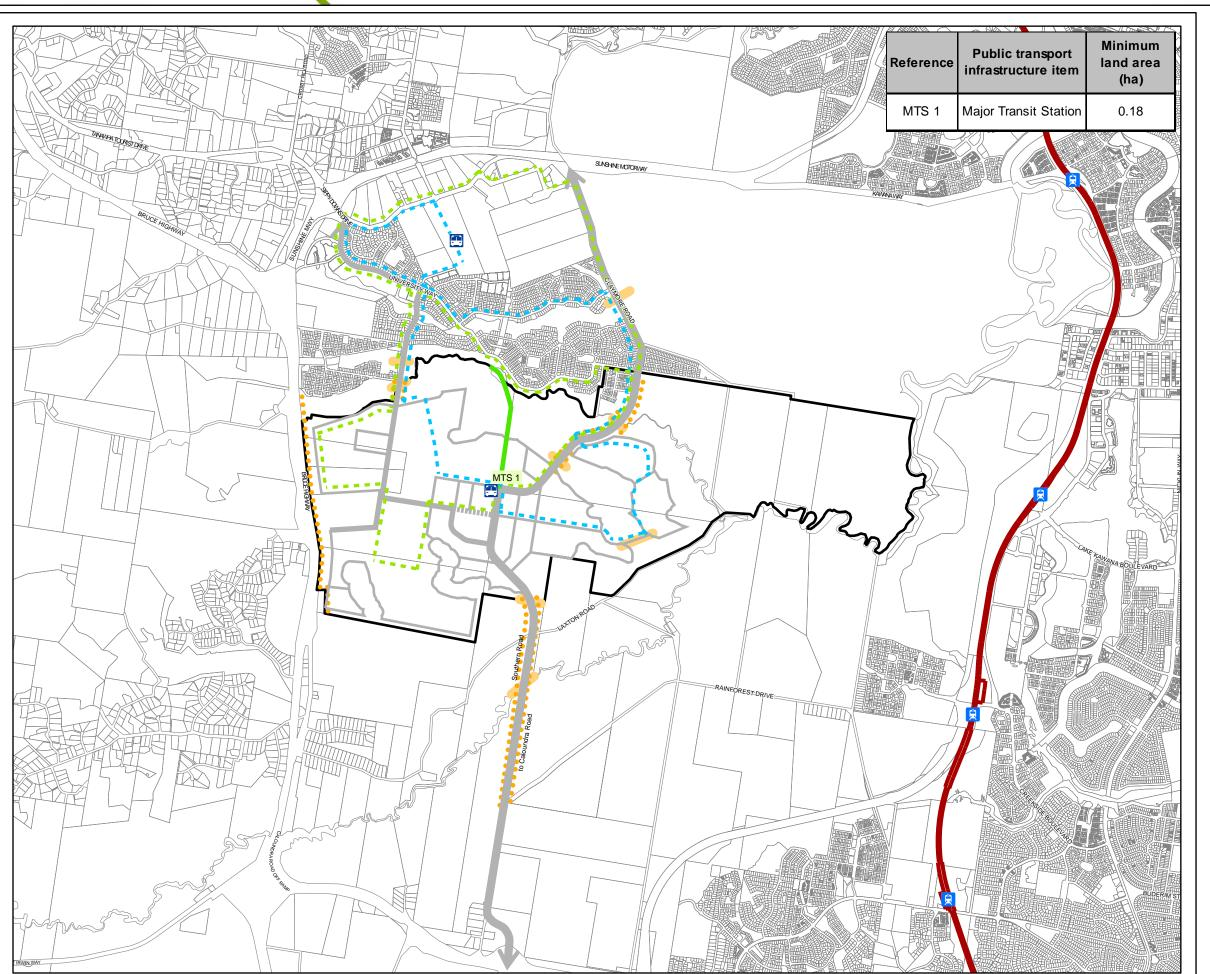
Disclaimer
While every care is taken to ensure the accuracy of this product, neither the Sunshine Coast Regional Council nor the State of Queensland makes any representations or warranties about its accuracy, reliability, completeness or suitability for any particular purpose and disclaims all responsibility and all liability (including without limitation, liability in negligence) for all expenses, losses, damages (including indirect or consequential damage) and costs that may occur as a result of the product being inaccurate or incomplete in any way or for any reason.

© Crown and Council Copyright Reserved 2016

Approx Scale @ A3 1:35,000

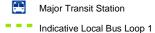






Palmview Master Planned Area Public Transport Infrastructure Network





Indicative Local Bus Loop 2 Local Public Transport Corridor

Transit Station and Interchange (CAMCOS)

Dedicated Transit Corridor (CAMCOS)

Major Road Transport Infrastructure Sub-arterial Road

District Collector Street

Neighbourhood/Local Street

Main Street

Other Transport Infrastructure Elements

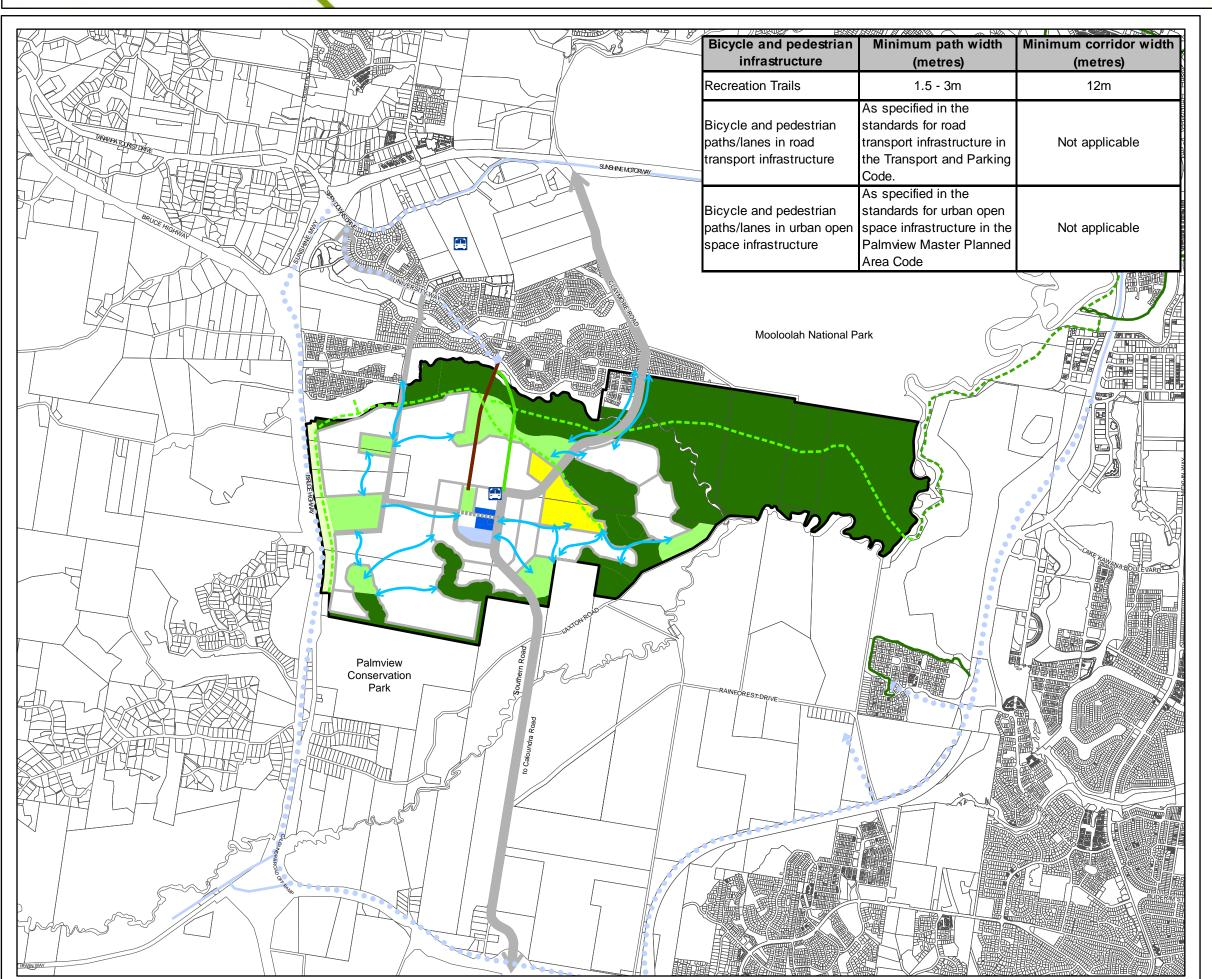
Fauna Crossing Treatment

• • • Fauna Fencing









Palmview Master Planned Area Bicycle and Pedestrian Infrastructure Network



Major Bicycle and Pedestrian Infrastructure

Major Bicycle and Pedestrian Paths / Lanes Linkages

Existing Recreation Trails

--- Future Recreation Trails

SEQ Principal Cycle Network

Existing Principal Route

Future Principal Route

Future Strategic Route **Major Road Transport Infrastructure**

Sub-arterial Road

District Collector Street

Neighbourhood/Local Street

Main Street

Major Public and Active Transport Infrastructure

Major Transit Station

Local Public Transport Corridor

Dedicated Bicycle and Pedestrian Corridor

Predominant Land Use Areas

Community Use (educational establishment)

District Activity Centre Area

Local Employment Area

Major Urban Open Space

Environmental Open Space

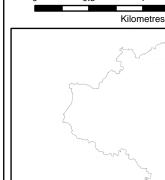
Scenic Amenity and Highway Acoustic Buffer

Disclaimer
While every care is taken to ensure the accuracy of this product, neither
the Sunshine Coast Regional Council nor the State of Queensland
makes any representations or warranties about its accuracy, reliability,
completeness or suitability for any particular purpose and disclaims all
responsibility and all liability (including without limitation, liability in negligence) for all expenses, losses, damages (including indirect or consequential damage) and costs that may occur as a result of the

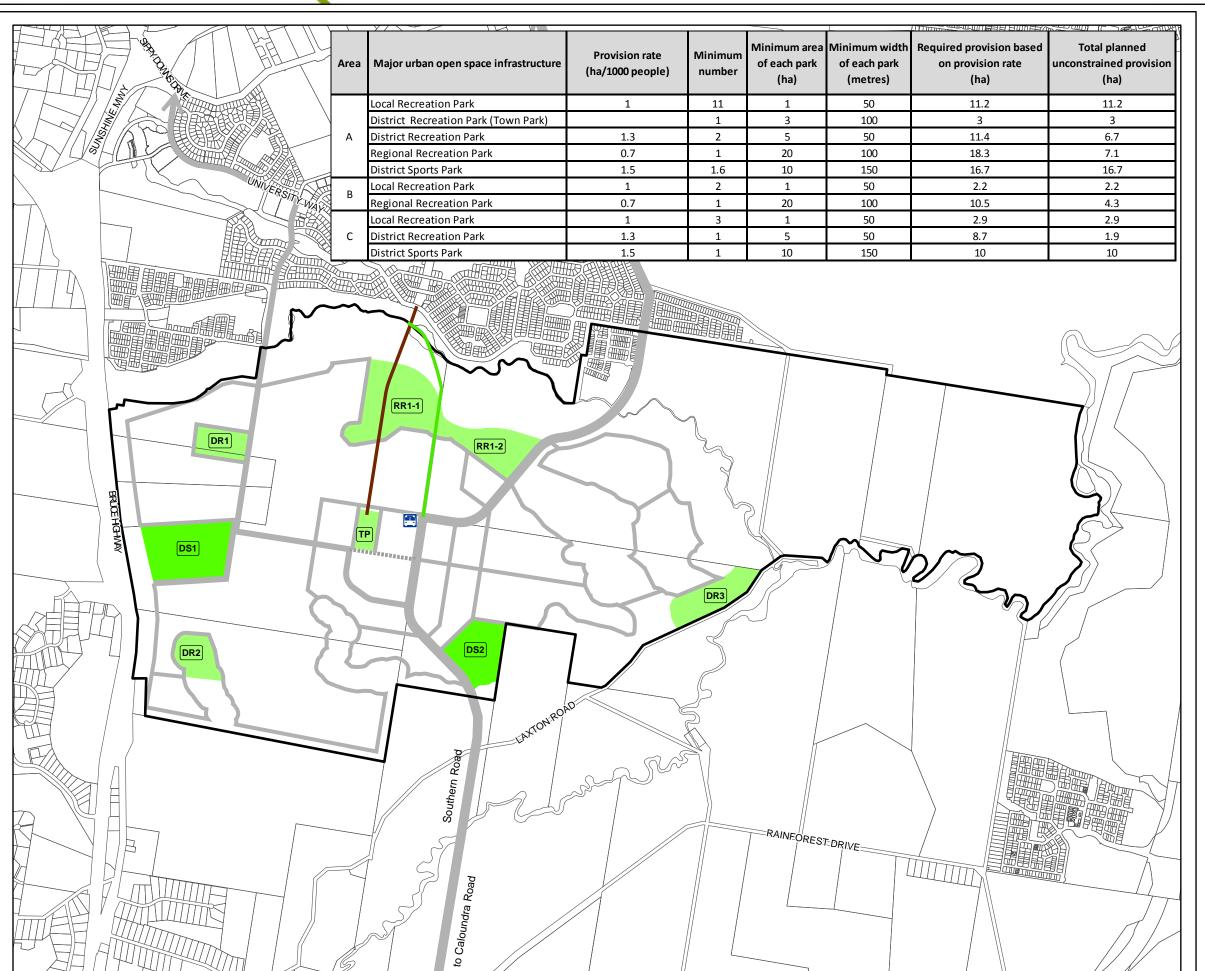
© Crown and Council Copyright Reserved 2016

Geocentric Datum of Australia 1994 (GDA94)

Approx Scale @ A3 1:35,000







Palmview Master Planned Area Urban Open Space Infrastructure Network Boundaries Palmview Master Planned Area Boundary DCDB 29 March 2016 © State Government Major Urban Open Space Infrastructure Recreation Park Sports Park Classification of Major Urban Open Space Infrastructure RR Regional Recreation Park

Local Recreation Park

District Sports Park

TP Local Recreation Park (Town Park)

Major Road Transport Infrastructure

Sub-arterial Road

District Collector Street

Neighbourhood/Local Street

Major Public Transport Infrastructure

DR District Recreation Park

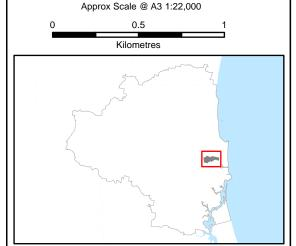
Major Transit Station
Local Public Transport Corridor
Dedicated Bicycle and Pedestrian Corridor

Disclaimer

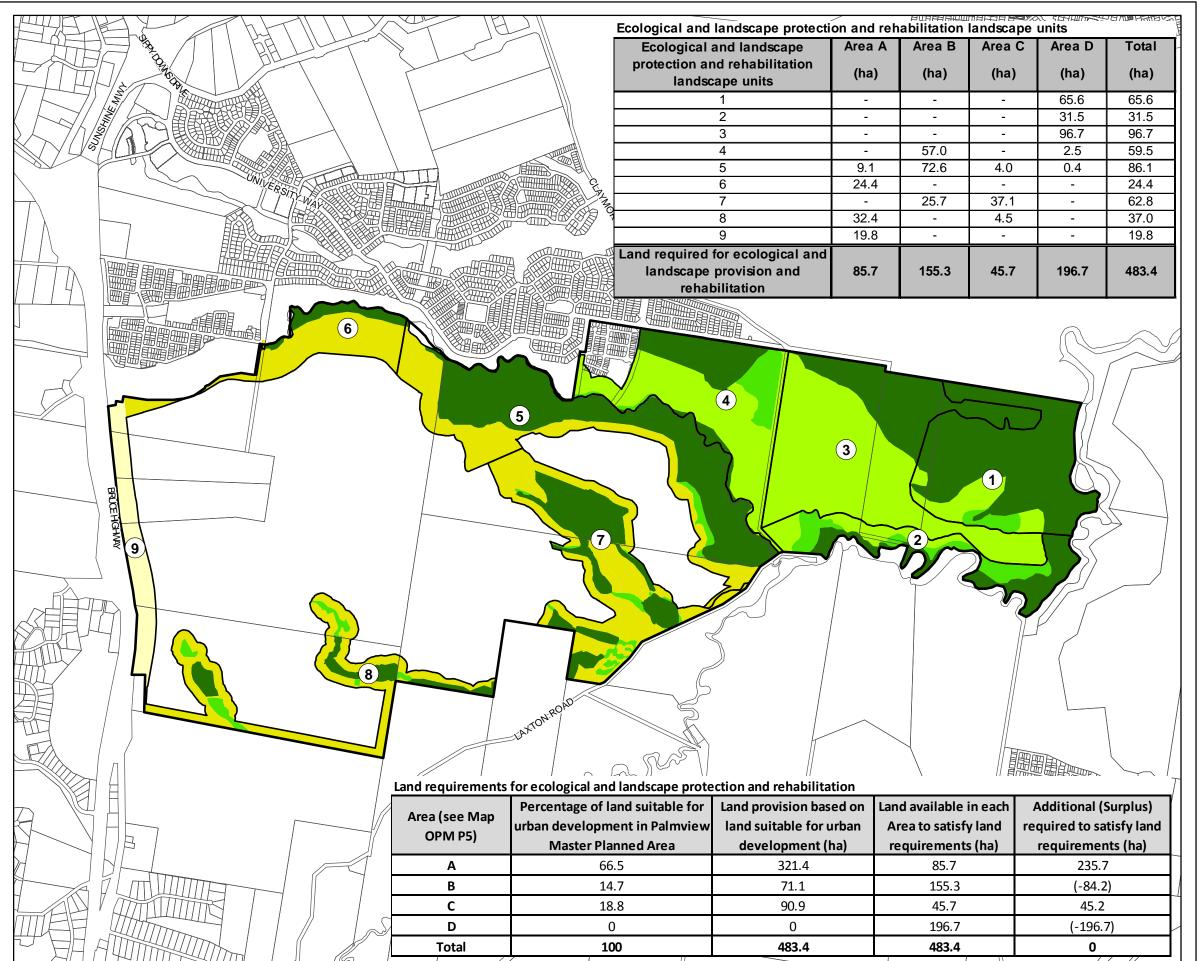
While every care is taken to ensure the accuracy of this product, neither the Sunshine Coast Regional Council nor the State of Queensland makes any representations or warranties about its accuracy, reliability, completeness or suitability for any particular purpose and disclaims all responsibility and all liability (including without limitation, liability in negligence) for all expenses, losses, damages (including indirect or consequential damage) and costs that may occur as a result of the product being inaccurate or incomplete in any way or for any reason.

© Crown and Council Copyright Reserved 2016

Geocentric Datum of Australia 1994 (GDA94)







Palmview Master Planned Area Non-urban Open Space Infrastructure Network



Palmview Master Planned Area Boundary

DCDB 29 March 2016 © State Government

Ecological and Landscape Protection and Rehabilitation Landscape Units

Non-urban Open Space Infrastructure

Environmental Protection Area

Environmental Enhancement Area - Type A

Environmental Enhancement Area - Type B

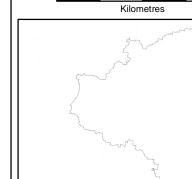
Environmental Transition Area

Scenic Amenity and Highway Acoustic Buffer

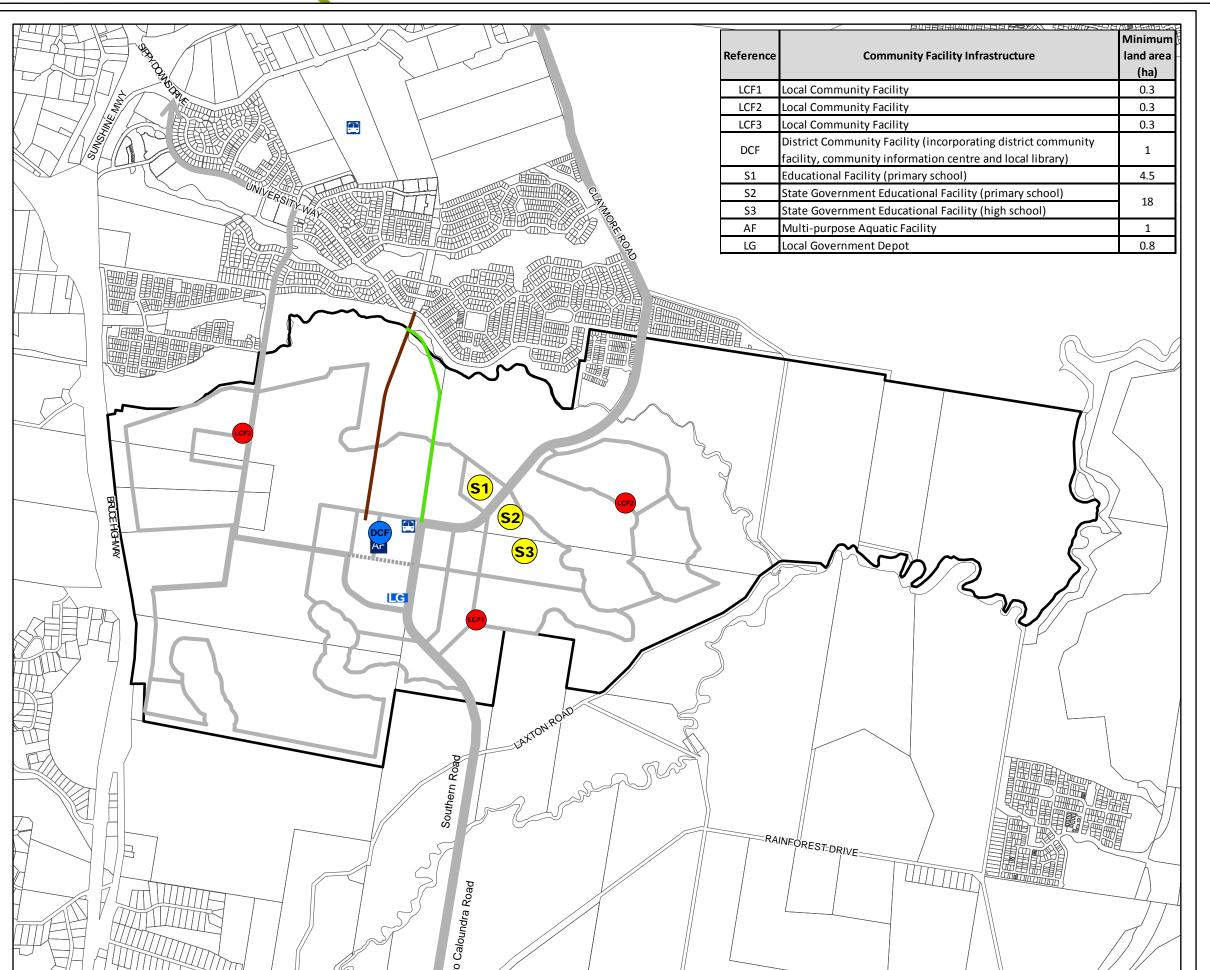
Disclaimer
While every care is taken to ensure the accuracy of this product, neither
the Sunshine Coast Regional Council nor the State of Queensland
makes any representations or warranties about its accuracy, reliability,
completeness or suitability for any particular purpose and disclaims all
responsibility and all liability (including without limitation, liability in negligence) for all expenses, losses, damages (including indirect or consequential damage) and costs that may occur as a result of the

© Crown and Council Copyright Reserved 2016

Approx Scale @ A3 1:22,000







Palmview Master Planned Area **Community Facilities** Infrastructure Network

DCDB 29 March 2016 © State Government



Major Community Facilites Infrastructure Local Government Depot

District Community Facilities

Local Community Facilities

Multi-purpose Aquatic Facility

Education Establishment

Major Road Transport Infrastructure

Sub-arterial Road

District Collector Street

Neighbourhood/Local Street

Major Public and Active Transport Infrastructure

Major Transit Station

Local Public Transport Corridor

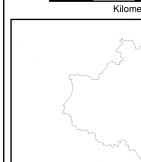
Dedicated Bicycle and Pedestrian Corridor

Disclaimer
While every care is taken to ensure the accuracy of this product, neithe
the Sunshine Coast Regional Council nor the State of Queensland
makes any representations or warranties about its accuracy, reliability,
completeness or suitability for any particular purpose and disclaims all
responsibility and all liability (including without limitation, liability in
reliable to the complete of the control negligence) for all expenses, losses, damages (including indirect or consequential damage) and costs that may occur as a result of the

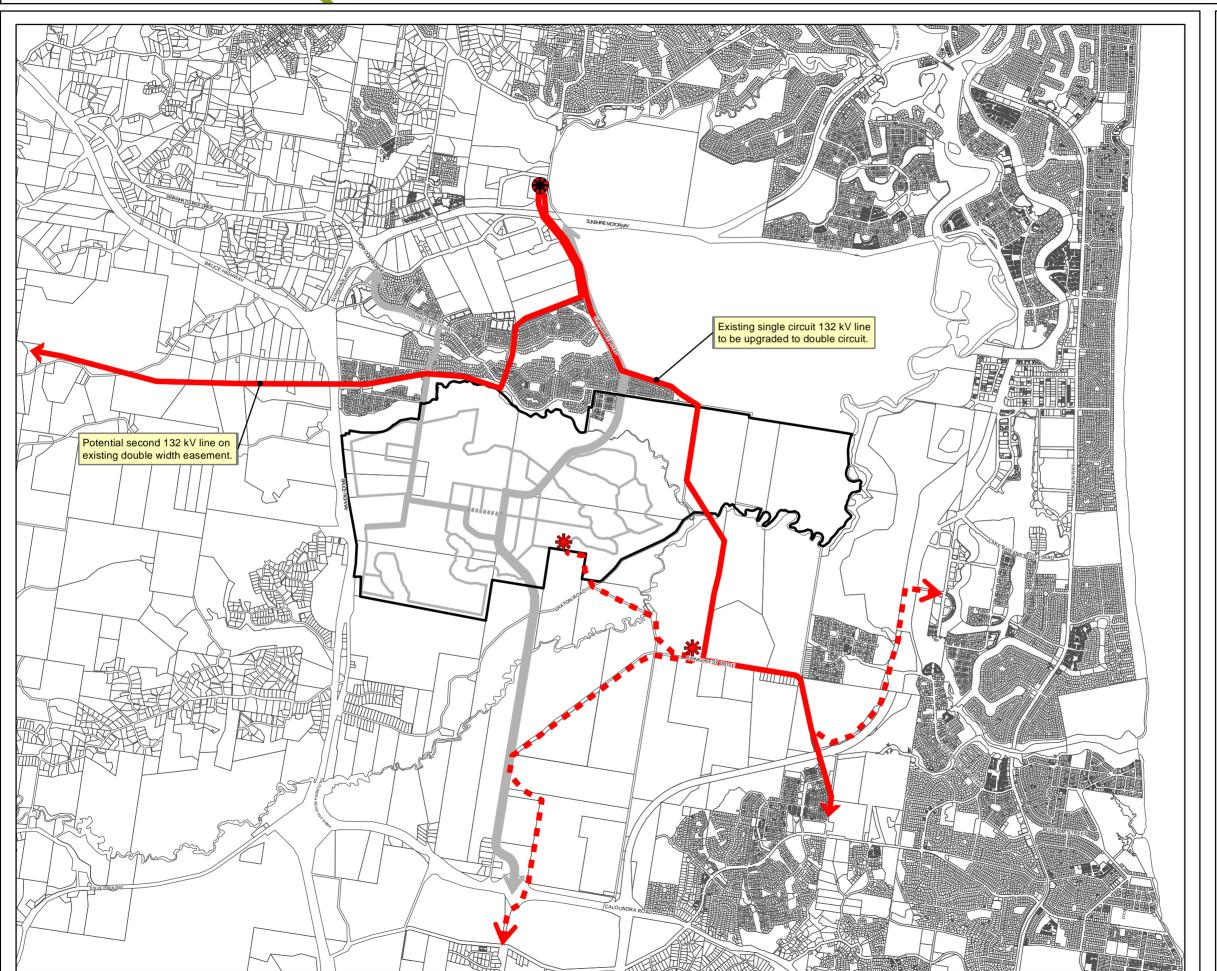
© Crown and Council Copyright Reserved 2016

Geocentric Datum of Australia 1994 (GDA94)









Palmview Master Planned Area **Electricity Infrastructure** Network

Palmview Master Planned Area Boundary

DCDB 29 March 2016 © State Government

Major Electricity Infrastructure

Existing Energex Substation

Proposed Energex Substation (0.5ha)

Existing 132 kV Overhead Line

Proposed 132 kV Overhead Line

Major Road Transport Infrastructure

Sub-arterial Road

District Collector Street

Neighbourhood/Local Street

Main Street

Disclaimer

While every care is taken to ensure the accuracy of this product, neither the Sunshine Coast Regional Council nor the State of Queensland makes any representations or warranties about its accuracy, reliability, completeness or suitability for any particular purpose and disclaims all responsibility and all liability (including without limitation, liability in negligence) for all expenses, losses, damages (including indirect or consequential damage) and costs that may occur as a result of the product being inaccurate or incomplete in any way or for any reason.

© Crown and Council Copyright Reserved 2016

Approx Scale @ A3 1:42,000

