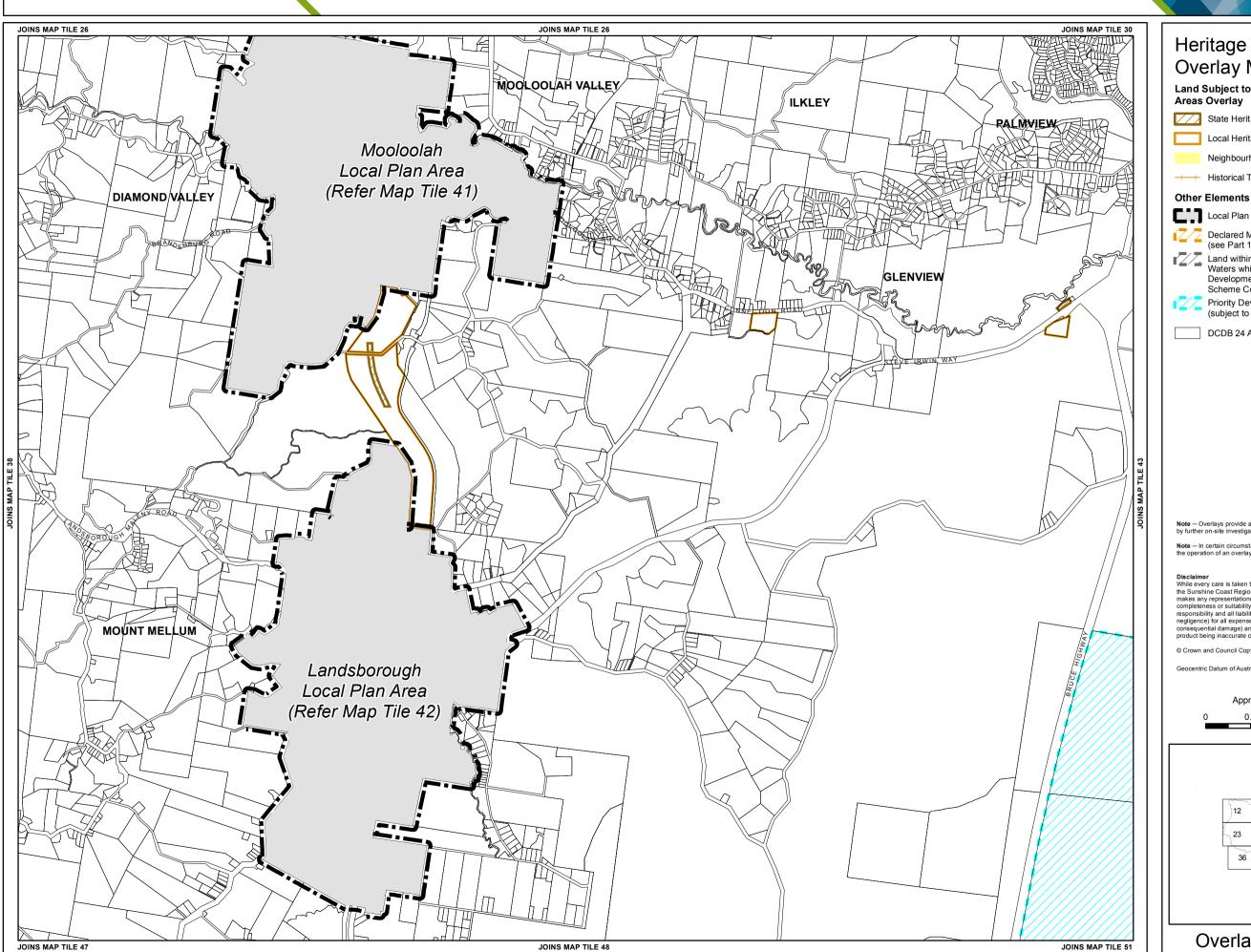


Sunshine Coast Planning Scheme 2014



Heritage and Character Areas Overlay Map

Land Subject to Heritage and Character Areas Overlay

State Heritage Place

Local Heritage Place

Neighbourhood Character Area

+--+ Historical Tramway

Local Plan Area Boundary

Declared Master Planned Area (see Part 10 - Other Plans)

Land within Development Control Plan 1 - Kawana Waters which is the subject of the Kawana Waters Development Agreement (see Section 1.2 - Planning Scheme Components)

Priority Development Area (subject to the *Economic Development Act 2012*)

DCDB 24 April 2018 © State Government

Note — Overlays provide a trigger for consideration of an overlay issue to be verified by further on-site investigations.

Note — In certain circumstances pre-existing development approvals may override the operation of an overlay.

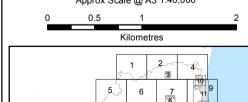
Disclaimer

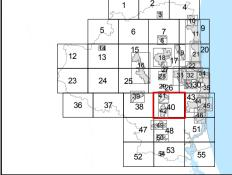
While every care is taken to ensure the accuracy of this product, neither
the Sunshine Coast Regional Council nor the State of Queensland
makes any representations or warranties about its accuracy, reliability,
completeness or suitability for any particular purpose and disclaims all
responsibility and all liability (including without limitation, liability in
negligence) for all expenses, losses, damages (including indirect or
consequential damage) and costs that may occur as a result of the
product being inaccurate or incomplete in any way or for any reason.

© Crown and Council Copyright Reserved 2018

centric Datum of Australia 1994 (GDA94)

Approx Scale @ A3 1:40,000





Overlay Map OVM40I