Appendix A Amendments to the Palmview Structure Plan (amended text)

Part 10 Other Plans

10.3 Palmview Structure Plan

10.3.1 Preliminary

10.3.1.1 Introduction

This Part comprises the Palmview Structure Plan.

10.3.1.2 Purpose of Structure Plan

The Palmview Structure Plan provides an integrated land use and infrastructure framework for the Master Planned Area.

10.3.1.3 Master Planned Area

10.3.1.3.1 Master planned area declaration details

The declaration details for the Palmview master planned area are specified in **Table 10.3.1.3.1 (Palmview master planned area declaration details)**.

Table 10.3.1.3.1 Palmview master planned area declaration details

Date of declaration	18 December 2009
Palmview master	Other Plans Map OPM P1 (Palmview Master Planned Area and Sub-regional
planned area map	context (refer to Schedule 2 (Mapping))

10.3.1.4 Structure Plan Elements

- (1) The Palmview Structure Plan comprises the following elements:-
 - (a) the strategic outcomes for the Master Planned Area;
 - (b) the category of development (referred to as the level of assessment) and codes for development in the Master Planned Area;
 - (c) a Palmview structure plan area code.
- (2) The Palmview Structure Plan is supported by the following:-
 - (a) Sunshine Coast Planning Scheme;
 - (b) the Planning scheme policy for the Palmview Structure Plan;
 - (c) infrastructure arrangements which apply to land in the Master Planned Area.
- (3) The structure plan maps detailed in **Table 10.3.1.4 (Master Planned Area Maps)** identify in a spatial context the outcomes intended for the Master Planned Area.

Table 10.3.1.4 Master Planned Area Maps

Column 1	Column 2
Map Number	Map Title
OPM P1	Other Plans Map OPM P1 Palmview Master Planned Area and Regional Context
OPM P2(a)	Other Plans Map OPM P2(a) Palmview Master Planned Area Flood Prone Land
OPM P2(b)	Other Plans Map OPM P2(b) Palmview Master Planned Area Ecologically Important Areas
OPM P3	Other Plans Map OPM P3 Palmview Master Planned Area Land Use Structure
OPM P4	Other Plans Map OPM P4 Palmview Master Planned Area Infrastructure Elements
OPM P5	Other Plans Map OPM P5 Palmview Master Planned Area Development Entitlements
OPM P6	Other Plans Map OPM P6 Palmview Master Planned Area Precincts and Sub-precincts
OPM P7	Other Plans Map OPM P7 Palmview Master Planned Area Development and Transport Infrastructure Network Sequencing
OPM P8	Other Plans Map OPM P8 Palmview Master Planned Area Road Transport Infrastructure



Column 1	Column 2
Map Number	Map Title
	Network
OPM P9	Other Plans Map OPM P9 Palmview Master Planned Area Public Transport Infrastructure Network
OPM P10	Other Plans Map OPM P10 Palmview Master Planned Area Bicycle and Pedestrian Infrastructure Network
OPM P11	Other Plans Map OPM P11 Palmview Master Planned Area Water Supply Infrastructure Network
OPM P12	Other Plans Map OPM P12 Palmview Master Planned Area Sewer Infrastructure Network
OPM P1 <u>1</u> 3	Other Plans Map OPM P1 <u>1</u> 3 Palmview Master Planned Area Urban Open Space Infrastructure Network
OPM P1 <u>2</u> 4	Other Plans Map OPM P124 Palmview Master Planned Area Non-urban Open Space Infrastructure Network
OPM P1 <u>3</u> 5	Other Plans Map OPM P135 Palmview Master Planned Area Community Facilities Infrastructure Network
OPM P1 <u>4</u> 6	Other Plans Map OPM P146 Palmview Master Planned Area Electricity Infrastructure Network
OPM P17	Other Plans Map OPM P17 Palmview Master Planned Area Telecommunications Infrastructure Network

10.3.1.5 Relationship to the Sustainable Planning Act 2009

The Palmview Structure Plan provides a structure plan for a declared Master Planned Area which specifies the following:-

- (a) a strategic framework, including strategic outcomes for the Master Planned Area that applies to assessable development requiring impact assessment in the Master Planned Area; and
- (b) a Structure Plan Area Code that applies to self assessable and assessable development in the Master Planned Area.

10.3.1.6 Compliance with the Structure Plan

- (1) The following rules apply in determining compliance with the Palmview structure plan area codefor self assessable development:-
 - (a) the development must comply with the acceptable outcomes in the Palmview structure plan area code:
 - (b) where the development does not comply with the acceptable outcomes the development becomes code assessable development unless stated to be impact assessable development.
- (2) The following rules apply in determining compliance with the Palmview Structure Plan for assessable development requiring code assessment:-
 - (a) the development complies with the Palmview Structure Plan if it complies with the performance outcomes of the Palmview structure plan area code or the overall outcomes of the Palmview structure plan area code if it does not comply with the performance outcomes.
- (3) The following rules apply in determining compliance with the Palmview Structure Plan for assessable development requiring impact assessment:-
 - (a) the development complies with the Palmview structure plan area code if it complies with the performance outcomes of the Palmview structure plan area code or the overall outcomes of the Palmview structure plan area code if it does not comply with the performance outcomes; and
 - (b) the development complies with the strategic outcomes for the Palmview Structure Plan if it is consistent with the strategic outcomes for the Palmview Structure Plan.



10.3.1.7 Relationship to State Planning Instruments

- (1) The Minister has identified that the SEQ Regional Plan as it applies to the Master Planned Area is appropriately reflected in the Palmview Structure Plan. This matter is dealt with in Section 2.1 of the Sunshine Coast Planning Scheme 2014.
- (2) The Minister has identified that the following state planning policies are appropriately reflected in the Palmview Structure Plan:-
 - (a) SPP 1/92 Development and the Conservation of Agricultural Land;
 - (b) SPP 1/02 Development in the Vicinity of Certain Airports and Aviation Facilities:
 - (c) SPP 2/02 Planning and Managing Development Involving Acid Sulfate Soils;
 - (d) SPP 1/03 Mitigating the Adverse Impacts of Flood, Bushfire and Landslide;
 - (e) SPP 1/07 Housing and Residential Development;
 - (f) SPP 2/07 Protection of Extractive Resources;
 - (g) SPP 2/10 South East Queensland Koala Conservation;
 - (h) The State Coastal Management Plan Queensland's Coastal Policy.

10.3.1.8 Relationship to Sunshine Coast Planning Scheme

- (1) The following provisions of the *Sunshine Coast Planning Scheme* -apply to the assessment of development for the Master Planned Area:-
 - (a) Part 1 (About the planning scheme);
 - (b) Part 3 (Strategic framework);
 - (c) Part 4 (Priority infrastructure plan);
 - (d) Section 8.2.1 (Acid sulfate soils overlay code), Section 8.2.4 (Bushfire hazard overlay code) and Section 8.2.7 (Flood hazard overlay code) of **Part 8 (Overlay codes)**;
 - (e) Part 9 (Other codes);
 - (f) Part 10 (Other plans);
 - (g) **Schedule 1 (Definitions)** except for the terms defined in Section 10.3.1.12 (Structure Plan Definition of Terms);
 - (h) Other Plans Map OPM P1 to P174 in Schedule 2 (Mapping);
 - (i) the overlay maps in **Schedule 2 (Mapping)** related to the acid sulfate soils overlay and bushfire hazard overlay as applicable to the Master Planned Area:
 - (j) Schedule 46 (Planning scheme policies).
- (2) The provisions of the Palmview Structure Plan prevail over the other provisions of the *Sunshine Coast Planning Scheme* to the extent of any inconsistency.

10.3.1.9 Planning Scheme Policy for the Palmview Structure Plan

A planning scheme policy for the Palmview Structure Plan may provide for the following:-

- (a) information that Council may request for a development application in the Master Planned Area;
- (b) guidance about the achievement of outcomes for the Master Planned Area; and
- (c) standards identified in the Palmview structure plan area code.

10.3.1.10 Infrastructure Arrangements

- (1) An infrastructure arrangement is:-
 - (a) an infrastructure agreement entered into between an owner of land in the Master Planned Area and the Council which is identified as an infrastructure arrangement for the purposes of this document;
 and
 - (b) any other infrastructure funding or delivery measure that may be imposed by or agreed to by the State government or any other public sector entity.
- (2) An infrastructure agreement has been entered into for land in the Master Planned Area.

10.3.1.11 Implementation of HAF Agreement

- (1) The Council and the Commonwealth government propose to enter into an agreement for the Commonwealth Housing Affordability Fund (HAF Agreement) for the provision of a financial contribution to the Council to:-
 - (a) develop public transport infrastructure (dedicated transit, bicycle and pedestrian corridor part of Greenlink) and sewer infrastructure to service development of the Master Planned Area (infrastructure outcomes); and
 - (b) deliver housing affordability outcomes in the Master Planned Area in terms of the provision of land for long term rental housing through a not for profit housing company and the reduction in the sale price of some dwellings in the HAF Agreement Area (housing affordability outcomes).
- (2) The Council and the landowner of Area A on Other Plans Map OPM P5 (Palmview Master Planned Area Development Entitlements) (Landowner A) have entered into an infrastructure agreement for the implementation by Landowner A of the infrastructure outcomes and housing affordability outcomes of the HAF Agreement.
- (3) The Council acting in the public interest has therefore provided for the following in the Palmview Structure Plan to implement the HAF Agreement and the infrastructure agreement:-
 - (a) development for material change of use of premises for a dwelling house in the HAF Agreement Area is self-assessable (Table 10.3.3.3B (Mixed Density Residential Table of Assessment) of Section 10.3.3.3.2 (Tables of Assessment for Material Change of Use) and is to comply with the acceptable outcomes in the Palmview structure plan area code;
 - (b) development for reconfiguring a lot of the HAF Agreement Area is code assessable (Table 10.3.3.3.J (Reconfiguring a Lot Table of Assessment) of Section 10.3.3.3.3 (Other Tables of Assessment)).

10.3.1.12 Structure Plan Definition of Terms

In the Palmview Structure Plan:-

Affordable housing means housing for which low to moderate income earning households pay no more than 30 percent of gross household income on rent and no more than 35 percent for home purchase and that is appropriate to the needs of low-income households in terms of design, location and access to services and facilities.

Defined flood event means the modelled 1:100 year Average Recurrence Interval Fflood level with a provisional allowance based on the projection by the Intergovernmental Panel on Climate Change (IPCC) for the effects of climate change on rainfall intensity and sea level rise.

Ecological rehabilitation means the application of specific techniques, either active or passive, to rehabilitate disturbed, degraded, reduced or otherwise compromised ecosystems to a more natural extent, structure and ecological function.

Ecologically important area means an ecologically important area specifically identified on Other Plans Map OPM P2(b) (Palmview Master Planned Area Ecologically Important Areas)²⁰ being an area which comprises one or more of the following:-

- (a) State significant vegetation;
- (b) State, regional or local habitat corridor;
- (c) ecological buffer;
- (d) land in Queensland conservation estate (i.e. National Park and Conservation Park).

Environmental enhancement area means an environmental enhancement area specifically identified on Other Plans Map OPM P152 (Palmview Master Planned Area Non-urban Open Space Infrastructure Network) being an area which:-

Part 10

Sunshine Coast Planning Scheme 2014

Amended 1 April 2016

Page 10-131

¹⁹ The defined flood event includes a provisional allowance for the impacts of climate change in accordance with the following:-

⁽a) climate change estimates for year 2070;

⁽b) 32% increase in rainfall depth for 100 year ARI;

⁽c) mean sea level rise of 0.74 metres in accordance with the IPCC worst case scenario predictions from 2007 including an allowance for ice sheet melt: and

⁽d) allowance for high tide storm surge event coinciding with freshwater flood.

Other Plans Map OPM P2(a) (Palmview Master Planned Area Flood Prone Land) and Other Plans Map OPM P2(b) (Palmview Master Planned Area Ecologically Important Areas) specifically identifies the primary biophysical constraints which define the extent of land suitable for urban development in the Master Planned Area.

- (a) provides continuity between habitat;
- (b) is of the following types:-
 - (i) Type A, being an area undergoing natural regeneration;
 - (ii) Type B, being an area located such that it provides a strategic opportunity for the creation of a large and intact ecological area; and
- (c) has been determined to represent a high priority for ecological rehabilitation.

Environmental protection area means an environmental protection area specifically identified on Other Plans Map OPM P152 (Palmview Master Planned Area Non-urban Open Space Infrastructure Network) being an area which comprises one or more of the following:-

- (a) an endangered regional ecosystem, of concern regional ecosystem or least concern regional ecosystem under the *Vegetation Management Act 1999*;
- (b) habitat or likely habitat for scheduled species under the Nature Conservation (Wildlife) Regulation 2006;
- (c) areas or likely areas of listed threatened species, listed threatened ecological communities, protected critical habitat or listed migratory species under the Environment Protection and Biodiversity Conservation Act 1999;
- (d) essential habitat as mapped by the State government for the purposes of regulating vegetation clearing under the *Vegetation Management Act 1999*;
- (e) a spring under the Water Act 2000;
- (f) stream orders 3, 4 and 5 of watercourses under the Water Act 2000;
- (g) a coastal wetland, tidal waters, erosion prone area or coastal management district under the Coastal Protection and Management Act 1995;
- (h) a wetland as mapped by the State government in partnership with the Commonwealth Government through the Queensland Wetlands Program;
- (i) habitat for flora or fauna species of local ecological significance.

Environmental transition area means an environmental transition area specifically identified on Other Plans Map OPM P142 (Palmview Master Planned Area Non-urban Open Space Infrastructure Network) being an area which is required to separate and buffer the environmental protection area and the environmental enhancement area from the sources of environmental impacts and protect important habitat corridors.

Flood prone land means the land inundated by the defined flood event as specifically identified on Other Plans Map OPM P2(a) (Palmview Master Planned Area Flood Prone Land)²¹- or as otherwise identified in the flood hazard provisions of the Sunshine Coast Planning Scheme applicable to land within the Master Planned Area.

HAF Agreement Area means the area identified as the HAF Agreement Area on Other Plans Map OPM P7 (Palmview Master Planned Area Development and Transport Infrastructure Network Sequencing) being the land proposed to be subject to an agreement for the Commonwealth Housing Fund.

Infrastructure arrangement see Section 10.3.1.10(1) (Infrastructure Arrangements).

Net residential density means housing density expressed as dwellings per hectare, calculated by dividing the number of dwellings created by the total of the area of residential lots plus the area of local roads and parks.

Scenic amenity and highway acoustic buffer means the non-urban land area adjacent to the Bruce Highway as specifically identified on Other Plans Map OPM P142 (Palmview Master Planned Area Non-urban Open Space Infrastructure Network) being the area that is intended to maintain the appearance of the natural and landscape separation between urban communities, protect the visual amenity of the Bruce Highway as a scenic route with a natural and rural edge and protect the amenity of the future Palmview community.

SEQ Regional Plan means the South East Queensland Regional Plan 2009-2031.

Universal design means the design of the built environment to be usable by all people without the need for further adaption or specialised design.

10.3.2 Master Planned Area Strategic Framework

10.3.2.1 Introduction

(1) This section provides a strategic framework for the Master Planned Area.

Other Plans Map OPM P2(a) (Palmview Master Planned Area Flood Prone Land) and Other Plans Map OPM P2(b) (Palmview Master Planned Area Ecologically Important Areas) specifically identifies the primary biophysical constraints which define the extent of land suitable for urban development in the Master Planned Area.



Sunshine Coast Planning Scheme 2014

Amended 1 April 2016

- (2) The strategic framework seeks to achieve ecological sustainability as defined by the *Sustainable Planning Act 2009* and is the basis of the outcomes specified in the Palmview Structure Plan.
- (3) The strategic framework comprises the following for the Master Planned Area:-
 - (a) a context and setting statement;
 - (b) the strategic outcomes.

10.3.2.2 Master Planned Area Context and Setting

- (1) This section is extrinsic material under section 15 of the *Statutory Instruments Act 1992* and assists in the interpretation of the Palmview Structure Plan and does not form part of the Palmview Structure Plan.
- (2) The context and setting of the Master Planned Area is as follows:-

The Master Planned Area is located in the north eastern part of the Mooloolah Valley Planning Area immediately south of the Sippy Downs/Chancellor Park urban community and to the west of the Kawana Town Centre and the Kawana Waters Community Development Area.

The Master Planned Area is approximately 926 hectares in area with boundaries generally defined by:-

- (a) Sippy Creek, Cavalry Road, Claymore Road and Mooloolah River National Park in the north;
- (b) the Mooloolah River in the east;
- (c) the Palmview Conservation Park, Laxton Road and the Mooloolah River in the south; and
- (d) the Bruce Highway in the west.

The Master Planned Area is characterised by gently undulating topography which reflects its location within and on the margins of the coastal plain. The Master Planned Area generally slopes down from its western and central parts to Sippy Creek and the Mooloolah River.

Approximately 45% of the Master Planned Area is subject to the defined flood event. Acid sulfate soils exist in low lying parts of the Master Planned Area.

Although large parts of the Master Planned Area have previously been cleared to accommodate rural activities, stands of remnant vegetation remain in corridors adjacent to waterways and in peripheral areas.

The Master Planned Area currently forms part of a large non-urban area that separates the Caloundra Coastal urban area from urban communities on and surrounding the Buderim plateau.

10.3.2.3 Master Planned Area Strategic Outcomes

- (1) The strategic outcomes for the Master Planned Area comprise the following:-
 - (a) intent for structure plan area;
 - (b) intent for preferred dominant land use areas;
 - (c) land use structure;
 - (d) open space:
 - (e) character and identity;
 - (f) residential development;
 - (g) centres and employment;
 - (h) integrated transport;
 - (i) infrastructure;
 - (j) community wellbeing;
 - (k) ecological sustainability and environmental management.
- (2) The following structure plan maps spatially represent elements of the strategic outcomes for the Master Planned Area:-
 - (a) Other Plans Map OPM P1 (Palmview Master Planned Area and Regional Context);
 - (b) Other Plans Map OPM P2(a) (Palmview Master Planned Area Flood Prone Land);
 - (c) Other Plans Map OPM P2(b) (Palmview Master Planned Area Ecologically Important Areas);
 - (d) Other Plans Map OPM P3 (Palmview Master Planned Area Land Use Structure);
 - (e) Other Plans Map OPM P4 (Palmview Master Planned Area Infrastructure Elements);
 - (f) Other Plans Map OPM P5 (Palmview Master Planned Area Development Entitlements).



(3) The functional relationships between the Master Planned Area and other key nodes and areas reflected in the strategic outcomes are represented by Figure 10.3.1 (Palmview Master Planned Area Functional Relationships).

10.3.2.4 Strategic Outcome 1 – Intent for Master Planned Area

- (1) The Palmview Master Planned Area is developed as a world class, transit oriented community that provides a benchmark promotes for ecologically sustainable development both on the Sunshine Coast and beyond.
- (2) Development in the Master Planned Area complements Sippy Downs and contributes to the creation of an integrated community, offering a range of affordable living and employment opportunities, social services, complementary business and commercial uses, community facilities and recreational experiences.
- (3) Development in the Master Planned Area provides for the protection and enhancement of waterways, wetlands, bushland and the Mooloolah River floodplain such that climate resilience is enhanced and a network of green open space is established that defines the boundary of urban development and provides an attractive setting for neighbourhoods. The open space network is highly valued by the local and wider community.
- (4) Development in the Master Planned Area <u>provides for sustainable stormwater management infrastructure</u> which protects water quality, environmental values and <u>public health.incorporates an integrated water</u> cycle management system that contributes to improvements in waterway environmental health and provides for high levels of on-site water collection and waste water re-use in ways that do not diminish existing municipal potable supplies.
- (5) Development in the Master Planned Area provides for the rural and natural qualities which distinguish the Sunshine Coast from other areas to be maintained through the provision of a wide green multi-purpose buffer to the Bruce Highway, ensuring the character and visual amenity values of this important gateway are sustained.
- (6) Development in the Master Planned Area contributes to the creation of a high quality lifestyle with a range of affordable diversity of housing choices available to meet all life stages and affordability. A community of compact, distinct, well connected, walkable and thoughtfully designed neighbourhoods are established that provide safe, pleasant and friendly places to live and promote a sense of community and community responsibility. The Sunshine Coast's subtropical, outdoor lifestyle is celebrated with high quality community and open spaces for people of all ages to socialise, exercise and play.
- (7) Development in the Master Planned Area provides for high quality design and construction of civil works, buildings, places and spaces that create a distinctive look and feel that strongly reflects appropriate responses to landscape setting, local climatic influences and the contemporary, vernacular, subtropical coastal building style. Houses, businesses and community buildings are designed and built to 'sit' in a green, leafy landscape.
- (8) Development in the Master Planned Area provides for the establishment of a vibrant, mixed use town centre that provides a focus for the community, offering convenient access to a range of shopping, local employment and services as well as unique, well designed civic spaces and community and cultural facilities. The town centre is supported by a network of two lower order local centres conveniently located to provide for the day to day needs of residents. These centres are located within walking distance of all residents.
- (9) Development in the Master Planned Area provides opportunities for a variety of local jobs to be provided making a contribution to improved levels of self containment within the Palmview and Sippy Downs communities. A small Local <u>Industry and Enterprise Employment</u> Area located to the south of the Palmview town centre provides a range of low impact industryial and service industry uses and complementary business and commercial uses. <u>Local businesses benefit from the provision of high quality broadband and interactive technological systems which connect businesses and provide improved opportunities for home based businesses, with fibre optic connections to every home and businesses. Businesses do not rely on direct access or frontage to the Bruce Highway for their viability.</u>
- (10) Development in the Master Planned Area supports the establishment of a culture of sustainable transport use. This is reflected in high patronage of public transport, cycle ways and pedestrian paths. These connections provide convenient access to employment, retail, business, education, recreation, sporting, cultural and health facilities. The keystone of this network is a dedicated high quality, integrated public transport system which provides direct, frequent services convenient access to the nearby-Sippy Downs Town Centre, and the University of the Sunshine Coast, as well as local transit services to the Kawana

Town Centre and the Sunshine Coast University Hospital. The local transit, bicycle and pedestrian link to the dedicated transit corridor (CAMCOS) at Kawana connects Palmview and Sippy Downs to the regional public transport system and beyond. Improved public transport outcomes respond to the major challenges posed by climate change and peak oil by reducing car dependency whilst also minimising traffic impacts on existing developed areas.

(11) Development in the Master Planned Area provides for the provision of infrastructure, including public transport, roads, bicycle and pedestrian paths, water eyele-management infrastructure, urban and non-urban open space, community facilities and services, energy, waste management and telecommunications infrastructure that leads development, supports the growth of the community and increases the capacity of the community to meet its needs.

10.3.2.5 Strategic Outcome 2 – Intent for Preferred Dominant Land Use Areas

10.3.2.5.1 Residential Area Intent

Development in the Master Planned Area provides for the Residential Area to be developed as a series of high quality integrated residential neighbourhoods offering a diverse mix of generally low-medium rise and density accommodation ranging from dwelling houses on conventional sized lots to multiple dwellings in various configurations. Whilst a broad range of housing options are intended to be established within the Residential Area it is anticipated that more intensive residential development occur in locations immediately surrounding the District Activity Centre Area.

10.3.2.5.2 District Activity Centre Area Intent

Development in the Master Planned Area provides for the District Activity Centre Area to be developed as a high quality district level town centre for the Master Planned Area providing a range of retail, business and commercial, entertainment and community facilities in conjunction with more intensive residential development. The District Activity Centre Area is intended to be the most concentrated urban setting in the Master Planned Area and is intended to incorporate a traditional street fronting main street layout, a town park, civic plazas and the main transit station as significant structural elements.

10.3.2.5.3 Local Activity Centre Area Intent

Development in the Master Planned Area provides for each Local Activity Centre Area to be developed as a high quality local level centre (not full service) that provides for the convenience retail, local service and community needs of one or a small cluster of neighbourhoods. Each Local Activity Centre (not full service) is intended to incorporate a street fronting main street layout with active pedestrian edges and surveillance from residential uses.

10.3.2.5.4 Local Industry and Enterprise Employment Area Intent

Development in the Master Planned Area provides for the Local Industry and EnterpriseEmployment Area to be developed as a high quality local industrial area and business park employment area that complements the District Activity Centre Area and primarily services the community of Sippy Downs and Palmview. The Local Industry and EnterpriseEmployment Area is intended to accommodate a range of low impact industry and service industry uses and complementary business and commercial uses where retail uses are of a limited gross floor area and is to be established as an attractive, small scale local employment area.

10.3.2.5.5 Major Urban Open Space Area Intent

Development in the Master Planned Area provides for the Major Urban Open Space Area to be developed for a range of public sport and recreation parks required to service the needs of the Palmview community in the Master Planned Area and the broader community of the region. Where practicable and compatible with sport and recreational functions, it is intended that ecologically important areas within the Major Urban Open Space Area be protected and rehabilitated.

10.3.2.5.6 Environmental Open Space Area Intent

The Environmental Open Space Area provides for the protection, rehabilitation, buffering and reconnection of native remnant and regrowth vegetation, wetlands, waterways and other ecologically important areas. The Environmental Open Space Area is an extensive area intended to be included in nature conservation or other

protective public tenure. The Environmental Open Space Area is not intended to be developed for urban purposes, other than the infrastructure identified on the structure plan maps.

10.3.2.5.7 Scenic Amenity and Highway Acoustic Buffer Intent

Development in the Master Planned Area provides for the protection of the Scenic Amenity and Highway Acoustic Buffer as a non-urban land area that maintains the appearance of natural and landscape separation between urban communities, protects the visual amenity of the Bruce Highway as a scenic route with a natural and rural edge and protects the amenity of the future Palmview community. It is intended that the Scenic Amenity and Highway Acoustic Buffer accommodate only a limited range of non-urban uses compatible with the rural and natural landscape character of the land surrounding the Master Planned Area.

10.3.2.5.8 State Government Community Facilities Area Intent

Development in the Master Planned Area provides for the State Government Community Facilities Area to be developed to primarily service the needs of the Palmview community in the Master Planned Area and the broader community of the region. The State Government Community Facilities Area includes land for public and private educational establishments schools and other major public purposes. It is intended that land included in the Community Facilities Area will State Government Community Facilities be reserved and developed for its their intended purposes and that the land will accommodate all associated servicing functions required for the facilities to be able to operate, e.g. bus drop-off/set down areas and parking areas.

10.3.2.6 Strategic Outcome 3 – Land Use Structure

- (1) Development in the Master Planned Area recognises and strengthens the importance of the existing and emerging relationships between the Sippy Downs Town Centre, the University of the Sunshine Coast, the Kawana Town Centre, the Sunshine Coast University Hospital and the Master Planned Area as identified conceptually on Other Plans Map OPM P1 (Palmview Master Planned Area and Regional Context) and Figure 10.3.1 (Palmview Master Planned Area Functional Relationships) in order to significantly advance self containment and the creation of sustainable communities for the central Sunshine Coast. In particular this will be achieved and in particular through the following:-
 - (a) providing a direct and dedicated transit, bicycle and pedestrian corridor an integrated transport network effectively linking Palmview to the key nodes of the Sippy Downs Town Centre, and the University of the Sunshine Coast, the Kawana Town Centre and the Sunshine Coast University Hospital;
 - (b) providing a direct and dedicated local transit, bicycle and pedestrian corridor linking Palmview to the key nodes of the Kawana Town Centre and the Sunshine Coast University Hospital;
 - (e)(b) providing a diverse range of housing and affordable living opportunities in close proximity to these key nodes;
 - (d)(c) protecting and reinforcing the significant environmental and landscape values that separate these key nodes and that are required to be maintained as part of the non-urban and urban open space infrastructure networks which frame and define their boundaries.
- (2) Development in the Master Planned Area for urban purposes, other than the limited infrastructure identified on the structure plan maps, does not occur:-
 - (a) on land inundated by the defined flood event which is not suitable to be filled for inclusion as land for urban purposes as specifically identified on **Other Plans Map OPM P2(a) (Palmview Master Planned Area Flood Prone Land)**; or
 - (b) in an ecologically important area as specifically identified on Other Plans Map OPM P2(b) (Palmview Master Planned Area Ecologically Important Areas);

in order to ensure the following:-

- (c) minimise development of flood prone land, except in respect to those areas that have been identified as being required for development so that land use and infrastructure can be configured to achieve an optimal transit oriented development outcome for the Master Planned Area²²;
- (d) minimise changes to the flood characteristics in the Mooloolah River catchment;

Part 10

Sunshine Coast Planning Scheme 2014

Amended 1 April 2016

Page 10-136

In preparing the Palmview Structure Plan, Council has determined that incorporating a limited area of land inundated by the defined flood event in the land suitable for urban development, so as to achieve an optimal transit oriented development outcome for the Master Planned Area, does satisfy an overriding need in the public interest in that:-

⁽a) it would result in a significantly overall benefit for a significant part of the community in social, economic or environmental terms; and

 ⁽b) the benefit cannot otherwise <u>be</u> satisfied by other land that is suitable and reasonably available.

- (e) protect and rehabilitate ecologically important areas and reinforce ecological connections between the Mooloolah River National Park, the Palmview Conservation Park, the Birtinya Wetlands and the Mooloolah River and Sippy Creek riparian corridors and otherwise preserve the functions of the non-urban open space infrastructure network;
- (f) provide for the establishment of a scenic amenity and highway acoustic buffer that maintains the appearance of the natural and landscape separation between urban communities, protects the visual amenity of the Bruce Highway as a scenic route with a natural and rural edge and protects the amenity of the future Palmview community:
- (g) <u>avoid or mitigate</u> the <u>adverse impacts</u> of further significant development for urban purposes on the coastal plain.
- (3) Development in the Master Planned Area provides for the following:-
 - (a) the establishment of a world class transit oriented community that meets contemporary best practice standards for affordable and sustainable urban development and infrastructure;
 - (b) a movement network which creates a high degree of accessibility and permeability and which prioritises pedestrians, cyclists and public transport over private vehicle use;
 - (c) an extensive and integrated network of non-urban and urban open space, community facilities infrastructure and other public spaces.
- (4) Development in the Master Planned Area complies with the land use structure identified conceptually on Other Plans Map OPM P3 (Palmview Master Planned Area Land Use Structure) that incorporates the following preferred dominant land use areas:-
 - (a) the Residential Area;
 - (b) the District Activity Centre Area;
 - (c) the Local Activity Centre Area;
 - (d) the Local Industry and Enterprise Employment Area;
 - (e) the Major Urban Open Space Area;
 - (f) the Environmental Open Space Area;
 - (g) the Scenic Amenity and Highway Acoustic Buffer;
 - (h) the State Government Community Facilities Area.
- (5) Development in the Master Planned Area:-
 - is limited to the capacity of existing and planned infrastructure networks as identified conceptually and in part only on Other Plans Map OPM P4 (Palmview Master Planned Area Infrastructure Elements);
 - (b) provides for and otherwise does not compromise the existing and planned infrastructure networks as identified conceptually and in part only on Other Plans Map OPM P4 (Palmview Master Planned Area Infrastructure Elements); and
 - (c) occurs in a sequenced and orderly manner that provides for the most efficient and effective provision of this infrastructure in the public interest.
- (6) Development in the Master Planned Area is limited to the development entitlements specifically identified on **Other Plans Map OPM P5 (Palmview Master Planned Area Development Entitlements)** <u>upon</u> which the infrastructure arrangements are based.

10.3.2.7 Strategic Outcome 4 – Open Space

- (1) Development in the Master Planned Area provides for the establishment of an integrated non-urban open space infrastructure network which:-
 - (a) frames the edges of and separates urban areas within the Master Planned Area from other urban communities;
 - (b) provides for the protection, enhancement, buffering and reconnection of ecologically important areas including the Mooloolah River National Park, the Palmview Conservation Park, the Birtinya Wetlands and the Mooloolah River and Sippy Creek riparian corridors;
 - (c) builds ecosystem condition, resilience and capacity to evolve and adapt to environmental change including climate change and to absorb impacts resulting from development;
 - (d) provides for large areas of un-fragmented land to be set aside for ecological protection and enhancement to sustain plant and animal populations, biological processes and ecosystem viability;
 - (e) provides for the protection of protected and threatened communities and species and enhances their habitat, including wildlife corridors and connectivity to improve species recovery;

- (f) protects water quality (including surface water and ground water) within the Mooloolah River and its tributaries and accommodates elements of stormwater conveyance and treatment that are appropriate within an ecological setting;
- (g) provides for the management of threatening processes including impacts from development, climate change, invasive species and edge effects;
- (h) provides for the protection of important landscape and scenic amenity values;
- (i) provides the community with a range of low impact environmental recreation and educational opportunities and outdoor experiences compatible with the protection of ecological values; and
- (j) effectively integrates with the urban open space infrastructure network.
- (2) Development in the Master Planned Area provides for the establishment of an integrated urban open space infrastructure network which:-
 - (a) provides accessible, functional and appealing urban parks which deliver a diversity of highly
 accessible sporting, recreational and leisure opportunities that reinforce a community sense of
 place and contribute to the liveability of urban areas and the health and wellbeing of the community;
 - (b) protects and enhances ecologically important areas which are contained within the urban open space infrastructure network;
 - (c) protects water quality including surface and ground water within the Mooloolah River and its tributaries; and
 - (d) effectively integrates with and protects the non-urban open space infrastructure network.
- (3) Development in the Master Planned Area provides for:-
 - (a) the non-urban open space infrastructure network specifically identified on Other Plans Map OPM P4 (Palmview Master Planned Area Infrastructure Elements) that incorporates the following:-
 - (i) the environmental protection area, that contains land with the highest in-situ environmental value:
 - (ii) the environmental enhancement area, that represents the best opportunities for reconnection of the environmental protection area and other ecologically important areas outside the Master Planned Area and that are intended to be a primary location for ecological rehabilitation;
 - (iii) the environmental transition area, that provides separation and buffering for environmental protection areas and environmental enhancement areas from the sources of environmental impact and protects important habitat corridors;
 - (iv) ecological rehabilitation works and embellishments in the environmental protection area, the environmental enhancement area and the environmental transition area;
 - (v) the scenic amenity and highway acoustic buffer which maintains the appearance of the natural and landscape separation between urban communities, protects the visual amenity of the Bruce Highway as a scenic route with a natural and rural edge and protects the amenity of the future Palmview community.
 - (b) the urban open space infrastructure network identified conceptually and in part only on **Other Plans Map OPM P4 (Palmview Master Planned Area Infrastructure Elements)** that incorporates the following:-
 - (i) land for a town square and transit plaza adjacent to the major transit station in the District Activity Centre;
 - (ii) land for regional, district and local sports and recreation parks;
 - (iii) land for green boulevards that provide <u>strong pedestrian and bicycle</u> connections to and between <u>other</u> elements of urban open space infrastructure, non-urban open space infrastructure and community facilities infrastructure;
 - (iv) embellishments in addition to land for urban open space infrastructure.

10.3.2.8 Strategic Outcome 5 – Character and Identity

- (1) Development in the Master Planned Area maintains and enhances key elements of the area's existing and planned character and identity comprising the following:-
 - (a) the scenic amenity and highway acoustic buffer as specifically identified on Other Plans Map OPM P4 (Palmview Master Planned Area Infrastructure Elements) which maintains the appearance of the natural and landscape separation between urban communities, protects the visual amenity from the Bruce Highway as a scenic route with a natural and landscape edge and protects the amenity of the future Palmview community²³; and

The scenic amenity and highway acoustic buffer as specifically identified on Other Plans Map OPM P4 (Palmview Master Planned Area Infrastructure Elements) has a design width of 80 metres measured from the eastern boundary of the Bruce Highway Road Corridor proposed widening.



Sunshine Coast Planning Scheme 2014

Amended 1 April 2016

Page 10-138

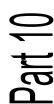
- (b) the landscape values contained in and associated with the Mooloolah River National Park, the Palmview Conservation Park, the Birtinya Wetlands and the Mooloolah River and Sippy Creek riparian corridors.
- (2) Development in the Master Planned Area provides for the establishment of quality urban places that:-
 - (a) reflect appropriate responses to the landscape setting, local climatic influences and the community's preference for a lifestyle based on outdoor experiences;
 - incorporate integrated streetscape and public place design and art that contribute to a sense of place and community identity; and
 - (c) are accessible and legible to bicycle and pedestrian use.

10.3.2.9 Strategic Outcome 6 – Residential Development

- (1) Development in the Master Planned Area provides for:-
 - (a) an estimated minimum of 7,3196,589 dwellings to be established in the Master Planned Area; and
 - (b) an estimated maximum of 8,0516,937 dwellings to be established in the Master Planned Area.
- (2) Development in the Master Planned Area provides for residential uses that are designed to support high levels of walking, cycling and public transport use.
- (3) Development provides for an average net residential density of at least 20-18 dwellings per hectare to be achieved for urban areas within the Master Planned Area with the highest density of residential development located within and immediately surrounding the Palmview District Activity Centre and local activity centres so as to facilitate transit oriented development and provide high levels of access to infrastructure and services.
- (4) Development in the Master Planned Area provides a wide range of appropriately located and designed housing types to meet the needs of the future community, contribute to housing affordability and promote affordable living.
- (5) Development in the Master Planned Area provides for the development of a series of high quality, interconnected, walkable and transit supportive residential neighbourhoods-based on the 400 metre walkable catchments to centres identified conceptually on Other Plans Map OPM P3 (Palmview Master Planned Area Land Use Structure).

10.3.2.10 Strategic Outcome 7 – Centres and Employment

- (1) Development in the Master Planned Area supports and is consistent with the Sunshine Coast Activity Centres Network.
- (2) Development in the Master Planned Area provides for the Sippy Downs Town Centre to be established as the primary Major Regional Activity Centre servicing the communities of Sippy Downs and the urban areas within the Master Planned Area.
- (3) Development in the Master Planned Area provides for the District Activity Centre to-be:-
 - (a) <u>be</u> established as a district level centre only, providing a range of retail, business and commercial, entertainment and community facilities in conjunction with more intensive residential uses:
 - (b) have a maximum gross floor area (GFA) for all business and commercial uses of not more than 15,000m²;
 - (b)(c) be located in a central location within the Master Planned Area adjacent to the <u>public transport</u> corridor and the <u>dedicated transit, dedicated</u> bicycle and pedestrian corridor; and
 - (d) be based upon a 'main street' and 'traditional town centre' layout and design with street fronting retail layouts instead of enclosed or parking-lot dominant retail formats;
 - (e) incorporate attractive, high amenity public areas at locations that encourage and support social interaction and casual meeting; and
 - (e)(f) incorporate principles of sustainable and sub-tropical building design.
- (4) Development in the Master Planned Area provides for the District Activity Centre to be complemented by a networktwo of Local Activity Centres (not full service) that:-
 - (a) _fulfil the convenience retail, local service and community needs of one or a small cluster of neighbourhoods only; and
 - (4)(b) have a maximum gross floor area (GFA) of not more than 2,500m² each.



- (5) Development in the Master Planned Area provides for all activity centres to achieve the following:-
 - (a) be located in such a way as to achieve a high level of integration with public transport infrastructure including the dedicated transit, bicycle and pedestrian corridor and the local transit, bicycle and pedestrian corridor as well as the transit plaza, town square, and open space infrastructure;
 - (b) be located centrally within neighbourhoods in order to maximise opportunities to create walkable catchments:
 - be based upon a main street design with street fronting retail layouts instead of enclosed or parking-lot dominant retail formats;
 - (d) incorporate attractive, high amenity public areas at locations that encourage and support social interaction and casual meeting; and
 - (e) incorporate principles of sustainable and sub-tropical building design.
- (6) Development in the Master Planned Area provides for the Local Industry and Enterprise Employment Area to:-
 - (a) be established as a local employment area, primarily servicing the communities of Sippy Downs and Palmview and accommodating a range of low impact industrial industry and service industry uses and complementary business and commercial uses; and
 - (a)(b) have a maximum gross floor area (GFA) of not more than 20,000m2;-
 - (b)(c) not duplicate the range of services planned to be established within the District Activity Centre or the Sippy Downs Town Centre.

10.3.2.11 Strategic Outcome 8 – Integrated Transport

- (1) Development in the Master Planned Area is serviced by an integrated transport infrastructure network which supports transit oriented development, prioritises and promotes pedestrian, cycle and public transport modes over private vehicle use and connects the Master Planned Area to the regional transport network.
- (2) Development in the Master Planned Area provides for the integrated transport network identified conceptually and in part only on **Other Plans Map OPM P4 (Palmview Structure Plan Infrastructure Elements)** that incorporates the following:-
 - (a) the dedicated transit, bicycle and pedestrian corridor an integrated transport network effectively linking the Palmview District Activity Centre to the Sippy Downs Town Centre, and the Kawana Town Centre, the University of the Sunshine Coast and the Sunshine Coast University Hospital;
 - (b) a local transit, bicycle and pedestrian corridor linking the Palmview District Activity Centre to Kawana Town Centre, the Sunshine Coast University Hospital and the dedicated transit corridor (CAMCOS) on an alignment to be determined by Council;
 - (e)(b) an extensive and highly permeable network of local bicycle and pedestrian paths linking residential neighbourhoods with key urban open space and non-urban open space infrastructure, community facilities infrastructure and services and activity centres;
 - (d)(c) local bus loops servicing the Master Planned Area and Sippy Downs communities and providing internal and external transit connections that complement the dedicated transit, bicycle and pedestrian corridor;
 - (e)(d) the major north-south road and public transport link connecting Claymore Road to Caloundra Road and to the Caloundra City Centre, the Sunshine Coast Business and Industrial Park and the planned Caloundra South urban community;
 - (f)(e) ______the planned and appropriately sequenced connection of the Master Planned Area to Springhill Drive and Rainforest Drive to ensure no adverse impact on the effectiveness or efficiency of those this roads;
 - (g)(f) a highly permeable internal local road network which provides for local traffic circulation and servicing;
 - (h)(g) the establishment of fauna fencing and fauna crossing treatments to allow for controlled fauna movement in the Master Planned Area.
- (3) Development in the Master Planned Area is not directly connected to and is not dependent upon access to the Bruce Highway. Indirect access to the Bruce Highway via a future western service road is only to be provided once the western service road is provided as part of future upgrading of the Bruce Highway road corridor.
- (4) Development in the Master Planned Area provides for through traffic to be directed to higher order roads that traverse the eastern part of the Master Planned Area so as to maintain high levels of amenity for neighbourhoods within and immediately adjacent to the Master Planned Area.



10.3.2.12 Strategic Outcome 9 – Community Wellbeing

- (1) Development in the Master Planned Area provides for the development of an accessible, inclusive, cohesive, interactive, safe and healthy community that:-
 - is provided with a range of community facilities infrastructure and services to meet the needs of the community;
 - (b) has access to a network of community gathering spaces that are connected to the activity centres, urban open space infrastructure, non-urban open space infrastructure, community facilities infrastructure and services, public transport infrastructure and bicycle and pedestrian infrastructure:
 - (c) protects sites, places and areas of indigenous cultural heritage significance;
 - (d) incorporates the principles of crime prevention through environmental design and universal design; and
 - (e) has neighbourhoods that incorporate affordable housing and promote affordable living.
- (2) Development in the Master Planned Area provides for the community facilities infrastructure network identified conceptually and in part only on **Other Plans Map OPM P4 (Palmview Master Planned Area Infrastructure Elements)** that incorporates the following:-
 - (a) land for State government educational facilities;
 - (b) land for State government emergency services;
 - (c)(b) land for local government district and local community facilities including a branch library, community and neighbourhood centres and meeting spaces;
 - (c) land for a local government depot;
 - (d) <u>land for an Energex substation.</u>
 - (e) land for child care facilities.

10.3.2.13 Strategic Outcome 10 – Infrastructure

- (1) Development in the Master Planned Area provides for other infrastructure networks identified conceptually and in part only on **Other Plans Map OPM P4 (Palmview Master Planned Area Infrastructure Elements)** that incorporate the following:-
 - (a) integrated water eycle-management infrastructure;
 - (b) telecommunications infrastructure;
 - (c)(b) electricity infrastructure.
- (2) Development in the Master Planned Area provides for integrated water cycle management infrastructure comprising water supply infrastructure, sewer infrastructure and stormwater infrastructure that enable sustainable and innovative management of water, waste, energy and other natural resources.
- (3) Development in the Master Planned Area provides for the establishment of <u>a high quality and reliable a</u> world class, open access-telecommunications infrastructure network to homes, businesses and community buildings.
- (4) Development in the Master Planned Area provides for infrastructure and services which are designed and constructed as follows:-
 - (a) to comply with and not otherwise compromise the planned infrastructure networks and hierarchies;
 - (b) to be co-located, where reasonably practicable, with other infrastructure networks;
 - (c) to minimise the overall life cycle costs of the infrastructure and the network;
 - (d) to achieve a high level of environmental performance;
 - (d)(e) to achieve the desired standards of service;
 - (e)(f) to be provided ahead of or in conjunction with the early staginges of development.

10.3.2.14 Strategic Outcome 11 – Ecological Sustainability and Environmental Management

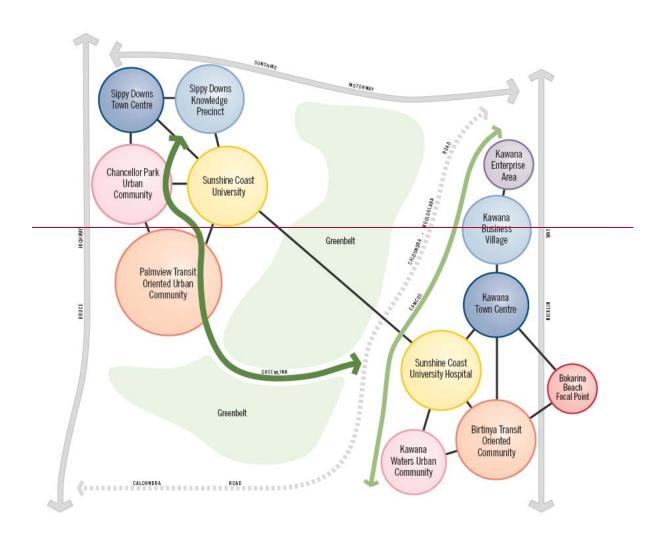
- (1) Development in the Master Planned Area occurs in a manner that minimises its ecological footprint and reflects the principles of ecologically sustainable development, by:-
 - establishing the non-urban open space infrastructure network and the urban open space infrastructure network;
 - (b) maximising opportunities for the use of bicycle, pedestrian and public transport modes;
 - (c) minimising energy consumption and promoting the use of renewable energy sources;

- (d) minimising water consumption through re-use, use of alternative sources and demand reduction measures;
- (e) protecting amenity, including impacts from air, noise and light pollution;
- (f) minimising land degradation;
- (g) protecting biodiversity;
- (h) protecting water quality including surface and ground water in the Mooloolah River National Park, the Palmview Conservation Park, the Birtinya Wetlands and the Mooloolah River and Sippy Creek riparian corridors and accommodating elements of stormwater management that are appropriate to its environmental or urban setting:
- (i) using materials that promote the sustainable use of resources;
- (j) minimising the amount of waste generated from all sources;
- (k) maintaining natural regimes for groundwater flow rates, balance and chemistry; and
- (I) preventing creation of artificial waterbodies other than those required primarily for stormwater quality treatment.
- (2) Development for excavation and filling in the Master Planned Area, other than where required to establish the limited infrastructure identified on the structure plan maps, does not occur:-
 - on land inundated by the defined flood event which is not suitable to be filled for inclusion as land for urban purposes as specifically identified on Other Plans Map OPM P2(a) (Palmview Master Planned Area Flood Prone Land); or
 - in an ecologically important area as specifically identified on Other Plans Map OPM P2(b)
 (Palmview Master Planned Area Ecologically Important Areas);

in order to:-

- (c) prevent a loss of flood storage;
- (d) prevent a loss of or change to surface and ground water flow paths;
- (e) prevent acceleration or retardation of flows;
- (f) prevent any reduction in flood warning times elsewhere in the floodplain;
- (g) prevent potential damage to property;
- (h) prevent adverse environmental impacts as a result of changes in flood characteristics;
- (i) avoid disturbance of acid sulfate soils;
- protect the environmental characteristics of sensitive downstream waterways and wetland ecosystems; and
- (k) protect the function of essential infrastructure and services existing or planned for the Master Planned Area.

Figure 10.3.1 Palmview Master Planned Area Functional Relationships



10.3.3 Master Planned Area Precincts and Sub-Precincts

10.3.3.1 Introduction

This section specifies the following:-

- (1) the precincts and sub-precincts into which the Master Planned Area is divided;
- (2) the level of assessment of development in the Master Planned Area;
- (3) the assessment criteria for development being the following:-
 - (a) applicable codes for self assessable development and development requiring code assessment in the Master Planned Area:
 - (b) the provisions of the *Sunshine Coast Planning Scheme* applicable to the Master Planned Area for development requiring impact assessment in the Master Planned Area.

10.3.3.2 Division of Master Planned Area into Precincts and Sub-precincts

The Master Planned Area is divided into the precincts and sub-precincts specified in **Table 10.3.3.2 (Structure Plan Area Precincts and Sub-precincts)** as specifically identified on **Other Plans Map OPM P7 (Palmview Master Planned Area Precincts and Sub-precincts)**.

Table 10.3.3.2 Master Planned Area Precincts and Sub-precincts

Column 1	Column 2
Precincts	Sub-precincts
Mixed Density Residential Precinct	Not Applicable
Medium Density Residential Precinct	Not Applicable
District Activity Centre Precinct	Not Applicable
Local Activity Centre Precinct	Not Applicable
Local Industry and Enterprise Employment Area	Not Applicable
Precinct	
Community Purpose Precinct	Not Applicable
Urban Open Space Precinct	Recreation Park Sub-precinct
	Sports Park Sub-precinct
Non-urban Open Space Precinct	Environmental Protection and Enhancement Sub-
	precinct
	Landscape Protection and Enhancement Sub-precinct

10.3.3.3 Tables of Assessment

10.3.3.3.1 Tables of Assessment Generally

- (1) The Tables of Assessment regulate development being a material change of use, reconfiguring a lot, building work and operational work.
- (2) The Tables of Assessment identify whether development is exempt, self assessable, assessable development requiring code assessment or assessable development requiring impact assessment.
- (3) For development being a material change of use, the Tables of Assessment also identify whether a use is:-
 - a consistent use being a use that is consistent with the intent for the precinct and intended to occur
 within the precinct;
 - (b) an inconsistent use being a use that is inconsistent with the intent for the precinct and not intended to occur within the precinct.
- (4) The Tables of Assessment also identify the following:-
 - (a) applicable codes for development requiring self assessment and code assessment;
 - (b) the provisions of the *Sunshine Coast Planning Scheme* applicable to the Master Planned Area for development requiring impact assessment.

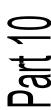


Table 10.3.3.3A Development Type and Tables of Assessment

Column 1 Sub-section	Column 2 Development Type	Column 3 Table of Assessment
10.3.3.3.2	Precinct and Sub- precinct Tables of Assessment Material Change of Use	Mixed Density Residential Precinct Table of Assessment (Table10.3.3.3B) Medium Density Residential Precinct Table of Assessment (Table 10.3.3.3C) District Activity Centre Precinct Table of Assessment (Table 10.3.3.3D) Local Activity Centre Precinct Table of Assessment (Table10.3.3.3E) Local Industry and EnterpriseEmployment Area Precinct Table of Assessment (Table 10.3.3.3F) Community Purpose Precinct Table of Assessment (Table 10.3.3.3G) Urban Open Space Precinct Table of Assessment (Table 10.3.3.3H(i) and (ii)) Non-urban Open Space Precinct Table of Assessment (Table 10.3.3.3I(i) and (iii))
10.3.3.3	Other Tables of Assessment Reconfiguring a Lot Building Work Operational Work	Reconfiguring a Lot Table of Assessment (Table 10.3.3.3J) Building Work Table of Assessment (Table10.3.3.3K) Operational Work Table of Assessment (Other than Placing an Advertising Device on Premises (Table 10.3.3.3L) Operational Work Table of Assessment (Where Placing an Advertising Device on Premises (Table 10.3.3.3M)

10.3.3.3.2 Tables of Assessment for Material Change of Use

Table 10.3.3.3B Mixed Density Residential Precinct Table of Assessment

 Development identified in a table of assessment as self assessable or code assessable that exceeds the height limits specified in the Palmview structure plan area code as applicable to the site is impact assessable except where the Sustainable Planning Regulation 2009 specifies a different level of assessment. 		
Column1	Column 2	Column 3
Defined Use	Level of Assessment	Assessment Criteria
Residential activities		
Community residence (Consistent Use)	Self assessable	Palmview structure plan Community residence code
Dual occupancy (Consistent use)	Code Self assessable	Palmview structure plan area code Dual occupancy code
Dwelling house (Consistent use)	Self assessable	Palmview structure plan Dwelling house code area code
Dwelling unit (Consistent use)	Code assessable	Palmview structure plan area code Multi unit residential uses code
Multiple dwelling (Consistent use)	Code assessable	Palmview structure plan area code Multi unit residential uses code
Residential care facility (Consistent use)	Code assessable	Palmview structure plan area code
Retirement facility (Consistent use)	Code assessable	Palmview structure plan
All other defined uses in the residential activity group (Inconsistent use if tourist park,	Impact assessable	Palmview Structure Plan Sunshine Coast Planning Scheme as applicable to the Master Planned Area

MIXED DENSITY RESIDENTIAL PRECINCT (MATERIAL CHANGE OF USE)

MIXED DENSITY RESIDENTIAL PRECINCT (MATERIAL CHANGE OF USE)

Column1	Column 2	Column 3
Defined Use	Level of Assessment	Assessment Criteria
nature based tourism or relocatable home park)		
Business activities		
Home based business if for a home office.	Exempt	
(Consistent use) Home based business if:- (a) not for a home office; and (b) not involving a high impact home based business activity. (Consistent use)	Self assessable	Home based business code
Home based business if not otherwise specified. (Inconsistent use)	Impact assessable	Palmview Structure Plan Sunshine Coast Planning Scheme as applicable to the Master Planned Area
Sales office (Consistent use)	Self assessable	Palmview structure plan area code Sales office code
Shop if for a corner store. (Consistent use)	Code assessable	Palmview structure plan area code Business uses and centre design code
Shop if not otherwise specified. (Inconsistent use)	Impact assessable	Palmview Structure Plan Sunshine Coast Planning Scheme as applicable to the Master Planned Area
All other defined uses in the business activity group (Inconsistent use)	Impact assessable	Palmview Structure Plan Sunshine Coast Planning Scheme as applicable to the Master Planned Area
Industrial activities		
All defined uses in the industrial activity group (Inconsistent use)	Impact assessable	Palmview Structure Plan Sunshine Coast Planning Scheme as applicable to the Master Planned Area
Community activities		
Child care centre (Consistent use)	Code assessable	Palmview structure plan
Community care centre (Consistent use)	Code assessable	Palmview structure plan
Community use if:- (a) located on council owned or controlled land; and (b) undertaken by or on behalf of the council.	Exempt	
Community use if not otherwise specified (Consistent use)	Code assessable	Palmview structure plan area code
Emergency services (Consistent use)	Code assessable	Palmview structure plan area code
		Palmview Structure Plan
All other defined uses in the community activity group (Inconsistent use if cemetery, crematorium or hospital)	Impact assessable	Sunshine Coast Planning Scheme as applicable to the Master Planned Area
community activity group (Inconsistent use if cemetery, crematorium or hospital) Sport and recreation activities		Sunshine Coast Planning Scheme as applicable to the
community activity group (Inconsistent use if cemetery, crematorium or hospital) Sport and recreation activities Park	Impact assessable Exempt	Sunshine Coast Planning Scheme as applicable to the
community activity group (Inconsistent use if cemetery, crematorium or hospital) Sport and recreation activities Park (Consistent use) All other defined uses in the sport and recreation activity group		Sunshine Coast Planning Scheme as applicable to the Master Planned Area Palmview Structure Plan Sunshine Coast Planning Scheme as applicable to the
community activity group (Inconsistent use if cemetery, crematorium or hospital) Sport and recreation activities Park (Consistent use) All other defined uses in the sport	Exempt	Sunshine Coast Planning Scheme as applicable to the Master Planned Area

MIXED DENSITY RESIDENTIAL PRECINCT (MATERIAL CHANGE OF USE)

 Development identified in a table of assessment as self assessable or code assessable that exceeds the height limits specified in the Palmview structure plan area code as applicable to the site is impact assessable except where the Sustainable Planning Regulation 2009 specifies a different level of assessment.

Column1	Column 2	Column 3	
Defined Use	Level of Assessment	Assessment Criteria	
Other activities			
Utility installation if for a local utility, (Consistent use)	Exempt		
Utility installation if not otherwise specified. (Inconsistent use)	Impact assessable	Palmview Structure Plan Sunshine Coast Planning Scheme as applicable to the Master Planned Area	
All other defined uses in the other activity group (Inconsistent use)	Impact assessable	Palmview Structure Plan Sunshine Coast Planning Scheme as applicable to the Master Planned Area	
Undefined uses			
Any use not defined in Schedule 1 (Definitions) (Inconsistent use)	Impact assessable	Palmview Structure Plan Sunshine Coast Planning Scheme as applicable to the Master Planned Area	

Table 10.3.3.3C Medium Density Residential Precinct Table of Assessment

MEDIUM DENSITY RESIDENTIAL PRECINCT (MATERIAL CHANGE OF USE)

Column1	Column 2	Column 3
Defined Use	Level of Assessment	Assessment Criteria
Residential activities		
Caretaker's accommodation (Consistent use)	Code assessable	Palmview structure plan area code Caretaker's accommodation code Nuisance code Transport and parking code
Community residence (Consistent use)	Self assessable	Palmview structure plan Community residence code
Dual occupancy (Consistent use)	Code assessable	Palmview structure plan area code Dual occupancy code
<u>Dwelling house</u> (<u>Consistent use</u>)	Self assessable	Palmview structure plan area code Dwelling house code
Dwelling unit (Consistent use)	Code assessable	Palmview structure plan area code Multi unit residential uses code Prescribed other development codes
Multiple dwelling (Consistent use)	Code assessable	Palmview structure plan area code Multi unit residential uses code
Residential care facility (Consistent use)	Code assessable	Palmview structure plan area code development codes Residential care and retirement facility code
Retirement facility (Consistent use)	Code assessable	Palmview structure plan area code development codes Residential care and retirement facility code
Rooming accommodation (Consistent use)	Code assessable	Palmview structure plan
Short term accommodation (Consistent use)	Code assessable	Palmview structure plan area code development codes Multi unit residential uses code
All other defined uses in the residential activity group (Inconsistent use if dwelling house, tourist park, relocatable home park, or	Impact assessable	Palmview Structure Plan Sunshine Coast Planning Scheme as applicable to the Master Planned Area

MEDIUM DENSITY RESIDENTIAL PRECINCT (MATERIAL CHANGE OF USE)

Column1	Column 2	Column 3
Defined Use	Level of Assessment	Assessment Criteria
nature based tourism)		
Business activities		
Home based business if for a home	Exempt	
office.		
(Consistent use)	0.11	
Home based business if:- (a) not for a home office; and	Self assessable	Home based business
(b) not involving a high impact home		code
based business activity.		
(Consistent use)		
Home based business if not	Impact assessable	Palmview Structure Plan
otherwise specified.		Sunshine Coast Planning Scheme as applicable to the
(Inconsistent use)		Master Planned Area
Sales office	Self assessable	Palmview structure plan
(Consistent Use)		area code
Chan if for a corner store	Code coccedele	Sales office code
Shop if for a corner store. (Consistent use)	Code assessable	Palmview structure plan Prescribed other development codes
(Consistent use)		Business uses and
		centre design code
Shop if not otherwise specified.	Impact assessable	Palmview Structure Plan
(Inconsistent use)	past assessable	Sunshine Coast Planning Scheme as applicable to the
,		Master Planned Area
All other defined uses in the	Impact assessable	Palmview Structure Plan
business activity group		Sunshine Coast Planning Scheme as applicable to the
(Inconsistent use)		Master Planned Area
Industrial activities	I	T
All defined uses in the industrial	Impact assessable	Palmview Structure Plan
activity group (Inconsistent use)		Sunshine Coast Planning Scheme as applicable to the Master Planned Area
Community activities		Waster Flammed Area
Child care centre	Code assessable	Palmview structure plan
(Consistent use)		area code development codes
,		Child care centre code
Community care centre	Code assessable	Palmview structure plan
(Consistent use)		area code development codes
		Community activities
		code
Community use if:-	Exempt	
(a) located on council owned or controlled land; and		
(b) undertaken by or on behalf of the		
council.		
Community use if not otherwise	Code assessable	Palmview structure plan
Community use if not otherwise specified	Code assessable	Palmview structure plan area code Prescribed other development codes
	Code assessable	
specified (Consistent use)		area code development codes Community activities code
specified (Consistent use) Emergency services	Code assessable Code assessable	area code development codes Community activities code Palmview structure plan Prescribed other
specified (Consistent use)		area code development codes Community activities code Palmview structure plan area code development codes
specified (Consistent use) Emergency services		area code Community activities code Palmview structure plan area code Community activities Prescribed other development codes development codes
specified (Consistent use) Emergency services (Consistent use)	Code assessable	area code Community activities code Palmview structure plan area code Community activities code Prescribed other development codes code
specified (Consistent use) Emergency services (Consistent use) All defined uses in the community		area code Community activities code Palmview structure plan area code Community activities code Palmview Structure Plan Prescribed other development codes Palmview Structure Plan
specified (Consistent use) Emergency services (Consistent use)	Code assessable	area code Community activities code Palmview structure plan area code Community activities code Palmview Structure Plan Sunshine Coast Planning Scheme as applicable to the
specified (Consistent use) Emergency services (Consistent use) All defined uses in the community activity group	Code assessable	area code Community activities code Palmview structure plan area code Community activities code Palmview Structure Plan Prescribed other development codes Palmview Structure Plan
specified (Consistent use) Emergency services (Consistent use) All defined uses in the community activity group (Inconsistent use if cemetery,	Code assessable	area code Community activities code Palmview structure plan area code Community activities code Palmview Structure Plan Sunshine Coast Planning Scheme as applicable to the
specified (Consistent use) Emergency services (Consistent use) All defined uses in the community activity group (Inconsistent use if cemetery, crematorium or hospital)	Code assessable	area code Community activities code Palmview structure plan area code Community activities code Palmview Structure Plan Sunshine Coast Planning Scheme as applicable to the
specified (Consistent use) Emergency services (Consistent use) All defined uses in the community activity group (Inconsistent use if cemetery, crematorium or hospital) Sport and recreation activities Park (Consistent use)	Code assessable Impact assessable Exempt	area code Community activities code Palmview structure plan area code Community activities code Community activities code Palmview Structure Plan Sunshine Coast Planning Scheme as applicable to the Master Planned Area
specified (Consistent use) Emergency services (Consistent use) All defined uses in the community activity group (Inconsistent use if cemetery, crematorium or hospital) Sport and recreation activities Park (Consistent use) All other defined uses in the sport	Code assessable Impact assessable	area code Community activities code Palmview structure plan area code Community activities code Community activities code Palmview Structure Plan Sunshine Coast Planning Scheme as applicable to the Master Planned Area Palmview Structure Plan Palmview Structure Plan
specified (Consistent use) Emergency services (Consistent use) All defined uses in the community activity group (Inconsistent use if cemetery, crematorium or hospital) Sport and recreation activities Park (Consistent use) All other defined uses in the sport and recreation activity	Code assessable Impact assessable Exempt	area code Community activities code Palmview structure plan area code Community activities code Community activities code Palmview Structure Plan Sunshine Coast Planning Scheme as applicable to the Master Planned Area Palmview Structure Plan Sunshine Coast Planning Scheme as applicable to the Master Planned Area
specified (Consistent use) Emergency services (Consistent use) All defined uses in the community activity group (Inconsistent use if cemetery, crematorium or hospital) Sport and recreation activities Park (Consistent use) All other defined uses in the sport and recreation activity (Inconsistent use)	Code assessable Impact assessable Exempt	area code Community activities code Palmview structure plan area code Community activities code Community activities code Palmview Structure Plan Sunshine Coast Planning Scheme as applicable to the Master Planned Area Palmview Structure Plan Palmview Structure Plan
specified (Consistent use) Emergency services (Consistent use) All defined uses in the community activity group (Inconsistent use if cemetery, crematorium or hospital) Sport and recreation activities Park (Consistent use) All other defined uses in the sport and recreation activity (Inconsistent use) Rural activities	Code assessable Impact assessable Exempt Impact assessable	area code Community activities code Palmview structure plan area code Community activities code Community activities code Palmview Structure Plan Sunshine Coast Planning Scheme as applicable to the Master Planned Area Palmview Structure Plan Sunshine Coast Planning Scheme as applicable to the Master Planned Area
specified (Consistent use) Emergency services (Consistent use) All defined uses in the community activity group (Inconsistent use if cemetery, crematorium or hospital) Sport and recreation activities Park (Consistent use) All other defined uses in the sport and recreation activity (Inconsistent use)	Code assessable Impact assessable Exempt	area code Community activities code Palmview structure plan area code Community activities code Community activities code Palmview Structure Plan Sunshine Coast Planning Scheme as applicable to the Master Planned Area Palmview Structure Plan Sunshine Coast Planning Scheme as applicable to the Master Planned Area

MEDIUM DENSITY RESIDENTIAL PRECINCT (MATERIAL CHANGE OF USE)

 Development identified in a table of assessment as self assessable or code assessable that exceeds the height limits specified in the Palmview structure plan area code as applicable to the site is impact assessable except where the Sustainable Planning Regulation 2009 specifies a different level of assessment.

Column1	Column 2	Column 3	
Defined Use	Level of Assessment	Assessment Criteria	
(Inconsistent use)		Master Planned Area	
Other activities			
Utility installation if for a local utility. (Consistent use)	Exempt		
Utility installation if not otherwise specified. (Inconsistent use)	Impact assessable	Palmview Structure Plan Sunshine Coast Planning Schemeas applicable to the Master Planned Area	
All other defined uses in the other activity group (Inconsistent use)	Impact assessable	Palmview Structure Plan Sunshine Coast Planning Scheme as applicable to the Master Planned Area	
Undefined uses			
Any use not defined in Schedule 1 (Definitions) (Inconsistent use)	Impact assessable	Palmview Structure Plan Sunshine Coast Planning Scheme as applicable to the Master Planned Area	

Table 10.3.3.3D District Activity Centre Precinct Table of Assessment

DISTRICT ACTIVITY CENTRE PRECINCT (MATERIAL CHANGE OF USE)

 Development identified in a table of assessment as self assessable or code assessable that exceeds the height limits specified in the Palmview structure plan area code as applicable to the site is impact assessable except where the Sustainable Planning Regulation 2009 specifies a different level of assessment.

Column1	Column 2	Column 3
Defined Use	Level of Assessment	Assessment Criteria
Residential activities		
Caretaker's accommodation (Consistent use)	Code assessable	 Palmview structure plan area code Caretaker's accommodation code Nuisance code Transport and parking code
Dual occupancy if forming part of a mixed use building and located above ground storey. (Consistent use)	Code assessable	Palmview structure plan codeDual occupancy code
Dual occupancy if not otherwise specified. (Inconsistent use)	Impact assessable	 Palmview Structure Plan Sunshine Coast Planning Scheme as applicable to the Master Planned Area
Dwelling unit (Consistent use)	Code assessable	 Palmview structure plan area code Multi unit residential uses code Prescribed other development codes
Multiple dwelling (Consistent use)	Code assessable	 Palmview structure plan area code Multi unit residential uses code Prescribed development codes
Residential care facility (Consistent use)	Code assessable	 Palmview structre plan area code Residential care and retirement facility code Prescribed other development codes
Rooming accommodation (Consistent use)	Code assessable	Palmview structure plan area code development codes Multi unit residential uses code
Short term accommodation (Consistent use)	Code assessable	 Palmview structure plan area code Multi unit residential uses code Prescribed development codes
All other defined uses in the residential activity group (Inconsistent use if dwelling house, tourist park, relocatable home park or nature based tourism)	Impact assessable	 Palmview Structure Plan Sunshine Coast Planning Scheme as applicable to the Master Planned Area
Business activities		
Adult store	Code assessable	Palmview structure plan Prescribed other

DISTRICT ACTIVITY CENTRE PRECINCT (MATERIAL CHANGE OF USE)

		es a different level of assessment.
Column1	Column 2	Column 3
Defined Use	Level of Assessment	Assessment Criteria
(Consistent use)		area code development codes Business uses and centre design code
Food and drink outlet if not incorporating a drive through facility and in an existing building. (Consistent use)	Self assessable	Palmview structure plan area code Business uses and centre design code Palmview structure plan development codes Prescribed other development codes
Food and drink outlet if not incorporating a drive through facility. (Consistent use)	Code assessable	Palmview structure plan area code Business uses and centre design code Prescribed development codes
Food and drink outlet if not otherwise specified. (Inconsistent use)	Impact assessable	Palmview Structure Plan Sunshine Coast Planning Scheme as applicable to the Master Planned Area
Function facility (Consistent use)	Code assessable	Palmview structure plan area code development codes Business uses and centre design code
Garden centre (Consistent use)	Code assessable	Palmview structure plan area code
Hardware and trade supplies if not exceeding a gross leasable—floor area of 300m ² . (Consistent use)	Code assessable	 Palmview structure plan area code Business uses and centre design code Prescribed development codes
Hardware and trade supplies if not otherwise specified. (Inconsistent use)	Impact assessable	Palmview Structure Plan Sunshine Coast Planning Scheme as applicable to the Master Planned Area
Health care services (Consistent use)	Code assessable	 Palmview structure plan area code Business uses and centre design code Prescribed development codes
Home based business if for a home office. (Consistent use)	Exempt	
Home based business if:- (a) not for a home office; and (b) not involving a high impact home based business activity. (Consistent use)	Self assessable	Home based business code
Home based business if not otherwise specified. (Inconsistent use)	Impact assessable	Palmview Structure Plan Sunshine Coast Planning Scheme as applicable to the Master Planned Area
Hotel (Consistent use)	Code assessable	 Palmview structure plan area code Business uses and centre design code Palmview structure plan area code Business uses and centre design code Prescribed other development codes
Market if conducted by a not-for- profit organisation on Council owned or controlled land. (Consistent use)	Exempt	
Market if not otherwise specified. (Consistent use)	Impact assessable	 Palmview Structure Plan Sunshine Coast Planning Scheme as applicable to the Master Planned Area
Office (Consistent use)	Code assessable	Palmview structure plan area code development codes Business uses and centre design code
Sales office (Consistent use)	Self assessable	Palmview structure plan area code Sales office code

DISTRICT ACTIVITY CENTRE PRECINCT (MATERIAL CHANGE OF USE)

Column1	Column 2	Column 3
Defined Use	Level of Assessment	Assessment Criteria
Shop if in an existing building.	Self assessable	Business uses and • Transport and parking
(Consistent use)	Con acceptable	centre design code code
Shop if not otherwise specified.	Code assessable	Palmview structure plan Prescribed other
(Consistent use)	Code assessable	
(Consistent use)		·
		Business uses and
01		centres design code
Shopping centre	Code assessable	Palmview structure plan
(Consistent use)		area code development codes
		Business uses and
		centre design code
Theatre if not for a cinema.	Code assessable	Palmview structure plan Prescribed othe
(Consistent use)		area code development codes
		Business uses and
		centre design code
Theatre if not otherwise specified.	Impact assessable	Palmview Structure Plan
(Inconsistent use)	,	Sunshine Coast Planning Scheme as applicable to the
(mooneletent doo)		Master Planned Area
Veterinary services	Code assessable	
	Code assessable	Palmview structure plan Prescribed other development codes
(Consistent use)		area code development codes
		Business uses and
		centre design code
All other defined uses in the	Impact assessable	Palmview Structure Plan
business activity group		Sunshine Coast Planning Scheme as applicable to the
(Inconsistent use if other than a		Master Planned Area
service station or car wash)		
Industrial activities		
Service industry	Code assessable	Palmview structure plan Prescribed other
(Consistent use)		area code development codes
(Consistent dos)		Industry uses code
All other defined uses in the	Impact acceptable	
	Impact assessable	Palmview Structure Plan
industrial activity group		Sunshine Coast Planning Scheme as applicable to the
(Inconsistent use))		Master Planned Area
Community activities		
Child care centre	Code assessable	Palmview structure plan Prescribed other
(Consistent use)		area code development codes
		Child care centre code
Community care centre	Code assessable	Palmview structure plan Prescribed other
(Consistent use)		area code development codes
,		Community activities
		code
Community use if:-	Exempt	0000
(a) located on council owned or	Exempt	
controlled land; and		
(b) undertaken by or on behalf of		
• •		
the council.	Code correcti	Delevident etwice of a Direct Co.
Community use if not otherwise	Code assessable	Palmview structure plan
specified		area code development codes
(Consistent use)		Community activities
		code
Educational establishment	Code assessable	Palmview structure plan Prescribed other
(Consistent use)		area code development codes
,		Community activities
		code
Emergency services	Code assessable	Palmview structure plan Prescribed other
	Couc assessable	area code development codes
(Consistant use)		· ·
(Consistent use)		Community activities
(Consistent use)		code
,		
Place of worship	Code assessable	Palmview structure plan Prescribed other
,	Code assessable	Palmview structure plan area code Prescribed other development codes
Place of worship	Code assessable	
Place of worship	Code assessable	area code development codes • Community activities
Place of worship (Consistent use)		area code development codes Community activities code
Place of worship (Consistent use) All other defined uses in the	Code assessable Impact assessable	area code development codes Community activities code Palmview Structure Plan
Place of worship (Consistent use)		area code development codes Community activities code

DISTRICT ACTIVITY CENTRE PRECINCT (MATERIAL CHANGE OF USE)

 Development identified in a table of assessment as self assessable or code assessable that exceeds the height limits specified in the Palmview structure plan area code as applicable to the site is impact assessable except where the Sustainable Planning Regulation 2009 specifies a different level of assessment.

Column1	Column 2	Column 3
Defined Use	Level of Assessment	Assessment Criteria
Club (Consistent use)	Code assessable	Palmview structure plan area code Sport and recreation uses code Prescribed development codes
Indoor sport and recreation (Consistent use)	Code assessable	 Palmview structure plan area code Sport and recreation uses code Prescribed other development codes
Park (Consistent use)	Exempt	
All other defined uses in the sport and recreation activity group (Inconsistent Use)	Impact assessable	Palmview Structure Plan Sunshine Coast Planning Scheme as applicable to the Master Planned Area
Rural activities		
All defined uses in the rural activity group (Inconsistent use)	Impact assessable	Palmview Structure Plan Sunshine Coast Planning Scheme as applicable to the Master Planned Area
Other activities		
Utility installation if for a local utility. (Consistent use)	Exempt	
Utility installation if not otherwise specified. (Inconsistent use)	Impact assessable	Palmview Structure Plan Sunshine Coast Planning Scheme as applicable to the Master Planned Area
All other defined uses in the other activity group (Inconsistent use if air services, major electricity infrastructure, port services or renewable energy facility)	Impact assessable	Palmview Structure Plan Sunshine Coast Planning Scheme as applicable to the Master Planned Area
Undefined uses		
Any use not defined in Schedule 1 (Definitions) (Inconsistent use)	Impact assessable	 Palmview Structure Plan Sunshine Coast Planning Scheme as applicable to the Master Planned Area

Table 10.3.3.3E Local Activity Centre Precinct Table of Assessment

LOCAL ACTIVITY CENTRE PRECINCT (MATERIAL CHANGE OF USE)

 Development identified in a table of assessment as self assessable or code assessable that exceeds the height limits specified in the Palmview structure plan area code as applicable to the site is impact assessable except where the Sustainable Planning Regulation 2009 specifies a different level of assessment.

Column1	Column 2	Column 3
Defined Use	Level of Assessment	Assessment Criteria
Residential activities		
Caretaker's accommodation (Consistent use)	Code assessable	Palmview structure plan area code Caretaker's accommodation code Nuisance code Transport and parking code
Dual occupancy if forming part of a mixed use building and located above ground storey. (Consistent use)	Code assessable	Palmview structure plan code Dual occupancy code
Dual occupancy if not otherwise specified. (Inconsistent use)	Impact assessable	Palmview Structure Plan Sunshine Coast Planning Scheme as applicable to the Master Planned Area
Dwelling unit (Consistent use)	Code assessable	Palmview structure plan area code Multi unit residential uses code
Multiple dwelling (Consistent use)	Code assessable	Palmview structure plan area code

Column1	Column 2	Column 3	
Defined Use	Level of Assessment	Assessment Criteria	
		uses code	
Short term accommodation (Consistent use)	Code assessable	Palmview structure plan area code development codes Multi unit residential uses code	
All other defined uses in the residential activity group (Inconsistent use if for a dwelling house, tourist park, relocatable home park, resort complex or nature based tourism)	Impact assessable	 Palmview Structure Plan Sunshine Coast Planning Scheme as applicable to the Master Planned Area 	
Business activities			
Food and drink outlet if not incorporating a drive through facility (Consistent use)	Code assessable	 Palmview structure plan area code Business uses and centre design code Prescribed development codes 	
Food and drink outlet if not otherwise specified. (Inconsistent use)	Impact assessable	Palmview Structure Plan Sunshine Coast Planning Scheme as applicable to the Master Planned Area	
Garden centre (Consistent use)	Code assessable	 Palmview structure plan area code Business uses and centre design code Prescribed development codes 	
Hardware and trade supplies if not exceeding a gross leasable—floor area of 300m ² . (Consistent use)	Code assessable	Palmview structure plan area code development codes Business uses and centre design code	
Hardware and trade supplies if not otherwise specified. (Inconsistent use)	Impact assessable	Palmview Structure Plan Sunshine Coast Planning Scheme as applicable to the Master Planned Area	
Health care services (Consistent use)	Code assessable	Palmview structure plan area code development codes Business uses and centre design code	
Home based business if for a home office. (Consistent use)	Exempt		
Home based business if:- (a) not for a home office; and (b) not involving a high impact home based business activity. (Consistent use)	Self assessable	Home based business code	
Home based business if not otherwise specified. (Inconsistent use)	Impact assessable	Palmview Structure Plan Sunshine Coast Planning Scheme as applicable to the Master Planned Area	
Hotel (Consistent use)	Code assessable	 Palmview structure plan area code Business uses and centre design code Palmview structure plan area code Business uses and centre design code Prescribed other development codes 	
Market if conducted by a not-for- profit organisation on Council owned or controlled land. (Consistent use)	Exempt		
Market if not otherwise specified. (Consistent use)	Impact assessable	Palmview Structure Plan Sunshine Coast Planning Scheme as applicable to the Master Planned Area	
Office (Consistent use)	Code assessable	Palmview structure plan area code Business uses and centre design code Palmview structure plan development codes	
Sales office (Consistent use)	Self assessable	Palmview structure plan area code	

Column1	Column 2	Column 3
Defined Use	Level of Assessment	Assessment Criteria
		Sales office code
Shop if in an existing building. (Consistent use)	Self assessable	Business uses and • Transport and parking centre design code code
Shop if not otherwise specified. (Consistent use)	Code assessable	 Palmview structure plan area code Business uses and centre design code Prescribed development codes
Shopping centre (Consistent use)	Code assessable	Palmview structure plan area code development codes Business uses and centre design code
Veterinary services (Consistent use)	Code assessable	 Palmview structure plan area code Business uses and centre design code Prescribed development codes
All other defined uses in the business activity group (Inconsistent use if other than function facility)	Impact assessable	 Palmview Structure Plan Sunshine Coast Planning Scheme as applicable to the Master Planned Area
Industrial activities		
Service industry (Consistent use)	Code assessable	 Palmview structure plan area code Industry uses code Prescribed development codes
All other defined uses in the industrial activity group (Inconsistent use)	Impact assessable	 Palmview Structure Plan Sunshine Coast Planning Scheme as applicable to the Master Planned Area
Community activities		made: Hamba Fire
Child care centre	Code assessable	Palmview structure plan
(Consistent use)		area code development codes • Child care centre code
Community care centre (Consistent use)	Code assessable	 Palmview structure plan area code Community activities code Prescribed development codes
Community use if:- (a) located on council owned or controlled land; and (b) undertaken by or on behalf of the council.	Exempt	
Community use if not otherwise specified. (Consistent use)	Code assessable	Palmview structure plan area code Community activities code
Emergency services (Consistent use)	Code assessable	Palmview structure plan area code Community activities code
All other defined uses in the community activity group (Inconsistent use if cemetery, crematorium or hospital)	Impact assessable	 Palmview Structure Plan Sunshine Coast Planning Scheme as applicable to the Master Planned Area
Sport and recreation activities		
Park (Consistent use)	Exempt	
All other defined uses in the sport and recreation activity group (Inconsistent use if major sport, recreation and entertainment, motor sport facility or outdoor sport and recreation)	Impact assessable	 Palmview structure plan Sunshine Coast Planning Scheme as applicable to the Master Planned Area
Rural activities		
All defined uses in the rural	Impact assessable	Palmview Structure Plan

LOCAL ACTIVITY CENTRE PRECINCT (MATERIAL CHANGE OF USE)

 Development identified in a table of assessment as self assessable or code assessable that exceeds the height limits specified in the Palmview structure plan area code as applicable to the site is impact assessable except where the Sustainable Planning Regulation 2009 specifies a different level of assessment.

Column1	Column 2	Column 3
Defined Use	Level of Assessment	Assessment Criteria
(Inconsistent use)		Master Planned Area
Other activities		
Utility installation if for a local utility. (Consistent use)	Exempt	
Utility installation if not otherwise specified. (Inconsistent use)	Impact assessable	Palmview Structure Plan Sunshine Coast Planning Scheme as applicable to the Master Planned Area
All other defined uses in the other activity group (Inconsistent use if air services, major electricity infrastructure, port services or renewable energy facility)	Impact assessable	Palmview Structure Plan Sunshine Coast Planning Scheme as applicable to the Master Planned Area
Undefined uses		
Any use not defined in Schedule 1 (Definitions) (Inconsistent use)	Impact assessable	Palmview Structure Plan Sunshine Coast Planning Scheme as applicable to the Master Planned Area

Table 10.3.3.3F Local Industry and Enterprise Employment Area Precinct Table of Assessment

LOCAL INDUSTRY AND ENTERPRISEEMPLOYMENT AREA PRECINCT (MATERIAL CHANGE OF USE)

 Development identified in a table of assessment as self assessable or code assessable that exceeds the height limits specified in the Palmview structure plan area code as applicable to the site is impact assessable except where the Sustainable Planning Regulation 2009 specifies a different level of assessment.

Column1	Column 2	Column 3
Defined Use	Level of Assessment	Assessment Criteria
Residential activities		
Caretaker's accommodation (Consistent use)	Code assessable	 Palmview structure plan area code Caretaker's accommodation code Nuisance code Transport and parking code
All other defined uses in the residential activity group (Inconsistent use)	Impact assessable	 Palmview Structure Plan Sunshine Coast Planning Scheme as applicable to the Master Planned Area
Business activities Car wash	Code assessable	Delawiew structure also Described sther
(Consistent use)	Code assessable	 Palmview structure plan area code Business uses and centre design code Prescribed development codes
Food and drink outlet if:- (a) having a gross leasable floor area not exceeding 100m2; (b) not involving a drive through facility; and (c) not involving a food and drink outlet that requires a liquor licence. (Consistent use)	Code assessable	Palmview structure plan area code Business uses and centre design code Prescribed development codes development codes
Food and drink outlet if not otherwise specified. (Inconsistent use)	Impact assessable	Palmview Structure Plan Sunshine Coast Planning Scheme as applicable to the Master Planned Area
Garden centre (Consistent use)	Code assessable	Palmview structure plan area code development codes Business uses and centre design code
Hardware and trade supplies if not exceeding a gross floor area of 300m ² . (Consistent use)	Code assessable	 Palmview structure plan area code Business uses and centre design code Prescribed other development codes
Office if located above the ground storey.	Code assessable	Palmview structure plan area code Prescribed other development codes

LOCAL INDUSTRY AND ENTERPRISE EMPLOYMENT AREA PRECINCT (MATERIAL CHANGE OF USE)

Column1	Column 2	Column 3
Defined Use	Level of Assessment	Assessment Criteria
(Consistent use)		Business uses and
(Consistent dee)		centre design code
Office if not otherwise specified	Impact assessable	Palmview Structure Plan
(Inconsistent use)		Sunshine Coast Planning Scheme as applicable to the
,		Master Planned Area
Outdoor sales	Code assessable	Palmview structure plan
(Consistent use)		area code development codes
		Business uses and
		centre design code
Sales office	Self assessable	Palmview structure plan Sales office code
(Consistent use)		area code
Service station	Code assessable	Palmview structure plan Prescribed othe
(Consistent use)		area code development codes
		Service station code
Veterinary services	Code assessable	Palmview structure plan Prescribed othe
(Consistent use)		area code development codes
		Business uses and
		centre design code
All other defined uses in the	Impact assessable	Palmview Structure Plan
business activity group		Sunshine Coast Planning Scheme as applicable to the
(Inconsistent use if other than a agricultural supplies store, funeral		Master Planned Area
parlour or hardware and trade		
supplies)		
Industrial activities		
Bulk landscape supplies	Code assessable	Palmview structure plan
(Consistent use)		area code development codes
(Industry uses code
Low impact industry	Code assessable	Palmview structure plan Prescribed othe
(Consistent use)		area code development codes
(Industry uses code
Research and technology	Code assessable	Palmview structure plan
industry		area code development codes
(Consistent use)		Industry uses code
Service industry	Code assessable	Palmview structure plan
(Consistent use)		area code development codes
		Industry uses code
Warehouse	Code assessable	Palmview structure plan Prescribed othe
(Consistent use)		area code development codes
		Industry uses code
All other defined uses in the	Impact assessable	Palmview Structure Plan
industrial activity group		Sunshine Coast Planning Scheme as applicable to the
(Inconsistent use if extractive		Master Planned Area
industry, high impact industry,		
marine industry, medium impact		
industry or special industry) Community activities		
Child care centre	Code assessable	Palmview structure plan
(Consistent use)	COUE assessable	Palmview structure plan Prescribed othe development codes
(Condition add)		Child care centre code
Community use if:-	Exempt	- Online care certife code
(a) located on council owned or	Licinpt	
controlled land; and		
(b) undertaken by or on behalf of		
the council.		
Community use if not otherwise	Code assessable	Palmview structure plan
specified		area code development codes
(Consistent use)		Community activities
· 		code
Emergency services	Code assessable	Palmview structure plan Prescribed othe
		area code development codes
(Consistent use)		·
(Consistent use)		Community activities
,		Community activities code
(Consistent use) All other defined uses in the	Impact assessable	,



LOCAL INDUSTRY AND ENTERPRISE EMPLOYMENT AREA PRECINCT (MATERIAL CHANGE OF USE)

 Development identified in a table of assessment as self assessable or code assessable that exceeds the height limits specified in the Palmview structure plan area code as applicable to the site is impact assessable except where the Sustainable Planning Regulation 2009 specifies a different level of assessment.

Column1	Column 2	Column 3
Defined Use	Level of Assessment	Assessment Criteria
(Inconsistent use if cemetery, community care centre or hospital)		Master Planned Area
Sport and recreation activities		
Indoor sport and recreation (Consistent use)	Code assessable	Palmview structure plan area code development codes Sport and recreation uses code
Park (Consistent use)	Exempt	
All other defined uses in the sport and recreation activity group (Inconsistent use)	Impact assessable	Palmview Structure Plan Sunshine Coast Planning Scheme as applicable to the Master Planned Area
Rural activities		
All defined uses in the rural activity group (Inconsistent use)	Impact assessable	Palmview Structure Plan Sunshine Coast Planning Scheme as applicable to the Master Planned Area
Other activities	l <u> </u>	
Utility installation if for a local utility.	Exempt	
Utility installation if not otherwise specified.	Impact assessable	Palmview Structure Plan Sunshine Coast Planning Scheme as applicable to the Master Planned Area
All other defined uses in the other activity group (Inconsistent use if air services, parking station, port services or renewable energy facility)	Impact assessable	Palmview Structure Plan Sunshine Coast Planning Scheme as applicable to the Master Planned Area
Undefined uses		
Any use not defined in Schedule 1 (Definitions) (Inconsistent use)	Impact assessable	Palmview Structure Plan Sunshine Coast Planning Scheme as applicable to the Master Planned Area

Table 10.3.3.3G Community Purpose Precinct Table of Assessment

COMMUNITY PURPOSE PRECINCT (MATERIAL CHANGE OF USE)

 Development identified in a table of assessment as self assessable or code assessable that exceeds the height limits specified in the Palmview structure plan area code as applicable to the site is impact assessable except where the Sustainable Planning Regulation 2009 specifies a different level of assessment.

		es a different level of assessment.
Column1	Column 2	Column 3
Defined Use	Level of Assessment	Assessment Criteria
Residential activities		
Caretaker's accommodation (Consistent use)	Code assessable	 Palmview structure plan area code Caretaker's accommodation code Nuisance code Transport and parking code
All other defined uses in the residential activity group (Inconsistent use)	Impact assessable	 Palmview Structure Plan Sunshine Coast Planning Scheme as applicable to the Master Planned Area
Business activities		
Market if conducted by a not-for- profit organisation on Council owned or controlled land. (Consistent use)	Exempt	
Market if not otherwise specified. (Consistent use)	Impact assessable	Palmview Structure Plan Sunshine Coast Planning Scheme as applicable to the Master Planned Area
All other defined uses in the business activity group (Inconsistent use)	Impact assessable	 Palmview Structure Plan Sunshine Coast Planning Scheme as applicable to the Master Planned Area
Industrial activities		
All defined uses in the industrial activity group	Impact assessable	Palmview Structure PlanSunshine Coast Planning Scheme as applicable to the

COMMUNITY PURPOSE PRECINCT (MATERIAL CHANGE OF USE)

Column1	Column 2	ies a different level of assessment. Column 3
Defined Use	Level of Assessment	Assessment Criteria
(Inconsistent use)		Master Planned Area
Community activities		
Community Purpose Precinct Anno		
Any use annotated on a Community Purpose Precinct where located on Council owned or controlled land. (Consistent use)	Exempt	
Any use annotated on a Community Purpose Precinct where not otherwise specified. (Consistent use)	Code assessable	Palmview structure plan area code Applicable use code Prescribed other development codes
Community Uses Not Specified on		
Child care centre (Consistent use)	Code assessable	 Palmview structure plan area code Child care centre code Prescribed development codes
Educational establishment (Consistent use)	Code assessable	Palmview structure plan area code Community activities code
Community care centre (Consistent use)	Code assessable	Palmview structure plan area code Community activities code
Community use if:- (a) located on council owned or controlled land; and (b) undertaken by or on behalf of the council.	Exempt	
Community use if not otherwise specified. (Consistent use)	Code assessable	 Palmview structure plan area code Community activities code Prescribed development codes
Emergency services (Consistent use)	Code assessable	Palmview structure plan area code Community activities code Prescribed other development codes
Place of worship (Consistent use)	Code assessable	Palmview structure plan area code Community activities code
All other defined uses in the community activity group (Inconsistent use)	Impact assessable	Palmview Structure Plan Sunshine Coast Planning Scheme as applicable to the Master Planned Area
Sport and recreation activities Park	Exempt	
(Consistent use)	Γναιιήτ	
All other defined uses in the sport and recreation activity group (Inconsistent use if major sport and recreation, motor sport facility or outdoor sport and recreation)	Impact assessable	Palmview Structure Plan Sunshine Coast Planning Scheme as applicable to the Master Planned Area
Rural activities		
All defined uses in the rural activity group (Inconsistent use)	Impact assessable	Palmview Structure Plan Sunshine Coast Planning Scheme as applicable to the Master Planned Area
Other activities Utility installation if for a local utility. (Consideration)	Exempt	
(Consistent use) Utility installation if not otherwise specified. (Inconsistent use)	Impact assessable	Palmview Structure Plan Sunshine Coast Planning Scheme as applicable to the Master Planned Area



COMMUNITY PURPOSE PRECINCT (MATERIAL CHANGE OF USE)

Column1	Column 2	Column 3
Defined Use	Level of Assessment	Assessment Criteria
All other defined uses in the other activity group (Inconsistent use if air services, major electricity infrastructure, port services or renewable energy facility)	Impact assessable	Palmview Structure Plan Sunshine Coast Planning Scheme as applicable to the Master Planned Area
Undefined uses		
Any use not defined in Schedule	Impact assessable	Palmview Structure Plan
1 (Definitions)		Sunshine Coast Planning Scheme as applicable to the
(Inconsistent use)		Master Planned Area

Table 10.3.3.3H(i) Urban Open Space Precinct – Recreation Park Sub-precinct Table of Assessment

URBAN OPEN SPACE PRECINCT – RECREATION PARK SUB-PRECINCT (MATERIAL CHANGE OF USE)

Column1	Column 2	es a different level of assessment. Column 3
Defined Use	Level of Assessment	Assessment Criteria
	Level of Assessment	Assessment Criteria
Residential activities		T = 1
Caretaker's accommodation	Code assessable	Palmview structure plan Transport and parking
(Consistent use)		area code code • Caretaker's
		accommodation code
		Nuisance code
All other defined uses in the	Impact assessable	Palmview Structure Plan
residential activity group	,	Sunshine Coast Planning Scheme as applicable to the
(Inconsistent use)		Master Planned Area
Business activities		
Market if conducted by a not-for-	Exempt	
profit organisation on Council		
owned or controlled land.		
(Consistent use) Market if not otherwise specified.	Impact assessable	- Dolmyjou Ctrusture Dlen
(Consistent use)	Impact assessable	Palmview Structure Plan Supplying Coast Planning Schome on applicable to the
(Consistent use)		 Sunshine Coast Planning Scheme as applicable to the Master Planned Area
All other defined uses in the	Impact assessable	Palmview Structure Plan
business activity group		Sunshine Coast Planning Scheme as applicable to the
(Inconsistent use)		Master Planned Area
Industrial activities		
All defined uses in the industrial	Impact assessable	Palmview Structure Plan
activity group		Sunshine Coast Planning Scheme as applicable to the
(Inconsistent use)		Master Planned Area
Community activities		
Community use if:-	Exempt	
(a) located on council owned or		
controlled land; and (b) undertaken by or on behalf of		
the council.		
(Consistent use)		
Community use if not otherwise	Impact assessable	Palmview Structure Plan
specified.		Sunshine Coast Planning Scheme as applicable to the
(Inconsistent use)		Master Planned Area
All defined uses in the	Impact assessable	Palmview Structure Plan
community activity group		Sunshine Coast Planning Scheme as applicable to the
(Inconsistent use)		Master Planned Area
Sport and recreation activities Club	Code assessable	
(Consistent use)	Code assessable	
Outdoor sport and recreation if:-	Exempt	
(a) located on council owned or	Zxompt	
controlled land; and		
(b) undertaken by or on behalf of		
the council.		
(Consistent use)		
Outdoor sport and recreation if	Impact assessable	Palmview Structure Plan
not otherwise specified. (Inconsistent use)		Sunshine Coast Planning Scheme as applicable to the Master Planned Area
Park	Exempt	Master Planned Area
(Consistent use)	Lyembr	
All other defined uses in the	Impact assessable	Palmview Structure Plan
sport and recreation activity		Sunshine Coast Planning Scheme as applicable to the
group		Master Planned Area
(Inconsistent use)		
Rural activities		
All defined uses in the rural	Impact assessable	Palmview Structure Plan
activity group		Sunshine Coast Planning Scheme as applicable to the
(Inconsistent use)		Master Planned Area
Other activities Utility installation if for a local	Exempt	



URBAN OPEN SPACE PRECINCT – RECREATION PARK SUB-PRECINCT (MATERIAL CHANGE OF USE)

 Development identified in a table of assessment as self assessable or code assessable that exceeds the height limits specified in the Palmview structure plan area code as applicable to the site is impact assessable except where the Sustainable Planning Regulation 2009 specifies a different level of assessment.

Column1	Column 2	Column 3
Defined Use	Level of Assessment	Assessment Criteria
utility. (Consistent use)		
Utility installation if not otherwise specified. (Inconsistent use)	Impact assessable	Palmview Structure Plan Sunshine Coast Planning Scheme as applicable to the Master Planned Area
All other defined uses in the other activity group (Inconsistent use)	Impact assessable	Palmview Structure Plan Sunshine Coast Planning Scheme as applicable to the Master Planned Area
Undefined uses		
Any use not defined in Schedule 1 (Definitions) (Inconsistent use)	Impact assessable	Palmview Structure Plan Sunshine Coast Planning Scheme as applicable to the Master Planned Area

Table 10.3.3.3H(ii) Urban Open Space Precinct – Sports Park Sub-precinct Table of Assessment

URBAN OPEN SPACE PRECINCT – SPORTS PARK SUB-PRECINCT (MATERIAL CHANGE OF USE)

 Development identified in a table of assessment as self assessable or code assessable that exceeds the height limits specified in the Palmview structure plan area code as applicable to the site is impact assessable except where the Sustainable Planning Regulation 2009 specifies a different level of assessment.

Column1	Column 2	Column 3
Defined Use	Level of Assessment	Assessment Criteria
Residential activities		
Caretaker's accommodation (Consistent use)	Code assessable	 Palmview structure plan area code Caretaker's accommodation code Nuisance code Transport and parking code
All other defined uses in the residential activity group (Inconsistent use)	Impact assessable	 Palmview Structure Plan Sunshine Coast Planning Scheme as applicable to the Master Planned Area
Business activities		
Market if conducted by a not-for- profit organisation on Council owned or controlled land. (Consistent use)	Exempt	
Market if not otherwise specified (Consistent use)	Impact assessable	 Palmview Structure Plan Sunshine Coast Planning Scheme as applicable to the Master Planned Area
All other defined uses in the business activity group (Inconsistent use)	Impact assessable	 Palmview Structure Plan Sunshine Coast Planning Scheme as applicable to the Master Planned Area
Industrial activities		
All defined uses in the industrial activity group (Inconsistent use)	Impact assessable	 Palmview Structure Plan Sunshine Coast Planning Scheme as applicable to the Master Planned Area
Community activities		
Community use if:- (a) located on council owned or controlled land; and (b) undertaken by or on behalf of the council. (Consistent use)	Exempt	
Community use if not otherwise specified. (Inconsistent use)	Impact assessable	Palmview Structure Plan Sunshine Coast Planning Scheme as applicable to the Master Planned Area
All other defined uses in the community activity group (Inconsistent use)	Impact assessable	Palmview Structure Plan Sunshine Coast Planning Scheme as applicable to the Master Planned Area
Sport and recreation activities		
Club (Consistent use)	Code assessable	Palmview structure plan area code Palmview structure plan area code Prescribed other development codes

URBAN OPEN SPACE PRECINCT – SPORTS PARK SUB-PRECINCT (MATERIAL CHANGE OF USE)

 Development identified in a table of assessment as self assessable or code assessable that exceeds the height limits specified in the Palmview structure plan area code as applicable to the site is impact assessable except where the Sustainable Planning Regulation 2009 specifies a different level of assessment.

Column1	Column 2	Column 3
Defined Use	Level of Assessment	Assessment Criteria
		Sport and recreation uses code
Indoor sport and recreation (Consistent use)	Code assessable	Palmview structure plan area code development codes Sport and recreation uses code
Outdoor sport and recreation (Consistent use)	Code assessable	Palmview structure plan area code development codes Sport and recreation uses code
Park (Consistent use)	Exempt	
All other defined uses in the sport and recreation activity group (Inconsistent use)	Impact assessable	 Palmview Structure Plan Sunshine Coast Planning Scheme as applicable to the Master Planned Area
Rural activities		
All defined uses in the rural activity group (Inconsistent use)	Impact assessable	 Palmview Structure Plan Sunshine Coast Planning Scheme as applicable to the Master Planned Area
Other activities		
Utility installation if for a local utility. (Consistent use)	Exempt	
Utility installation <i>if not otherwise specified.</i>	Impact assessable	Palmview Structure Plan Sunshine Coast Planning Scheme as applicable to the Master Planned Area
All other defined uses in the other activity group (Inconsistent use)	Impact assessable	Palmview Structure Plan Sunshine Coast Planning Scheme as applicable to the Master Planned Area
Undefined uses		
Any use not defined in Schedule 1 (Definitions) (Inconsistent use)	Impact assessable	Palmview Structure Plan Sunshine Coast Planning Scheme as applicable to the Master Planned Area

Table10.3.3.3I(i) Non-urban Open Space Precinct – Environmental Protection and Enhancement Sub-precinct Table of Assessment

NON-URBAN OPEN SPACE PRECINCT – ENVIRONMENTAL PROTECTION AND ENHANCEMENT SUB-PRECINCT (MATERIAL CHANGE OF USE)

Column1	Column 2	Column 3
Defined Use	Level of Assessment Category	Assessment Criteria
Residential activities		
All defined uses in the residential activity group (Inconsistent use if other than nature based tourism)	Impact assessable	Palmview Structure Plan Sunshine Coast Planning Scheme as applicable to the Master Planned Area
Business activities		
All defined uses in the business activity group (Inconsistent use)	Impact assessable	Palmview Structure Plan Sunshine Coast Planning Scheme as applicable to the Master Planned Area
Industrial activities		
All defined uses in the industrial activity group (Inconsistent use)	Impact assessable	Palmview Structure Plan Sunshine Coast Planning Scheme as applicable to the Master Planned Area
Community activities		
All defined uses in the community activity group (Inconsistent use)	Impact assessable	Palmview Structure Plan Sunshine Coast Planning Scheme as applicable to the Master Planned Area



NON-URBAN OPEN SPACE PRECINCT – ENVIRONMENTAL PROTECTION AND ENHANCEMENT SUB-PRECINCT (MATERIAL CHANGE OF USE)

 Development identified in a table of assessment as self assessable or code assessable that exceeds the height limits specified in the Palmview structure plan area code as applicable to the site is impact assessable except where the Sustainable Planning Regulation 2009 specifies a different level of assessment.

Column1	Column 2	Column 3
Defined Use	Level of Assessment Category	Assessment Criteria
Sport and recreation activities		
Park if for ecological protection and rehabilitation purposes only. (Consistent use)	Exempt	
Park if not otherwise specified. (Consistent use)	Code assessable	Palmview structure plan area codeSport and recreation uses code
All other defined uses in the sport and recreation activity group (Inconsistent use)	Impact assessable	 Palmview Structure Plan Sunshine Coast Planning Scheme as applicable to the Master Planned Area
Rural activities		
All defined uses in the rural activity group (Inconsistent use)	Impact assessable	 Palmview Structure Plan Sunshine Coast Planning Scheme as applicable to the Master Planned Area
Other activities		
Utility installation if for a local utility. (Consistent use)	Exempt	
Utility installation if not otherwise specified. (Inconsistent use)	Impact assessable	Palmview Structure Plan Sunshine Coast Planning Scheme as applicable to the Master Planned Area
All other defined uses in the other activity group (Inconsistent use)	Impact assessable	Palmview Structure Plan Sunshine Coast Planning Scheme as applicable to the Master Planned Area
Undefined uses		
Any use not defined in Schedule 1 (Definitions) (Inconsistent use)	Impact assessable	 Palmview Structure Plan Sunshine Coast Planning Scheme as applicable to the Master Planned Area

Table 10.3.3.3I(ii) Non-urban Open Space Precinct – Landscape Protection and Enhancement Sub-precinct Table of Assessment

NON-URBAN OPEN SPACE PRECINCT – LANDSCAPE PROTECTION AND ENHANCEMENT SUB-PRECINCT (MATERIAL CHANGE OF USE)

 Development identified in a table of assessment as self assessable or code assessable that exceeds the height limits specified in the Palmview structure plan area code as applicable to the site is impact assessable except where the Sustainable Planning Regulation 2009 specifies a different level of assessment.

Column1	Column 2	Column 3
Defined Use	Level of Assessment	Assessment Criteria
Residential activities		
All defined uses in the residential activity group (Inconsistent use)	Impact assessable	Palmview Structure Plan Sunshine Coast Planning Scheme as applicable to the Master Planned Area
Business activities		
All defined uses in the business activity group (Inconsistent use)	Impact assessable	Palmview Structure Plan Sunshine Coast Planning Scheme as applicable to the Master Planned Area
Industrial activities		
All defined uses in the industrial activity group (Inconsistent use)	Impact assessable	Palmview Structure Plan Sunshine Coast Planning Scheme as applicable to the Master Planned Area
Community activities		
All defined uses in the community activity group (Inconsistent use)	Impact assessable	 Palmview Structure Plan Sunshine Coast Planning Scheme as applicable to the Master Planned Area
Sport and recreation activities		
Park (Consistent use)	Exempt	
All other defined uses in the sport and recreation activity	Impact assessable	Palmview Structure Plan Sunshine Coast Planning Scheme as applicable to the

NON-URBAN OPEN SPACE PRECINCT – LANDSCAPE PROTECTION AND ENHANCEMENT SUB-PRECINCT (MATERIAL CHANGE OF USE)

 Development identified in a table of assessment as self assessable or code assessable that exceeds the height limits specified in the Palmview structure plan area code as applicable to the site is impact assessable except where the Sustainable Planning Regulation 2009 specifies a different level of assessment.

Column1	Column 2	Column 3
Defined Use	Level of Assessment	Assessment Criteria
group		Master Planned Area
(Inconsistent use)		
Rural activities		
Animal husbandry	Self assessable	Palmview structure plan area code
(Consistent use)		Rural uses code
Cropping	Self assessable	Palmview structure plan area code
(Consistent use)		Rural uses code
All other defined uses in the rural	Impact assessable	Palmview Structure Plan
activity group		Sunshine Coast Planning Scheme as applicable to the
(Inconsistent use)		Master Planned Area
Other activities		
Utility installation if for a local	Exempt	
utility.	·	
(Consistent use)		
Utility installation if not otherwise	Impact assessable	Palmview Structure Plan
specified.		Sunshine Coast Planning Scheme as applicable to the
(Inconsistent use)		Master Planned Area
All other defined uses in the	Impact assessable	Palmview Structure Plan
other activity group		Sunshine Coast Planning Scheme as applicable to the
(Inconsistent use)		Master Planned Area
Undefined uses		
Any use not defined in Schedule	Impact assessable	Palmview Structure Plan
1 (Definitions)		Sunshine Coast Planning Scheme as applicable to the
(Inconsistent use)		Master Planned Area

10.3.3.3.3 Other Tables of Assessment

Table 10.3.3.3J Reconfiguring a Lot Table of Assessment

 Schedule 18 of the Sustainable Planning Regulation 2009 prevails over the assessment categories in Table 10.3.3.3 J to the extent of any inconsistency.

Column1	1	Column 2	Column 3
Develop	ment	Level of Assessment	Assessment Criteria
(a) (b)	a preliminary approval to which section 242 of the Act applies for: (i) Area A, Area B or Area C identified on Other Plans Map OPM P5 (Palmview Master Planned Area Development Entitlements); or (ii) premises within the relevant Area A, Area B or Area C identified on Other Plans Map OPM P5 (Palmview Master Planned Area Development Entitlements), the subject of a preliminary approval to which section 242 of the Sustainable Planning Act 2009 applies; or an application for a preliminary approval to which section 242 of the Sustainable Planning Act 2009 applies has been made for: (i) the relevant Area A, Area B or Area C identified on Other Plans Map OPM P5 (Palmview Master Planned Area Development Entitlements); or (ii) premises within the relevant Area A, Area B or Area C identified on Other Plans Map OPM P5 (Palmview Master Planned Area Development Entitlements), the subject of a preliminary approval to which section 242 of the Sustainable Planning Act 2009 applies.	Code assessable	Palmview structure plan are code Reconfiguring a lot code Landscaping code Nuisance code Safety and security code Stormwater managemer code Transport and parking code Works, services an infrastructure code
or Area (J Lots by Subdividing Another Lot in Area A, Area B C identified on Other Plans Map OPM P5 (Palmview Planned Area Development Entitlements), where not e specified above.	Impact assessable	Palmview Structure Plan Sunshine Coast Plannin Scheme as applicable to th Master Planned Area

Part 10

1. Schedule 18 of the Sustainable Planning Regulation 2009 prevails over the assessment categories in Table 10.3.3.3J to the extent of any inconsistency.

Column1	Column 2	Column 3
Development	Level of Assessment	Assessment Criteria
Creating an Easement for the purposes of giving access to a lot from a constructed road or for providing infrastructure associated with the development of the Palmview Master Planned Area.	Code assessable	Palmview structure plan area code Reconfiguring a lot code Transport and parking code Works, services and infrastructure code
Rearranging Boundaries of a Lot	Code assessable	Palmview structure plan area code Reconfiguring a lot code Landscaping code Nuisance code Stormwater management code Transport and parking code Works, services and infrastructure code

Note:-

- 1. Reconfiguring a lot involving the creation of a lot by subdividing another lot of premises is:
 - (a) code assessable if the premises is the subject of a preliminary approval to which section 242 of the Act applies for a material change of use of the premises or a development application for a preliminary approval to which section 242 of the Act applies for a material change of use of the premises; or
 - (b) impact assessable if paragraph (a) does not apply.
- 2. Under section 899 of the Act, the notification stage of IDAS does not apply to a development application for preliminary approval to which section 242-of the Act applies if the development for which the application is made is substantially consistent with:
 - (a) the structure plan area code identified or included in the structure plan for the area;
 - (b) any master plan area code included in a master plan that applies to land or part of the land in the area; and
 - (c) the application does not seek to change the type of assessment for the development or, if it does, it seeks to change it in a way mentioned in section 295(3)(b) of the Act.

Table 10.3.3.3K Building Work Table of Assessment

Column1	Column 2	Column 3	
Development	Level of Assessment	Assessment Criteria	
Minor Building Work where exceeding the height limits specified in the Palmview structure plan area code.	Impact assessable	Palmview Structure Plan Sunshine Coast Planning Scheme as applicable to the Master Planned Area	
Minor Building Work where not otherwise specified.	Exempt		
Building Work where associated with an approved Material Change of Use of Premises.	Exempt		
Building Work where exceeding the height limits specified in the Palmview structure plan area code.	Impact assessable	Palmview Structure Plan Sunshine Coast Planning Scheme as applicable to the Master Planned Area	
Building Work not otherwise specified.	Self assessable ²⁴ or Code assessable where the applicable Use Code does not identify acceptable outcomes.	Palmview structure plan area code The Use Code applicable to the use for which the Building Work is to be undertaken Transport and parking code	

Table 10.3.3.3L Operational Work (Other than Placing an Advertising Device on Premises) Table of Assessment

Column1	Column 2	Column 3
Development	Level of Assessment	Assessment Criteria
Minor Operational Work	Exempt	
Operational Work where associated with an approved Material Change of Use.	Code assessable	Palmview structure plan area code Landscaping code Stormwater management code Transport and parking code Works, Services and Infrastructure code
Operational Work where associated with an approved Reconfiguring a Lot.	Code assessable	Palmview structure plan area code Landscaping code Stormwater management code Transport and parking code Works, services and infrastructure code
Operational Work (other than Excavation or Filling) where associated with the provision of the infrastructure identified on the structure plan maps.	Code assessable	Palmview structure plan area code Landscaping code Stormwater management code Transport and parking code Works, services and infrastructure code
Operational Work (Excavation or Filling) where on land other than:- (a) land inundated by the defined flood event which is not suitable to be filled for inclusion as land for urban purposes on Other Plans Map OPM P2(a) Palmview Structure Plan Are Flood Prone Land; or (b) an ecologically important area on Other Plans Map OPM P2(b) Palmview Master Planned Area Ecologically	Code assessable	Palmview structure plan area code Stormwater management code Works, services and infrastructure code

²⁴ Building work that is exempt or self assessable under the planning scheme may be assessable development under the Building Regulation 2006 or other State legislation.

Part 10

The definition of building work in the Sustainable Planning Act 2009 includes excavation or filling for, or incidental to, building, repairing, altering, underpinning (whether by vertical or lateral support), moving or demolishing a building or other structure.

1.	. This Table of Assessment does not apply to Excavation or Filling associated with Building Work ²⁵				
Column 2 Column 3					
Dev	elopment	Level of Assessment	Assessment Criteria		
	Important Areas.				
Ope (a)	erational Work (Excavation or Filling) where:- on land identified as:- (i) land inundated by the defined flood event which is not suitable to be filled for inclusion as land for urban purposes on Other Plans Map OPM P2(a) Palmview Structure Plan Area Flood Prone Land; or (ii) an ecologically important area on Other Plans Map	Code assessable	Palmview structure plan area code Stormwater management code Works, services and infrastructure code		
	OPM P2(b) Palmview Master Planned Area Ecologically Important Areas; and				
(b)	associated with the provision of the infrastructure identified on the structure plan maps.				
Ope	erational Work where not otherwise specified.	Impact assessable	Palmview Structure Plan Sunshine Coast Planning Scheme as applicable to the Master Planned Area		

Table 10.3.3.3M Operational Work (Where Placing an Advertising Device on Premises) Table of Assessment

Column1 Development	Column 2 Level of Assessment	Column 3 Assessment Criteria		
Placing an advertising device on premises if:- (a) for a sign type described in the Advertising devices code other than one of the following:- (i) above awning sign; (ii) billboard identification sign; (iii) high-rise building sign; (iv) pylon identification sign; (v) roof top sign; (vi) sign written roof sign; (vii) three-dimensional sign; and (b) not a third party sign.	Self assessable	Advertising devices code		
Placing an advertising device on premises if not otherwise specified.	Code assessable	Advertising devices code		
Placing an advertising device on premises if for a third party sign.	Impact assessable	Palmview structure plan Sunshine Coast Planning Scheme as applicable to the Master Planned Area		

10.3.4 Palmview Structure Plan Area Code

10.3.4.1 Introduction

- (1) This section provides the Palmview structure plan area code for the Master Planned Area.
- (2) The Palmview structure plan area code contains the following:-
 - (a) overall outcomes which constitute the purpose of the code and specify the desired outcomes for the following:-
 - (i) the whole of the Master Planned Area;
 - (ii) particular precincts and sub-precincts;
 - (iii) infrastructure and services;
 - (b) performance outcomes that contribute to the achievement of the overall outcomes;
 - (c) acceptable outcomes for assessable development requiring code assessment;
 - (d) acceptable outcomes for self assessable development (as indicated by an 's').
- (3) The following structure plan maps spatially represent elements of the Palmview structure plan area code:-
 - (a) Other Plans Map OPM P2(a) (Palmview Master Planned Area Flood Prone Areas);
 - (b) Other Plans Map OPM P2(b) (Palmview Master Planned Area Ecologically Important Areas);
 - (c) Other Plans Map OPM P3 (Palmview Master Planned Area Land Use Structure);
 - (d) Other Plans Map OPM P5 (Palmview Master Planned Area Development Entitlements);
 - (e) Other Plans Map OPM P6 (Palmview Master Planned Area Precincts and Sub-precincts);
 - (f) Other Plans Map OPM P7 (Palmview Master Planned Area Development and Transport Infrastructure Network Sequencing);
 - (g) Other Plans Map OPM P8 (Palmview Master Planned Area Road Transport Infrastructure Network);
 - (h) Other Plans Map OPM P9 (Palmview Master Planned Area Public Transport Infrastructure Network);
 - (i) Other Plans Map OPM P10 (Palmview Master Planned Area Bicycle and Pedestrian Infrastructure Network):
 - (j) Other Plans Map OPM P11 (Palmview Master Planned Area Water Supply Infrastructure Network):
 - (k) Other Plans Map OPM P12 (Palmview Master Planned Area Sewer Infrastructure Network):
 - (h)(j) Other Plans Map OPM P131 (Palmview Master Planned Area Urban Open Space Infrastructure Network);
 - (m)(k) Other Plans Map OPM P142 (Palmview Master Planned Area Non-urban Open Space Infrastructure Network);
 - (n)(l) Other Plans Map OPM P153 (Palmview Master Planned Area Community Facilities Infrastructure Network);
 - (e)(m) Other Plans Map OPM P164 (Palmview Master Planned Area Electricity Infrastructure Network):
 - (p) Other Plans Map OPM P17 (Palmview Master Planned Area Telecommunications Infrastructure Network).
- (4) The Palmview structure plan area code applies to self assessable and assessable development in the Master Planned Area.

10.3.4.2 Overall Outcomes for the whole of the Master Planned Area

- (1) Development in the Master Planned Area for urban purposes other than the infrastructure identified on the structure plan maps does not occur:-
 - (a) on land inundated by the defined flood event which is not suitable to be filled for inclusion as land for urban purposes as specifically identified on **Other Plans Map OPM P2(a) Palmview Master Planned Area Flood Prone Land)**; and
 - (b) in an ecologically important area as specifically identified on Other Plans Map OPM P2(b) Palmview Master Planned Area Ecologically Important Areas).
- (2) Development in the Master Planned Area is consistent with the intent for the relevant precinct and subprecinct in which the development is proposed to occur.



- (3) Development in the Master Planned Area does not involve a use identified as being an inconsistent use for the precinct or sub-precinct in which the development is proposed to occur.
- (4) Development in the Master Planned Area does not exceed the development entitlements specifically identified on Other Plans Map OPM P5 (Palmview Master Planned Area Development Entitlements).
- (5) Development in the Master Planned Area is carried out in accordance with the sequence identified conceptually on Other Plans Map OPM P7 (Palmview Master Planned Area Development and Transport Infrastructure Network Sequencing) or an alternative sequence included in an infrastructure arrangement applicable to the land the subject of the development.
- (6) Development in the Master Planned Area contributes to housing affordability and promotes affordable living.
- (7) Development in the Master Planned Area provides a high level of accessibility to local employment, educational facilities, business and community facilities, public transport, open space and recreation and other facilities and does not adversely impact on the amenity of surrounding residential areas, the integrated transport network and public safety.
- (7)(8) Development in the Master Planned Area prioritises pedestrian, bicycle and public transport over private vehicle use.
- (8)(9) Development in the Master Planned Area meets contemporary best practice standards for sustainability.
- (9)(10) Development in the Master Planned Area incorporates a high standard of urban design and landscaping.
- (10)(11) Development in the Master Planned Area incorporates the principles of crime prevention through environmental design and universal design.
- (11)(12) Development in the Master Planned Area incorporates an integrated water eyele-management system that:-
 - (a) ensures impacts upon surface and ground water quality are avoided; and
 - (b) maintains water balance and chemistry.

10.3.4.3 Performance Outcomes and Acceptable Outcomes for the whole of the Master Planned Area

Perform	Performance Outcomes		Acceptable Outcomes (denoted as * where	
		applicable	e to self assessable development)	
Regiona	Regional Context, Settlement Pattern Structure and Ultimate Population			
PO1	The form, pattern and structure of development in the Master Planned Area recognises the role and context of the Master Planned Area in the region through the following: (a) providing a diverse range of housing and affordable living opportunities for students, workers and families in close proximity to the University of the Sunshine Coast, the Sunshine Coast University Hospital, the Sippy Downs Town Centre and the Kawana Town Centre; (b) providing for the establishment of a direct, dedicated transit, bicycle and pedestrian cerridor—an integrated transport network effectively connecting the Master Planned Area to the Sippy Downs Town Centre, and the University of the Sunshine Coast, the Kawana Town Centre and the Sunshine Coast University Hospital; (c) providing for the establishment of a	AO1	No acceptable outcome provided.	

Part 10

Darfarmanaa Outaamaa

Assentable Outcomes (denoted as 'S' where

Performa	ance Outcomes	Acceptabl	e Outcomes (denoted as 's' where
			e to self assessable development)
	direct, dedicated local transit, bicycle		
	and pedestrian corridor connecting the		
	Master Planned Area to the Kawana		
	Town Centre and the Sunshine Coast		
	University Hespital; (d)(c) providing for the establishment of		
	other modal connections that provide		
	a high level of regional connectivity		
	between the Master Planned Area and		
	key regional employment locations		
	and major regional activity centres;		
	(e)(d) protecting and reinforcing the		
	significant environmental and		
	landscape values of land which frames		
	and separates urban communities and		
	is required to be maintained as part of		
	the non-urban and urban open space infrastructure networks.		
PO2	The form, pattern and structure of	AO2	No acceptable outcome provided.
. 02	development provides for the establishment	7.02	The acceptable catedine provided.
	of a transit oriented community with the		
	following characteristics:-		
	(a) a compact urban form with strongly		
	defined edges which protect important		
	ecological and landscape values;		
	(b) a mix of land uses in a configuration		
	and at a density that promotes local		
	self containment, supports the provision of a high quality public and		
	active transport network and results in		
	reduced dependency on private		
	vehicle use;		
	(c) a wide range of housing options		
	including different dwelling sizes and		
	types that meet the needs of a range		
	of household types and population		
	groups;		
	(d) high levels of access and connectivity		
	to local employment, business and		
	community services, public transport, open space and recreation and other		
	facilities;		
	(e) high quality sub-tropical and		
	sustainable design that maximises		
	amenity, street activity, pedestrian		
	connectivity and environmental		
	performance.	• • • •	
PO3	Development provides for a maximum of	AO3	No acceptable outcome provided.
	8,051 6,937 dwellings to be established		
Ecologia	within the Master Planned Area.		
PO4	Development for urban purposes, other	AO4	No acceptable outcome provided.
. 57	than the infrastructure identified on the	704	110 acceptable outcome provided.
	structure plan maps avoids the following		
	areas:-		
	(a) land inundated by the defined flood		
	event which is not suitable to be filled		
	for inclusion as land for urban		
	purposes as specifically identified on		
	Other Plans Map OPM P2(a)		
	(Palmview Master Planned Area		
<u> </u>	Flood Prone Land);		

The Planning Scheme Policy for the Palmview Structure Plan provides further standards for and guidance about the achievement of ecological and landscape protection outcomes.

Performa	ance Outcomes	Acceptable Outcomes (denoted as 's' where
		applicable to self assessable development)
	(b) ecologically important areas as specifically identified on Other Plans Map OPM P2(b) (Palmview Master Planned Area Ecologically Important Areas); (c) the scenic amenity and highway acoustic buffer as specifically identified on Other Plans Map OPM P152 (Palmview Master Planned Area Non-urban Open Space Infrastructure Network).	
PO5	Development provides for the ecological and landscape protection and rehabilitation of the non urban open space infrastructure network in accordance with the following: (a) Table 10.3.4.3A (Outcomes for Nonurban Open Space Infrastructure Area); (b) Table 10.3.4.3B (Palmview Ecological and Landscape Protection and Rehabilitation Landscape Units).	AO5 No acceptable outcome provided.
PO6	Development provides for an environmental offset for the area of an ecologically important area specifically identified on Other Plans Map OPM P2(b) (Palmview Master Planned Area Ecologically Important Areas) that is adversely impacted by the provision of infrastructure for the Master Planned Area in accordance with the following:- (a) the minimum standards specified in Table 10.3.4.3C (Environmental Offset Requirements); (b) an environmental offset is to be provided either within or outside the Master Planned Area, but is not to include land already specifically identified as non-urban open space on Other Plans Map OPM P142 (Palmview Master Planned Area Non-urban Open Space Infrastructure); (c) where an environmental offset is to be provided outside the Master Planned Area, the environmental offset area is to have a nexus with the Master Planned Area (e.g. the offset area is provided within the downstream catchment or within a habitat corridor associated with the Master Planned Area) and is to be consolidated rather than isolated; (d) an environmental offset is not to be used for any material or commercial gain in relation to carbon sequestration unless the planting for 'additionality' ²⁷ has been considered and the Council has agreed to its use for carbon sequestration; (e) an environmental offset is to be the responsibility and liability of the owner	AO6 No acceptable outcome provided.

^{&#}x27;additionality' refers to the determination of whether the offset activity would have occurred in the absence of the offset program or according to a business as usual scenario.

Part 10

Sunshine Coast Planning Scheme 2014

Direct offsets counterbalance the adverse environmental impact directly with the aim of achieving a 'net environmental outcome'. Direct offsets include restoration or rehabilitation of existing degraded ecosystems, enhancement or re-establishment of ecosystems in areas of low representation or poor condition, re-establishment or enhancement of biodiversity corridors, implementation of species recovery plans and acquisition of land subject to threatening processes and inclusion into a conservation reserve or equivalent legal tenure.

Contributing offsets activities should be considered as part of a combined approach with direct offset activities. Contributing offsets include conservation activities (i.e. nature refuge, conservation covenant), protection (i.e. fencing, buffering etc), research, fauna crossings, education, removing threats, or ongoing management activities (such as monitoring, maintenance, preparing management plans, evaluation, reporting).

Performa	ance Outcomes	Acceptabl	le Outcomes (denoted as 's' where
			e to self assessable development)
PO8	Development provides for the ecological rehabilitation of the environmental enhancement area specifically identified on Other Plans Map PPM OPM P142 (Palmview Master Planned Area Nonurban Open Space Infrastructure Network) in order to reconnect isolated patches of remnant vegetation, support wildlife corridors and actively assist the process of natural regeneration.	AO8	No acceptable outcome provided.
PO9	•	۸09	No acceptable outcome provided
POS	Development provides for the environmental transition area specifically identified on Other Plans Map PPM_OPM P142 (Palmview Master Planned Area Non-urban Open Space Infrastructure Network) to be: (a) rehabilitated as a buffer to the environmental protection area and environmental enhancement area to ensure the following: (i) maintenance and appropriate buffering of existing vegetation and habitat; (ii) maintenance of habitat corridors and fauna movement though the area; (iii) maintenance of water quality and natural hydrological conditions; (iv) maintenance of public safety; and (b) only developed for the following activities where compatible with the primary function of the environmental transition area:- (i) the creation of the recreation parks and associated amenities conceptually identified on Other Plans Map OPM P131 (Palmview Master Planned Area Urban Open Space Infrastructure); (ii) soft elements of water sensitive urban design of stormwater infrastructure such as grass swales; and (iii) pedestrian trails and cycle paths;	AO9	No acceptable outcome provided.
	(iv) interpretative signage and other amenities typically associated		
DC 15	with conservation parks.	1010	N
PO10	Development provides for the protection and enhancement of the scenic amenity and highway acoustic buffer specifically identified on Other Plans Map OPM P142 (Palmview Master Planned Area Nonurban Open Space Infrastructure Network) as a mosaic of bushland and open grassland areas which: (a) when established: (i) retains some of the visual characteristics of the undeveloped rural floodplain landscape; (ii) achieves a sense of a natural and rural coastal plain landscape as viewed from the Bruce Highway;	AO10	No acceptable outcome provided.

Performa	ance (Outcomes		e Outcomes (denoted as 's' where
	1	(**)	applicable	to self assessable development)
		(iii) screens urban development in the Master Planned Area from the		
		Bruce Highway; and		
		(iv) minimises light intrusion onto the		
		Bruce Highway from urban		
		development within the Master		
		Planned Area;		
		(v) provides appropriate acoustic and air quality conditions for		
		air quality conditions for development in the Master		
		Planned Area through vegetated		
		acoustic mounding to be located		
		centrally within the buffer (not the		
		highway edge) and without the		
		need for an acoustic wall; (vi) provides for compatible uses such		
		as low impact recreation;		
		(vii) provides habitat values and		
		connectivity and facilitates safe		
		fauna movement through the		
		area; (viii) is an integral part of the non-		
		urban open space infrastructure		
		network;		
	(b)	provides for the retention of existing		
		vegetation supplemented by the		
		planting of a range of local indigenous		
	(c)	native plant species; has a minimum width of 80 metres		
	(0)	measured from the eastern boundary		
		of the Bruce Highway road corridor		
		proposed widening;		
	(d)	does not incorporate the following:-		
		(i) urban elements such as structures (other than limited		
		structures associated with		
		recreation parks), fences (other		
		than rural or fauna fencing) and		
		lighting; (ii) an advertising device;		
	(e)	(ii) an advertising device; is commenced prior to the		
	(0)	commencement of development in the		
		HAF Agreement Area and is		
		established prior to the		
		commencement of development in the balance of Area A identified on Other		
		Plans Map OPM P5 (Palmview		
		Master Planned Area Development		
		Entitlements); within 500 metres of		
		the scenic amenity and highway		
	/ f \	acoustic buffer; and is in accordance with the standards		
	(f)	for the secondarice with the standards		
		acoustic buffer outcomes in the		
		Planning Scheme Policy for		
DO44	Davi	Palmview Structure Plan.	A014	No google blo guitograf a resultad
PO11		elopment provides for a minimum of -483.4 hectares of land for ecological	AO11	No acceptable outcome provided.
		ection and rehabilitation purposes to be		
		rided:-		
	(a)	entirely within the Master Planned		
	/L\	Area; or		
	(b)	partly within the Master Planned Area and partly in areas proximate to the		
		Master Planned Area if the entirety of		
				1

Part 10

Sunshine Coast Planning Scheme 2014

Perform	ance Outcomes		ole Outcomes (denoted as 's' where le to self assessable development)
	this benchmark cannot practically be achieved within the Master Planned Area.		
PO12	Development ensures the following:- (a) the protection of the biodiversity and ecosystem values of springs, waterways and wetlands; (b) avoidance of any adverse impacts on ground water; (c) the protection of bank stability, channel integrity and in-stream habitat.	AO12	No acceptable outcome provided.
PO13	Development ensures the following:- (a) subdivision layouts avoid private lots backing on to ecologically important areas; (b) fauna exclusion fencing is provided to separate residential areas from ecologically important areas; (c) fauna sensitive design features such as fauna "funnelling" fences or structures, underpasses and overpasses are provided; (d) barriers to fauna movement across and between ecologically important areas is avoided.; (e)(d) unrestricted access of domestic cats and dogs to ecologically important areas is avoided with "dog and cat free" residential areas designated in locations with high ecological sensitivity (i.e. where development	AO13	No acceptable outcome provided.
PO14	borders a core habitat area). Development avoids or minimises impacts on biodiversity values as a result of environmental weeds, declared plants, poisonous and noxious plants, pest animals or introduced weed species ³⁰ .	AO14	No acceptable outcome provided.
PO15	Development incorporates landscaping that includes the following elements:- (a) indigenous native plants of local provenance; (b) known food for wildlife and habitat trees and shrubs; (c) replication of adjacent healthy remnant habitats, including understorey vegetation; (d) enhancement of links between existing habitats.	AO15	No acceptable outcome provided.
Environ	mental Resource Management and Natural F	lazards	
PO16	Development ensures the following:- (a) acid sulfate soils are not disturbed; (b) where acid sulfate soils are disturbed, works are managed to avoid or minimise the release of acid and metal contaminants.	AO16	Development complies with the Acid Sulfate Soils Overlay Code.
PO17	Development ensures the following:- (a) the risk to public health, from insect borne arboviruses and nuisance caused by biting insects is minimised; (b) the presence or expansion of breeding sites for mosquito larvae is not intensified;	AO17	No acceptable outcome provided.

The Landscape code provides further guidance about environmental weeds and poisonous and noxious plants.

Perform	ance Outcomes		le Outcomes (denoted as 's' where
	(c) new waterbodies and stormwater treatment devices are designed to minimise the potential breeding opportunities of biting insects; (d) mosquito control measures that are designed and implemented so as not to:- (i) affect the ecological integrity of natural wetlands or waterways; and (ii) cause a risk to public health and safety.	аррисари	e to self assessable development)
PO18	Development minimises the threat of bushfire to life and property and incorporates fire management measures which maintain and enhance biodiversity.	AO18	Development complies with the Bushfire Hazard Overlay Code .
PO19	Development provides for the identification and protection of sites, places and areas having indigenous cultural heritage significance.	AO19	No acceptable outcome provided.
PO20	Development provides for the protection of amenity and minimises impacts from air, noise and light pollution.	AO20	No acceptable outcome provided.
PO21	Development maintains the viability of the Meridan Plains Extractive Resource Area through the following:- (a) avoiding significant land use conflicts; (b) configuring infrastructure associated with the development of the Master Planned Area so as to minimise impacts on the arrangement of extraction areas.	AO21	No acceptable outcome provided.
PO22	Development, including the infrastructure identified on the structure plan maps, protects flood storage and conveyance capacity and splits and minimises the risk of loss of life, injury or damage to property and infrastructure. Note:- Performance Outcome PO4 also provides outcomes relating to flood prone land in the Master Planned Area.	AO22	Development complies with the Flood Hazard Overlay Code.
PO23	Development incorporates contemporary best practice stormwater management including water sensitive urban design and erosion and sediment control systems which:- (a) protect water quality within the Mooloolah River and Sippy Creek riparian corridors and their tributaries; (b) minimise erosion and sediment loss; and (c) protect the environmental characteristics of downstream receiving environments. Note:- The Stormwater management code also provides outcomes relating to Stormwater Management for land within the Master Planned Area.	AO23	No acceptable outcome provided.

Performa	ance Outcomes		le Outcomes (denoted as 's' where eto self assessable development)
PO24	Development incorporates contemporary best practice groundwater management which:- (a) protects groundwater flows and quality; (b) protects downstream groundwater dependant ecosystems; and (c) where required, provides for passive artificial groundwater recharge infiltration systems.	AO24	No acceptable outcome provided.
PO25	Development for excavation and filling in the Master Planned Area, other than where required to establish the infrastructure identified on the structure plan maps, avoids the following areas:- (a) land inundated by the defined flood event which is not suitable to be filled for inclusion as land for urban purposes as specifically identified on Other Plans Map OPM P2(a) (Palmview Master Planned Area Flood Prone Land); (b) ecologically important areas as specifically identified on Other Plans Map OPM P2(b) (Palmview Master Planned Area Ecologically Important Areas).	AO25	No acceptable outcome provided.
	Note:- The Works, Services and Infrastructure Code also provides outcomes relating to Filling and Excavation.		
	ourhood Design, Housing and Density ³¹		
PO26	Development creates a series of identifiable neighbourhoods which have:- (a) an urban structure that reduces dependency on private vehicles and is more energy and land efficient; (b) a layout which is unique and not based on a repetitive design approach and is responsive to the site and landscape context; (c) an activity centre centrally located within the neighbourhood; (d) legible street, pedestrian and bicycle and open space networks focusing on walkability and street connectivity-; (e) a strong local identity; (f) a legible, accessible, connected open space network while creating public open spaces that are unique to each individual neighbourhood; and (g) community facilities at locations that are highly accessible and easily identifiable (i.e. on the corner of two higher order streets or in a highly visible location).	AO26	No acceptable outcome provided.
PO27	Development demonstrates how the overall outcomes are to be achieved at a neighbourhood scale with particular reference to the following:- (a) the arrangement of bicycle and	AO27	No acceptable outcome provided.

The Planning Scheme Policy for the Palmview Structure Plan provides general advice about neighbourhood design, housing and density outcomes.

Performa	ance Outcomes		e Outcomes (denoted as 's' where
	pedestrian paths and local roads;	applicable	e to self assessable development)
	(b) protection and maintenance of local		
	public transport circulation routes and		
	corridors, stops and service coverage		
	and connections to the dedicated transit, bicycle and pedestrian		
	corridor:		
	(c) the provision of urban and non-urban		
	open space infrastructure;		
	(d) the provision of local activity centres (not full service) and higher housing		
	densities within close proximity to		
	these centres;		
	(e) the arrangement and orientation of		
	lots for residential uses;		
	(e)(f) the provision of adequate infrastructure and services within the		
	neighbourhood to ensure that non-		
	residential uses such as a corner		
	store and educational establishments		
	which are established with or adjacent to neighbourhoods are serviced to		
	avoid adverse impacts on the amenity		
	and character of the neighbourhood;		
	(f)(g) elements of sub-tropical and		
	sustainable design that can practically be depicted at a neighbourhood level.		
PO28	Development does not create involving	AO28	No acceptable outcome provided.
	gated or introverted communities, such as		' '
	particular types of retirement facilities are		
	designed to ensure-that:- (a) compromise-the connectivity of road,		
	public transport and bicycle and		
	pedestrian infrastructure networks is		
	not comprimsed; ander		
	(b) result in perimeter fences that do not prevent surveillance of and integration		
	with adjoining urban and non-urban		
	open space and other public spaces.		
PO29	Development provides a diversity of	AO29.1	Development provides for dwelling
	housing options including different dwelling sizes and forms in order to:-		houses to comprise not more than 50% of all housing.
	(a) provide greater housing and lifestyle		dii nodsing.
	choice;	AO29.2	Development provides for a minimum of
	(b) allow for greater self containment		20% of all housing to be provided as dual
	within neighbourhoods; (c) meet the changing needs of the		occupancies or multiple dwellings having a triplex or townhouse configuration.
	community over time;		a triplex of townhouse configuration.
	(d) support community development; and	AO29.3	Development incorporates a lot layout for
	(e) meet the needs and expectations of		each neighbourhood that provides a mix
	the full range of household types and population groups.		of housing types, lot sizes and densities, with smaller residential lots and higher
	population groups.		density housing in areas close to the
			district activity centres, public transport
DCCC	Development	A C C C 4	stops and urban open space.
PO30	Development contributes to housing affordability and promotes affordable	AO30 .1	Development provides for affordable housing and ensures that it is dispersed
	living ³² .		and not concentrated in any one
	•		neighbourhood.
			Development provides for a minimum of
			12.5% of housing as affordable housing and may encompass the following:-
			and may choompass the following.

The Planning Scheme Policy for the Palmview Structure Plan provides advice for the housing affordability and affordable living outcomes including an Affordable Living Plan.

Performa	ance Outcomes	Accentab	le Outcomes (denoted as 's' where
1 CHOILL			to self assessable development)
		AO30.2 AO30.3	(a) social housing ³³ ; (b) private rental and long term affordable rental through community-based organisations; (c) private purchase. Development provides for affordable
		AO30.4	housing that is dispersed and not concentrated in any one neighbourhood. Development provides for affordable housing to be located within 800 metres of
			the District Activity Centre or 400 metres of a local activity centre. Development provides for non-Government community housing. Where
		AO30.5	advance commitment of funds is not possible, flexibility is retained to permit eventual spot purchase for community housing.
			Development does not provide for restrictive covenants which specify a minimum floor area for residential uses.
PO31	Development provides for a significant proportion of new attached dwellings that incorporate universal design principles to maximise flexibility and useability for all	AO31.1	Development provides for at least 13% of housing to be universally designed or adaptable.
	sections of the population, including elderly persons, children and people with a disability.	AO31.2	Development provides for universally designed housing—attached dwellings to reflect the following principles:- (a) equitable use — the design is useful, appealing and marketable to all potential home occupants with diverse abilities so that it avoids segregating or stigmatising any user; (b) flexible in use — the design accommodates a wide range of individual preferences and abilities; (c) simple and intuitive use — the design accommodates all home occupants and creates ease of understanding for users, regardless of their experience, knowledge and language; (d) easy to interpret — the design allows information to be communicated effectively to the home occupant, regardless of ambient conditions or the users sensory abilities; (e) safe and sensible to use — the design minimises hazards and adverse consequences of accidental or unintended actions; (f) low physical effort — the design and product selection is easy, comfortable and efficient to use with minimal fatigue to accommodate a wide range of individual preferences and abilities; (g) size and space for approach and use — living spaces are designed to

[&]quot;Public housing" provided by or on behalf of the State Government or a statutory body representing the State Government is separately defined in Schedule 3 of the Sustainable Planning Act 2009 and is exempt development.

Performa	ance Outcomes	Acceptab	le Outcomes (denoted as 's' where
1 GHOIIII			e to self assessable development)
			ensure sufficient area is provided for
			the home occupant to easily
			approach, reach and manipulate the
			elements within their home
			environment irrespective of their size,
			posture and mobility.
			Development provides for adaptable
		AO31. <mark>3</mark> 2	housing to be designed in accordance
			with Australian Standard AS 4299 – 1995:
			Adaptable Housing.
PO32	Development includes provides for	AO32	No acceptable outcome provided.
	accommodation especially suited to elderly		
	persons and people with a disability or		
	special need, including independent		
	housing, supported accommodation and		
PO33	residential care.	AO22	Davelenment achieves the minimum
FU33	Development provides for an average net residential density of at least 2018	AO33	Development achieves the minimum average net residential density specified
	dwellings per hectare to be achieved for		for the precinct or sub-precinct in which
	that part of the Master Planned Area		the development is located.
	identified as being suitable for urban		and development to located.
	development and included in an urban		
	precinct being a residential precinct, district		
	activity centre precinct, local activity centre		
	precinct, industry and enterpriselocal		
	employment area precinct or community		
	purposes precinct.		
		<u> </u>	
	ical and Sustainable Design ³⁴		
Sub-trop PO34	bical and Sustainable Design ³⁴ Development responds to the sub-tropical	AO34	No acceptable outcome provided.
	Development responds to the sub-tropical climate and coastal plain setting through	AO34	No acceptable outcome provided.
	Development responds to the sub-tropical climate and coastal plain setting through the following:-	AO34	No acceptable outcome provided.
	Development responds to the sub-tropical climate and coastal plain setting through the following: (a) ensuring a strong presence of nature	AO34	No acceptable outcome provided.
	Development responds to the sub-tropical climate and coastal plain setting through the following:- (a) ensuring a strong presence of nature and water through the following:-	AO34	No acceptable outcome provided.
	Development responds to the sub-tropical climate and coastal plain setting through the following:- (a) ensuring a strong presence of nature and water through the following:- (i) orientation to urban and non-	AO34	No acceptable outcome provided.
	Development responds to the sub-tropical climate and coastal plain setting through the following:- (a) ensuring a strong presence of nature and water through the following:- (i) orientation to urban and non-urban open space;	AO34	No acceptable outcome provided.
	Development responds to the sub-tropical climate and coastal plain setting through the following:- (a) ensuring a strong presence of nature and water through the following:- (i) orientation to urban and non-urban open space; (ii) retention of significant views to	AO34	No acceptable outcome provided.
	Development responds to the sub-tropical climate and coastal plain setting through the following:- (a) ensuring a strong presence of nature and water through the following:- (i) orientation to urban and non-urban open space;	AO34	No acceptable outcome provided.
	Development responds to the sub-tropical climate and coastal plain setting through the following:- (a) ensuring a strong presence of nature and water through the following:- (i) orientation to urban and non-urban open space; (ii) retention of significant views to waterways and natural landmarks;	AO34	No acceptable outcome provided.
	Development responds to the sub-tropical climate and coastal plain setting through the following:- (a) ensuring a strong presence of nature and water through the following:- (i) orientation to urban and non-urban open space; (ii) retention of significant views to waterways and natural landmarks; (iii) the fostering of tree planting and	AO34	No acceptable outcome provided.
	Development responds to the sub-tropical climate and coastal plain setting through the following:- (a) ensuring a strong presence of nature and water through the following:- (i) orientation to urban and non-urban open space; (ii) retention of significant views to waterways and natural landmarks; (iii) the fostering of tree planting and continuous vegetation; (iv) the incorporation of green walls	AO34	No acceptable outcome provided.
	Development responds to the sub-tropical climate and coastal plain setting through the following:- (a) ensuring a strong presence of nature and water through the following:- (i) orientation to urban and non-urban open space; (ii) retention of significant views to waterways and natural landmarks; (iii) the fostering of tree planting and continuous vegetation; (iv) the incorporation of green walls and rooftop gardens where	AO34	No acceptable outcome provided.
	Development responds to the sub-tropical climate and coastal plain setting through the following:- (a) ensuring a strong presence of nature and water through the following:- (i) orientation to urban and non-urban open space; (ii) retention of significant views to waterways and natural landmarks; (iii) the fostering of tree planting and continuous vegetation; (iv) the incorporation of green walls and rooftop gardens where appropriate;	AO34	No acceptable outcome provided.
	Development responds to the sub-tropical climate and coastal plain setting through the following:- (a) ensuring a strong presence of nature and water through the following:- (i) orientation to urban and non-urban open space; (ii) retention of significant views to waterways and natural landmarks; (iii) the fostering of tree planting and continuous vegetation; (iv) the incorporation of green walls and rooftop gardens where appropriate; (b) creating an open and permeable built	AO34	No acceptable outcome provided.
	Development responds to the sub-tropical climate and coastal plain setting through the following:- (a) ensuring a strong presence of nature and water through the following:- (i) orientation to urban and non-urban open space; (ii) retention of significant views to waterways and natural landmarks; (iii) the fostering of tree planting and continuous vegetation; (iv) the incorporation of green walls and rooftop gardens where appropriate; (b) creating an open and permeable built environment through the following:-	AO34	No acceptable outcome provided.
	Development responds to the sub-tropical climate and coastal plain setting through the following:- (a) ensuring a strong presence of nature and water through the following:- (i) orientation to urban and non-urban open space; (ii) retention of significant views to waterways and natural landmarks; (iii) the fostering of tree planting and continuous vegetation; (iv) the incorporation of green walls and rooftop gardens where appropriate; (b) creating an open and permeable built environment through the following:- (i) ensuring a diversity of useable	AO34	No acceptable outcome provided.
	Development responds to the sub-tropical climate and coastal plain setting through the following:- (a) ensuring a strong presence of nature and water through the following:- (i) orientation to urban and non-urban open space; (ii) retention of significant views to waterways and natural landmarks; (iii) the fostering of tree planting and continuous vegetation; (iv) the incorporation of green walls and rooftop gardens where appropriate; (b) creating an open and permeable built environment through the following:- (i) ensuring a diversity of useable and sheltered outdoor places in a	AO34	No acceptable outcome provided.
	Development responds to the sub-tropical climate and coastal plain setting through the following:- (a) ensuring a strong presence of nature and water through the following:- (i) orientation to urban and non-urban open space; (ii) retention of significant views to waterways and natural landmarks; (iii) the fostering of tree planting and continuous vegetation; (iv) the incorporation of green walls and rooftop gardens where appropriate; (b) creating an open and permeable built environment through the following:- (i) ensuring a diversity of useable and sheltered outdoor places in a development;	AO34	No acceptable outcome provided.
	Development responds to the sub-tropical climate and coastal plain setting through the following:- (a) ensuring a strong presence of nature and water through the following:- (i) orientation to urban and non-urban open space; (ii) retention of significant views to waterways and natural landmarks; (iii) the fostering of tree planting and continuous vegetation; (iv) the incorporation of green walls and rooftop gardens where appropriate; (b) creating an open and permeable built environment through the following:- (i) ensuring a diversity of useable and sheltered outdoor places in a development; (ii) providing opportunities for	AO34	No acceptable outcome provided.
	Development responds to the sub-tropical climate and coastal plain setting through the following:- (a) ensuring a strong presence of nature and water through the following:- (i) orientation to urban and non-urban open space; (ii) retention of significant views to waterways and natural landmarks; (iii) the fostering of tree planting and continuous vegetation; (iv) the incorporation of green walls and rooftop gardens where appropriate; (b) creating an open and permeable built environment through the following:- (i) ensuring a diversity of useable and sheltered outdoor places in a development; (ii) providing opportunities for informality;	AO34	No acceptable outcome provided.
	Development responds to the sub-tropical climate and coastal plain setting through the following:- (a) ensuring a strong presence of nature and water through the following:- (i) orientation to urban and non-urban open space; (ii) retention of significant views to waterways and natural landmarks; (iii) the fostering of tree planting and continuous vegetation; (iv) the incorporation of green walls and rooftop gardens where appropriate; (b) creating an open and permeable built environment through the following:- (i) ensuring a diversity of useable and sheltered outdoor places in a development; (ii) providing opportunities for informality; (iii) promoting access to urban and	AO34	No acceptable outcome provided.
	Development responds to the sub-tropical climate and coastal plain setting through the following:- (a) ensuring a strong presence of nature and water through the following:- (i) orientation to urban and non-urban open space; (ii) retention of significant views to waterways and natural landmarks; (iii) the fostering of tree planting and continuous vegetation; (iv) the incorporation of green walls and rooftop gardens where appropriate; (b) creating an open and permeable built environment through the following:- (i) ensuring a diversity of useable and sheltered outdoor places in a development; (ii) providing opportunities for informality; (iii) promoting access to urban and non-urban open space;	AO34	No acceptable outcome provided.
	Development responds to the sub-tropical climate and coastal plain setting through the following:- (a) ensuring a strong presence of nature and water through the following:- (i) orientation to urban and non-urban open space; (ii) retention of significant views to waterways and natural landmarks; (iii) the fostering of tree planting and continuous vegetation; (iv) the incorporation of green walls and rooftop gardens where appropriate; (b) creating an open and permeable built environment through the following:- (i) ensuring a diversity of useable and sheltered outdoor places in a development; (ii) providing opportunities for informality; (iii) promoting access to urban and	AO34	No acceptable outcome provided.
	Development responds to the sub-tropical climate and coastal plain setting through the following:- (a) ensuring a strong presence of nature and water through the following:- (i) orientation to urban and non-urban open space; (ii) retention of significant views to waterways and natural landmarks; (iii) the fostering of tree planting and continuous vegetation; (iv) the incorporation of green walls and rooftop gardens where appropriate; (b) creating an open and permeable built environment through the following:- (i) ensuring a diversity of useable and sheltered outdoor places in a development; (ii) providing opportunities for informality; (iii) promoting access to urban and non-urban open space; (c) incorporating local interpretations of	AO34	No acceptable outcome provided.
	Development responds to the sub-tropical climate and coastal plain setting through the following:- (a) ensuring a strong presence of nature and water through the following:- (i) orientation to urban and non-urban open space; (ii) retention of significant views to waterways and natural landmarks; (iii) the fostering of tree planting and continuous vegetation; (iv) the incorporation of green walls and rooftop gardens where appropriate; (b) creating an open and permeable built environment through the following:- (i) ensuring a diversity of useable and sheltered outdoor places in a development; (ii) providing opportunities for informality; (iii) promoting access to urban and non-urban open space; (c) incorporating local interpretations of sub-tropical architecture and	AO34	No acceptable outcome provided. No acceptable outcome provided.

The Planning Scheme Policy for the Palmview Structure Plan provides further standards for and guidance about the achievement of subtropical and sustainable design outcomes.

Queensland is leading the Nation in sustainable building policies through sustainable housing regulations, which include mandatory energy and water efficiency standards and the use of alternative water sources for commercial buildings. The codes and policies provide a more consistent standard across Queensland.

	ance Outcomes		e Outcomes (denoted as 's' where
		applicable	to self assessable development)
	emissions ³⁶ by implementing a range of		
	emission limiting measures including the		
	following:-		
	(a) use of solar power or other non-		
	polluting, renewable energy sources		
	to supply part or all of the		
	development's energy needs;		
	(b) use of the most energy efficient		
	infrastructure systems <u>.</u> ;		
	(c)provision of a non-mechanical		
Doconfie	clothes drying area for each dwelling. guring a Lot		
PO36		AO36	No acceptable outcome provided
FU30	Development for reconfiguring a lot provides for no new lots, other than lots	AU36	No acceptable outcome provided.
	required to provide the infrastructure		
	identified on the structure plan maps, to be		
	created in the following areas:-		
	(a) land inundated by the defined flood event which is not suitable to be filled		
	for inclusion as land for urban		
	purposes as specifically identified on Other Plans Map OPM P2(a)		
	(Palmview Master Planned Area		
	Flood Prone Land);		
	(b) ecologically important areas as		
	specifically identified on Other Plans		
	Map OPM P2(b) (Palmview Master		
	Planned Area Ecologically		
	Important Areas).		
PO37	Development for reconfiguring a lot	AO37	No acceptable outcome provided.
1 007	provides for a pattern of subdivision that	A007	ivo acceptable outcome provided.
	maximises the north-south orientation of		
	maximises the north-south orientation of lots created for residential uses.		
HAF Aar	lots created for residential uses.	f Developm	ent
HAF Agr	lots created for residential uses. cement, Master Planning and Sequencing of		ent No acceptable outcome provided.
	lots created for residential uses.		
	lots created for residential uses. reement, Master Planning and Sequencing of Development in the HAF Agreement Area provides for the following in accordance		
	lots created for residential uses. reement, Master Planning and Sequencing of Development in the HAF Agreement Area		
	lots created for residential uses. cement, Master Planning and Sequencing of Development in the HAF Agreement Area provides for the following in accordance with the applicable infrastructure arrangement:-		
	lots created for residential uses. cement, Master Planning and Sequencing of Development in the HAF Agreement Area provides for the following in accordance with the applicable infrastructure arrangement: (a) public transport infrastructure for the		
	lots created for residential uses. cement, Master Planning and Sequencing of Development in the HAF Agreement Area provides for the following in accordance with the applicable infrastructure arrangement:- (a) public transport infrastructure for the dedicated transit, bicycle and		
	lots created for residential uses. cement, Master Planning and Sequencing of Development in the HAF Agreement Area provides for the following in accordance with the applicable infrastructure arrangement: (a) public transport infrastructure for the dedicated transit, bicycle and pedestrian corridor (part of Greenlink)		
	lots created for residential uses. cement, Master Planning and Sequencing of Development in the HAF Agreement Area provides for the following in accordance with the applicable infrastructure arrangement:- (a) public transport infrastructure for the dedicated transit, bicycle and		
	lots created for residential uses. cement, Master Planning and Sequencing of Development in the HAF Agreement Area provides for the following in accordance with the applicable infrastructure arrangement: (a) public transport infrastructure for the dedicated transit, bicycle and pedestrian corridor (part of Greenlink) to service development of the Master Planned Area;		
	lots created for residential uses. cement, Master Planning and Sequencing of Development in the HAF Agreement Area provides for the following in accordance with the applicable infrastructure arrangement: (a) public transport infrastructure for the dedicated transit, bicycle and pedestrian corridor (part of Greenlink) to service development of the Master Planned Area; (b) sewer infrastructure to service		
	lots created for residential uses. cement, Master Planning and Sequencing of Development in the HAF Agreement Area provides for the following in accordance with the applicable infrastructure arrangement: (a) public transport infrastructure for the dedicated transit, bicycle and pedestrian corridor (part of Greenlink) to service development of the Master Planned Area;		
	lots created for residential uses. cement, Master Planning and Sequencing of Development in the HAF Agreement Area provides for the following in accordance with the applicable infrastructure arrangement:- (a) public transport infrastructure for the dedicated transit, bicycle and pedestrian corridor (part of Greenlink) to service development of the Master Planned Area; (b) sewer infrastructure to service development of the Master Planned Area;		
	lots created for residential uses. eement, Master Planning and Sequencing of Development in the HAF Agreement Area provides for the following in accordance with the applicable infrastructure arrangement: (a) public transport infrastructure for the dedicated transit, bicycle and pedestrian corridor (part of Greenlink) to service development of the Master Planned Area; (b) sewer infrastructure to service development of the Master Planned Area; (c) land for long term affordable rental		
	lots created for residential uses. eement, Master Planning and Sequencing of Development in the HAF Agreement Area provides for the following in accordance with the applicable infrastructure arrangement: (a) public transport infrastructure for the dedicated transit, bicycle and pedestrian corridor (part of Greenlink) to service development of the Master Planned Area; (b) sewer infrastructure to service development of the Master Planned Area; (c) land for long term affordable rental through the Sunshine Coast Housing		
	lots created for residential uses. eement, Master Planning and Sequencing of Development in the HAF Agreement Area provides for the following in accordance with the applicable infrastructure arrangement: (a) public transport infrastructure for the dedicated transit, bicycle and pedestrian corridor (part of Greenlink) to service development of the Master Planned Area; (b) sewer infrastructure to service development of the Master Planned Area; (c) land for long term affordable rental through the Sunshine Coast Housing Company;		
	lots created for residential uses. eement, Master Planning and Sequencing of Development in the HAF Agreement Area provides for the following in accordance with the applicable infrastructure arrangement: (a) public transport infrastructure for the dedicated transit, bicycle and pedestrian corridor (part of Greenlink) to service development of the Master Planned Area; (b) sewer infrastructure to service development of the Master Planned Area; (c) land for long term affordable rental through the Sunshine Coast Housing Company; (d) dwelling houses to be sold at a		
	lots created for residential uses. eement, Master Planning and Sequencing of Development in the HAF Agreement Area provides for the following in accordance with the applicable infrastructure arrangement: (a) public transport infrastructure for the dedicated transit, bicycle and pedestrian corridor (part of Greenlink) to service development of the Master Planned Area; (b) sewer infrastructure to service development of the Master Planned Area; (c) land for long term affordable rental through the Sunshine Coast Housing Company; (d) dwelling houses to be sold at a reduced sale price to deliver housing		
	lots created for residential uses. eement, Master Planning and Sequencing of Development in the HAF Agreement Area provides for the following in accordance with the applicable infrastructure arrangement: (a) public transport infrastructure for the dedicated transit, bicycle and pedestrian corridor (part of Greenlink) to service development of the Master Planned Area; (b) sewer infrastructure to service development of the Master Planned Area; (c) land for long term affordable rental through the Sunshine Coast Housing Company; (d) dwelling houses to be sold at a		
	lots created for residential uses. eement, Master Planning and Sequencing of Development in the HAF Agreement Area provides for the following in accordance with the applicable infrastructure arrangement: (a) public transport infrastructure for the dedicated transit, bicycle and pedestrian corridor (part of Greenlink) to service development of the Master Planned Area; (b) sewer infrastructure to service development of the Master Planned Area; (c) land for long term affordable rental through the Sunshine Coast Housing Company; (d) dwelling houses to be sold at a reduced sale price to deliver housing affordability outcomes in the Master		
	lots created for residential uses. cement, Master Planning and Sequencing of Development in the HAF Agreement Area provides for the following in accordance with the applicable infrastructure arrangement: (a) public transport infrastructure for the dedicated transit, bicycle and pedestrian corridor (part of Greenlink) to service development of the Master Planned Area; (b) sewer infrastructure to service development of the Master Planned Area; (c) land for long term affordable rental through the Sunshine Coast Housing Company; (d) dwelling houses to be sold at a reduced sale price to deliver housing affordability outcomes in the Master Planned Area. Development is carried out in accordance		
PO38	lots created for residential uses. cement, Master Planning and Sequencing of Development in the HAF Agreement Area provides for the following in accordance with the applicable infrastructure arrangement: (a) public transport infrastructure for the dedicated transit, bicycle and pedestrian corridor (part of Greenlink) to service development of the Master Planned Area; (b) sewer infrastructure to service development of the Master Planned Area; (c) land for long term affordable rental through the Sunshine Coast Housing Company; (d) dwelling houses to be sold at a reduced sale price to deliver housing affordability outcomes in the Master Planned Area. Development is carried out in accordance with the sequencing of development and	AO38	No acceptable outcome provided.
PO38	lots created for residential uses. eement, Master Planning and Sequencing of Development in the HAF Agreement Area provides for the following in accordance with the applicable infrastructure arrangement: (a) public transport infrastructure for the dedicated transit, bicycle and pedestrian corridor (part of Greenlink) to service development of the Master Planned Area; (b) sewer infrastructure to service development of the Master Planned Area; (c) land for long term affordable rental through the Sunshine Coast Housing Company; (d) dwelling houses to be sold at a reduced sale price to deliver housing affordability outcomes in the Master Planned Area. Development is carried out in accordance with the sequencing of development and the transport infrastructure network	AO38	No acceptable outcome provided.
PO38	lots created for residential uses. cement, Master Planning and Sequencing of Development in the HAF Agreement Area provides for the following in accordance with the applicable infrastructure arrangement: (a) public transport infrastructure for the dedicated transit, bicycle and pedestrian corridor (part of Greenlink) to service development of the Master Planned Area; (b) sewer infrastructure to service development of the Master Planned Area; (c) land for long term affordable rental through the Sunshine Coast Housing Company; (d) dwelling houses to be sold at a reduced sale price to deliver housing affordability outcomes in the Master Planned Area. Development is carried out in accordance with the sequencing of development and	AO38	No acceptable outcome provided.

Development is required to be constructed in accordance with the sustainability requirements specified in the building assessment provisions in Section 30 of the *Building Act 1975*, without limiting the use of emerging and market leading advances in sustainable construction solutions that are not prescribed in the building assessment provisions.

Council has identified a target of zero net carbon emissions by 2020 for development in the Master Planned Area. The *Planning Scheme Policy for the Palmview Structure Plan* provides further standards for and guidance about the achievement of this target through implementation of a Frogram Management Plan. implementation of an Energy Management Plan.

Performa	ance Outcomes			Acceptable Outcomes (denoted as 's' where applicable to self assessable development)		
	Development Infrastructure N	and	Transport		, , , , , , , , , , , , , , , , , , ,	
Dwellina	Houses in the H					
2040	Development in	the HAF Ag	reement Area	A040.1°	Development Area	
	0. 0. 000	acceptable on residenti ient size to	evel of flood		A dwelling house located in the HAI Agreement Area is only located on a located by the master developer is accordance with the requirements of a applicable infrastructure agreement.	
	(c) are of a c	haracter and		AO40.2°	Flood Immunity	
	(d) are design amenity a streetscape (e) provide so safely and	ned to prote and create e character; ufficient car efficiently me the dwelling	an attractive parking that bets the needs house; and		The floor level of all habitable rooms of dwelling house located in the HA Agreement Area is at least 50 millimetres above the defined flood event A dwelling house located in the HA Agreement Area is not located in a	
	involving a home offic compatible	a secondary ce is of a l with resider	dwelling or a nature that is ntial uses and ole scale and	AO40.3*	A dwelling house located in the HA	
	иконоку.				Agreement Area complies with the minimum lot size, frontage and secondar dwelling requirements specified in Table 10.3.4.3D (Lot Size Requirements for Dwelling Houses in the HA Agreement Area).	
				AO40.4*	Siting Requirements A dwelling house located in the HA Agreement Area complies with sitin requirements specified in Table 10.3.5.3 (Siting Requirements for Dwellin Houses in the HAF Agreement Area	
				AO40.5 ^{-\$}	below. Site Cover	
					A dwelling house in the HAF Agreement Area does not exceed a site cover of 60%.	
				AO40.6*	<u>Car Parking</u>	
					A dwelling house in the HAF Agreemer Area complies with the following comparking requirements: (a) 1 covered car parking space provided for each dwelling house and (b) an additional 1 covered car parking space is provided for any secondary dwelling provided in conjunction with	
				AO40.7-*	the dwelling house. Secondary dwelling	
					An secondary dwelling provided as part of a dwelling house in the HAF Agreement Area:-	

Performa	ance Outcomes		e Outcomes (denoted as 's' where to self assessable development)
		аррпсавте	(a) is located on a lot with a minimum area of 250m²; and (b) has a gross floor area excluding vehicle accommodation of not more than 100m².
		AO40.8 ^{-\$}	Home Office Any home office incorporated within a
			dwelling house in the HAF Agreement Area:- (a) is conducted only by residents of the dwelling house; (b) involves no client visits to the premises; (c) is located within the dwelling house and involves no outside activity; and (d) does not exceed a gross floor area of 20m².
		AO40.9 ⁵	<u>Household Mix</u>
			A dwelling house in the HAF Agreement Area may be used by a household group comprising:- (a) not more 6 persons with disabilities where care or assistance is provided by other persons, provided that not more than 2 of these other persons reside on the premises; or (b)(a) not more than 6 unrelated persons under the age of 18, together with not more than 2 adult persons who have care and control of them.
Buffers t	o Sensitive Land, Incompatible Uses and In	frastructure	
PO39	Development provides for lots to be created in locations that:- (a) are adequately buffered to prevent potential adverse impacts on future users of the lots and the adjacent lots; (b) separate the lots from incompatible uses and infrastructure; and (c) do not create 'reverse amenity' situations where the continued operation of existing uses is compromised by the proposed development.	AO39	No acceptable outcome provided.
PO40	Development that is a sensitive land use is	AO40	The sensitive land use is not established
	located, designed, constructed and operated to achieve a satisfactory level of acoustic amenity where there is potential for noise emissions generated from surrounding development to adversely affect the sensitive land use.		in an area that will be adversely impacted by noise generated by existing land uses, activities and possible future development in the area. OR
	Note:- This performance outcome relates to a 'reverse		Where located in an area where adverse noise impacts are likely, the sensitive land use mitigates all potential impacts through
		<u> </u>	

Editor's note – the Planning scheme policy for nuisance code provides guidance for achieving outcomes of this code, including the preparation of a noise impact assessment report, odour impact assessment report and lighting impact assessment report.

Note – Council will take the order of occupancy of new and existing noise sources into consideration in implementing Performance Outcome PO39 of this code. The intent of this performance outcome is not to require existing lawful uses to control noise emissions in response to encroachment by new noise sensitive development

Performa	ance Outcomes		e Outcomes (denoted as 's' where to self assessable development)	
	amenity' situation where a proposed sensitive land use may be adversely impacted by noise emissions from surrounding development. In such cases, it is contigent upon the proposed sensitive land use to implement measures to ensure a satisfactory level of acoustic amenity is provided to prospective occupants and users of the development.		site layout, design, construction, and operation.	
<u>PO41</u>	Development that is a sensitive land use is located, designed, constructed and operated to ensure that the proposed use is not subject to odour, dust or particulate emissions from surrounding development that would cause environmental nuisance.	AO41	No acceptable outcome provided.	
Avoidance of Contaminated Land				
PO42	Development ensures that lots are not created on contaminated land, unless the land is first remediated and declared to be fit for the intended purpose.	AO42	No acceptable outcome provided.	



Table 10.3.4.3A Outcomes for Non-urban Open Space Infrastructure Area

Non-urban open space	Ecological protection and rehabilitation objectives	
Environmental Protection Area Provide for management that assists in the area becoming largely sea and in good bio-condition for its corresponding regional ecosystem. Provide for long-term security of tenure for conservation purposes.		
Environmental Enhancement Area – Type A	Provide for assisted regeneration back to the area's former regional ecosystem	
Environmental Enhancement Area – Type B	Provide for strategic rehabilitation to enhance landscape connectivity and ecological values. Provide for long-term security of tenure for conservation purposes.	
Environmental Transition Area Provide for establishment of buffer areas that enhance the ecological value Environmental Protection and Environmental Enhancement Areas and protection them from the impacts of adjacent development; and Allow for compatible passive recreation uses including pedestrian and cycles picnic areas and open play areas and water sensitive urban design features.		
Scenic Amenity and Highway Acoustic Buffer	Provide for native landscaping which: (a) enhances the rural character of the area; (b) provides a visual relief and noise buffer from the Bruce Highway; (b)(c) allows for compatible low impact recreation uses; (c)(d) allows for farm forestry uses or tree planting for carbon offsets, where appropriate; and (d)(e) provides environmental linkages and habitat value.	

Table 10.3.4.3B Palmview Ecological and Landscape Protection and Rehabilitation Landscape Units

Landscape Unit	Description	Ecological protection and rehabilitation outcomes	Management requirements
Landscape Unit 1	Landscape unit 1 is located at the eastern end of the plan area and is contiguous with the Mooloolah River National Park to the north and the Birtinya Wetlands to the east and incorporates the riparian corridor of the Mooloolah River. This landscape unit is characterised by a combination of remnant status vegetation, cleared areas and naturally regenerating ecosystems. Existing vegetation includes RE 12.3.5 (Melaleuca quinquenervia open forest on coastal alluvial plains) with the endangered RE 12.3.1 (gallery rainforest/notophyll vine forest on alluvial plains) as subdominant vegetation within the Mooloolah River riparian zone. Remnant vegetation within this landscape unit is identified as significant wetland by the SEQ Regional Coastal Management Plan and HES by the South East Queensland Regional Plan. This landscape unit includes Essential Habitat for threatened species Crinia tinnula (Wallum froglet) and Litoria freycineti (Wallum Rocketfrog).	 Rehabilitation of the wetland and riparian ecosystems to remnant status. Increase in the extent of wetland and riparian ecosystems. Enhancement of the landscape scale habitat connectivity forming part of the Mooloolah River Corridor. Provision of habitat for significant flora and fauna species. Protection of the water quality of the Mooloolah River and off-site receiving environments. Maintenance of the hydrological function. 	The management of this landscape unit is to support the regeneration of ecosystems through a combination of passive and active mechanisms. Management actions are to include the following:
Landscape Unit 2	Landscape unit 2 is located at the eastern end of the plan area. It incorporates the Mooloolah River riparian zone, extending upstream to its confluence with Sippy Creek. Existing vegetation includes RE 12.3.5 (Melaleuca quinquenervia open forest on coastal alluvial plains) with the endangered RE 12.3.1 (gallery rainforest/notophyll vine forest on alluvial plains) as subdominant vegetation within the Mooloolah River riparian zone and cleared pasture with isolated trees. Remnant vegetation within this landscape unit is identified as significant wetland by the SEQ Regional Coastal Management Plan and HES by the South East Queensland Regional Plan. This landscape unit includes essential habitat for threatened species Crinia tinnula (Wallum froglet) and Litoria freycineti (Wallum Rocketfrog).	 Rehabilitation of the wetland and riparian ecosystems to remnant status. Increase in extent of wetland and riparian ecosystems to provide a minimum width of vegetation of 100 metres from the high bank of the Mooloolah River. Enhancement of the landscape scale habitat connectivity forming part of the Mooloolah River Corridor. Provision of habitat for significant flora and fauna species. Protection of the water quality of the Mooloolah River and off-site receiving environments. Maintenance of the hydrological function. 	The management of this landscape unit is to re-establish riparian ecosystems through mainly active mechanisms. Management actions are to include the following: removal of invasive exotic species; active revegetation, with particular emphasis on consolidating and expanding riparian vegetation; bed and bank restoration works as required; careful management or rectification of concentrated surface drainage or modified flows to natural sedgeland and wetland areas so as to prevent damage from scouring, changes in wetland hydrology, the provision of degraded habitat for the establishment invasive species and other negative impacts.
Landscape Unit 3	Landscape Unit 3 is located at the eastern end of the plan area. It is contiguous with the Mooloolah River National Park to the north and extends into Landscape unit 1 to the east. This landscape unit is characterised by cleared areas with isolated trees. A large proportion of this landscape unit is identified as significant wetland by the SEQ Regional Coastal Management Plan and HES by the South East Queensland Regional Plan.	 Provision of habitat for significant flora and fauna species, with particular emphasis on maintaining grassland as grazing habitat for macropods. Enhancement of the landscape scale habitat connectivity by creating a mosaic of habitat types. Protection of the water quality of the Mooloolah River and off-site receiving environments. Maintenance of hydrological function. 	The management of this landscape unit is to retain grassland habitat. Management actions are to include the following: removal of invasive exotic species; maintenance of grass cover by regular slashing; selective revegetation, with particular emphasis on establishing "habitat stepping stones"; careful management or rectification of the concentrated surface drainage or modified flows to

Landscane Unit	Description	Ecological protection and rehabilitation outcomes	Management requirements
Landscape Unit 4	Landscape unit 4 is located centrally within the plan area. At its southern extent, this landscape unit includes the riparian corridor on the northern side of Sippy Creek. Remnant vegetation at its northern edge abuts residential development. Claymore Road forms the eastern extent of this landscape unit is characterised by a combination of cleared land and remnant vegetation. Existing vegetation includes RE 12.3.5 (<i>Melaleuca quinquenervia</i> open forest on coastal alluvial plains) along the northern boundary and in the riparian zone of Sippy Creek. All remnant vegetation within this landscape unit is identified as significant wetland by the <i>SEQ Regional Coastal Management Plan</i> and HES by the <i>South East Queensland Regional Plan</i> . This landscape unit includes essential habitat for threatened species <i>Crinia tinnula</i> (Wallum froglet) and <i>Litoria freycineti</i> (Wallum Rocketfrog). The construction of Claymore Road has altered the hydrological regime of this	 Provision of habitat for significant flora and fauna species, with particular emphasis on maintaining sedgelands as habitat for frogs. Increased extent of wetland and riparian ecosystems to provide a minimum width of vegetation on the northern side of Sippy Creek of 100 metres from the high bank. Enhancement of landscape scale habitat connectivity, with particular emphasis on reconnecting fragmented habitat along east-west and north-south alignments forming part of the Sippy Creek Corridor. Protection of the water quality of the Sippy Creek, Mooloolah River and off-site receiving environments. Maintenance of the hydrological function. 	matural sedgeland and wetland areas so as to prevent damage from scouring, changes in wetland hydrology, provision of degraded habitat for the establishment of invasive species and other negative impacts. The management of this landscape unit is to retain and enhance remnant vegetation and sedgelands as frog habitat and re-establish riparian ecosystems through mainly active mechanisms. Management actions are to include the following: removal of invasive exotic species; maintenance of sedglands; active revegetation, with particular emphasis on consolidating and expanding riparian vegetation and reconnecting habitat from east to west and north to south; planting densities to consider the Manning's roughness coefficient; bed and bank restoration works as required; and careful management or rectification of the concentrated surface drainage or modified flows into natural sedgeland and wetland areas so as to prevent damage from scouring, changes in the westland barbitat for prevent damage from scouring, changes in the
Landscape Unit 5 Landscape Unit 6	Claymore Road has altered the hydrological regime of this landscape unit and it is now hydrologically separate from landscape units 1-3. The resultant habitat is considered important for supporting frog populations. Landscape unit 5 is located centrally and forms a band that traverses the plan area. It forms the riparian zone on the southern side of Sippy Creek and is a significant component of the Sippy Creek fauna corridor. It is adjacent to residential development to the north and extends south to the confluence of Sippy Creek with the Mooloolah River. This landscape unit is characterised by a large tract of remnant vegetation bordered by cleared pasture. Existing vegetation includes RE 12.3.5 (Melaleuca quinquenervia open forest on coastal alluvial plains) along the riparian zone of Sippy Creek and RE 12.9-10.14 (Eucalyptus pilularis tall open forest on alluvial plains). A large proportion of this landscape unit is identified as significant wetland by the SEQ Regional Coastal Management Plan and HES by the South East Queensland Regional Plan. This landscape unit includes Essential Habitat for threatened species Crinia tinnula (Wallum froglet) and Litoria freycineti (Wallum Rocketfrog).	 Enhancement of landscape scale habitat connectivity, with particular emphasis on reconnecting fragmented habitat along east-west and north-south alignments forming part of the Sippy Creek Corridor. Provision of habitat for significant flora and fauna species. Protection of the water quality of Sippy Creek and off-site receiving environments. Maintenance of the hydrological function. Provision of opportunities for low impact recreation facilities at the western and southern edges of the landscape unit (identified as RR1). Maintenance and enhancement of biodiversity values within an urban recreation area. 	wetland hydrology, provision of degraded habitat for the establishment invasive species and other negative impacts. The management of this landscape unit is to retain and enhance remnant vegetation and protect habitat from the impacts of development. Management actions are to include the following: • remove invasive exotic species; • retain mature and hollow bearing trees, minimise public access under Eucalypts by buffering with vegetation and locate recreation infrastructure away from Eucalypts in an urban recreation area; • maintain grassed transition zone between residential development and vegetated areas; • careful management or rectification of concentrated surface drainage or modified flows into natural sedgeland and wetland areas so as to prevent damage from scouring, changes in the wetland hydrology, provision of degraded habitat for the establishment invasive species and other negative impacts.

Sunshine Coast Planning Scheme 2014 Page 10-187

ı	Landscape Unit	Description	Ecological protection and rehabilitation outcomes Management requirements
-		area, forming the riparian zone on the southern side of Sippy Creek and is a significant component of the Sippy Creek fauna corridor. It is adjacent to residential development to the north. This landscape unit is characterised by cleared pasture with a narrow band of remnant vegetation in the riparian zone. Existing vegetation includes of concern RE 12.3.2 (Eucalyptus grandis tall open forest on alluvial plains) along the riparian zone of Sippy Creek. All remnant vegetation within this landscape unit is a referrable wetland and has been identified as HES by the South East Queensland Regional Plan.	to provide a minimum width of vegetation on the southern side of Sippy Creek of 100 metres from the high bank. Rehabilitation of the wetland and riparian ecosystems to remnant status. Enhancement of landscape scale habitat connectivity, with particular emphasis on reconnecting fragmented habitat along an east-west alignment. Provision of habitat for significant flora and fauna species. Protection of the water quality of Sippy Creek and offsite receiving environments. Maintenance of the hydrological function. Provision of opportunities for low impact recreation facilities at the edges of the landscape unit (identified as RPR1).
	Landscape Unit 7	Landscape unit 7 is located centrally and forms a band that traverses the plan area, connecting landscape unit 5 to the Mooloolah River riparian corridor that lies just to the south of the Plan Area. It forms part of the Palmview fauna corridor. This landscape unit is characterised by remnant vegetation and a mosaic of vegetation and cleared land. Existing vegetation includes of concern RE 12.3.13 (Closed heathland on seasonally waterlogged alluvial plains near the coast) and RE 12.3.5 (Melaleuca quinquenervia open forest on coastal alluvial plains). All remnant vegetation within this landscape unit is identified as significant wetland by the SEQ Regional Coastal Management Plan and HES by the South East Queensland Regional Plan. This landscape unit —includes essential habitat for threatened species Crinia tinnula (Wallum froglet) and Litoria freycineti (Wallum Rocketfrog).	with particular emphasis on reconnecting fragmented habitat along a north-south alignment. Increase the extent of wetland ecosystems, with particular emphasis on active regeneration of land enclosed by remnant vegetation. Rehabilitation of wetland ecosystems to remnant status. Provision of habitat for significant flora and fauna species. Protection of the water quality of the Mooloolah River and off-site receiving environments. Maintenance of the hydrological function. Provision of opportunities for low impact recreation facilities in the south-western portion of this landscape unit (identified as DR34 and DR5). Maintenance and enhancement of biodiversity values within urban recreation areas. within urban recreation areas. enhance remnant vegetation, re-establish habita connectivity through mainly active mechanisms and protect habitat from the impacts of development. Management actions are to include the following: establish fencing and exclude grazing; removal of invasive exotic species, infill planting to supplement natural regeneration; active revegetation, with particular emphasis of consolidating and expanding wetland vegetation and reconnecting habitat from north to south; retain mature and hollow bearing trees, minimis public access under Eucalypts by buffering with vegetation and locate recreation infrastructure aware from Eucalypts in an urban recreation areas; maintain a grassed transition zone between residential development and vegetated area; careful management or rectification of the concentrated surface drainage or modified flows into natural sedgeland and wetland areas so as a prevent damage from scouring, changes in the wetland hydrology, the provision of degraded habita for the establishment of invasive species and other negative impacts.
	Landscape Unit 8	Landscape unit 8 is located along the western end of the southern boundary of the plan area. It is contiguous with the Palmview Conservation Park to the south and forms part of the Palmview fauna corridor. This landscape unit is characterised by patches of remnant vegetation along drainage lines and an extensive area of naturally regenerating vegetation. Existing vegetation	with particular emphasis on reconnecting fragmented habitat along an east-west alignment. Increase the extent of wetland ecosystems. Rehabilitation of wetland ecosystems to remnant status. enhance remnant vegetation, re-establish habitat connectivity through mainly active mechanisms an protect habitat from the impacts of development. Management actions are to include the following: establish fencing/ exclude grazing from regenerating

Landscape Unit	Description	Ecological protection and rehabilitation outcomes	Management requirements
Landscape Offit	includes RE 12.3.5 (Melaleuca quinquenervia open forest on coastal alluvial plains). Remnant vegetation within this landscape unit is identified as referable wetland and significant wetland by the SEQ Regional Coastal Management Plan and HES by the South East Queensland Regional Plan. This landscape unit includes essential habitat for threatened species Crinia tinnula (Wallum froglet) and Litoria freycineti (Wallum Rocketfrog).	 Provision of habitat for significant flora and fauna species. Protection of the water quality of the adjacent wetland ecosystem and off-site receiving environments. Maintenance of the hydrological function. Provision of opportunities for low impact recreation facilities in the south-western and northern portions of the landscape unit (identified as DR2-and DR3). Provision of opportunities for complementary sports facilities at the northern southern edge of the landscape unit (identified as DS23). Maintenance and enhancement of biodiversity values within urban recreation areas. 	areas; removal of invasive exotic species; infill planting to supplement natural regeneration; active revegetation as required, with particular emphasis on consolidating wetland vegetation; retain mature and hollow bearing trees, minimise public access under Eucalypts by buffering with vegetation and locate recreation infrastructure away from Eucalypts in urban recreation areas; maintain grassed transition zone between residential development and vegetated areas; and
Landscape Unit 9	Landscape unit 9 is located at the western end of the plan area and extends along the Bruce Highway from the edge of landscape unit 6 in the north to the southern boundary of the plan area. This landscape unit is characterised by cleared areas with scattered trees.	 Enhancement of landscape scale habitat connectivity by creating a mosaic of habitat types. Provision of habitat for significant flora and fauna species. 	The management of this landscape unit is to retain and establish mosaic vegetation. Management actions are to include the following: removal of invasive exotic species; maintenance of grass cover by regular slashing; selective revegetation, with particular emphasis on establishing "habitat stepping stones".

Table 10.3.4.3C Environmental Offset Requirements

Environmental Value	Environmental Offset	Environm	ental Offset Requirement	
Impacted	Outcome Sought	Location	Offset Type	Offset
				Ratio Provision
Mapped Environmental Protect	ction Area or other Regional Ecosystem (where local	ted outside the Structure Plan Area)		<u>Nate</u>
Vine Forest (comparable with Regional Ecosystem 12.3.1 & 12.3.2) Heath (comparable with Regional Ecosystem 12.3.13 & 12.3.14) Mixed Eucalypt (comparable	Conserve vegetation, prevents loss of biodiversity, reduces land degradation and maintain ecological processes.	Within 20km of the site and within the local government area.	Secure an existing similar vegetation community which is under threat or rehabilitate and secure a suitable offset area. Maintain safe ecological linkages and fauna movement corridors.	1:1.5*1.5 for 1 1.5 for 14:1.5* 1.5 for 14:1.5
with Regional Ecosystem 12.9-10.14)				<u>110 101 1</u> 11110
Wetland or Waterway (comparable with Regional Ecosystem 12.3.5)	Improve the integrity and viability of wetlands, waterways and riparian corridors. Improve water quality, flows and aquatic habitat.		Recovery of degraded wetlands. Improvement in water quality and riparian health.	1:2* 2 for 1
Mapped Environmental Enhar	ncement Area			
Environmental Enhancement Area Type A	Assist regeneration in areas of high rehabilitation potential.	Within 20km of the site and within Council boundaries.	Rehabilitate and protect similar habitat.	1.5 for 11:1.5
Environmental Enhancement Area Type B	Assist regeneration in areas of high rehabilitation potential.	Within 20km of the site and within Council boundaries.	Rehabilitate and protect similar habitat.	1 <u>÷for</u> 1
Rare and Threatened Species				
Endangered Species, Vulnerable Species and Rare Species.	Improve the population viability of relevant species in the wild.	Within 5km of site and within the local government area.	For fauna, secure existing habitat under threat or rehabilitate and secure habitat for that species and provide safe ecological linkages and fauna movement corridors.	1:2 + <u>2 for 1</u>
			For flora, secure existing habitat under threat or translocate, propagate, replant and secure habitat for that species.	

^{*} In accordance with Queensland Government, Policy for Vegetation Management Offsets, 2006, (lowest denominator).

Notes

1. Where the environmental offset triggers a mapped environmental protection area or enhancement area and a rare and threatened species, the higher offset ratio applies.

In accordance with Queensland Government, Draft Policy for Biodiversity Offsets, (lowest denominator).

^{2.} Where the environmental offset is required due to infrastructure preventing the achievement of the 615 483.4 hectare ecological protection and rehabilitation requirement (i.e. by impacting upon an environmental transition area or other area not already covered in this table), the environmental offset is to be provided as rehabilitated land within 20km of the site and within the local government area on a 1 for ÷1 basis. Consideration is to be given to using an environmental offset on private land where an infrastructure agreement is in place.

Table 10.3.4.3D Lot Size Requirements for Dwelling Houses in the HAF Agreement Area

Minimum Lot Size	Minimum Road Frontage	Secondary dwelling
>375 m²	15 metres	Yes*
250m² - 374m²	10 metres	Yes*
150m² - 249m²	6 metres	No

^{*} When accessed by a rear lane the lot can accommodate a small secondary dwelling in the form of a studio or loft above the garage.

Table 10.3.4.3E Siting Requirement for Dwelling Houses in the HAF Agreement Area

	on lot 1	g house 50m² -)m²	Dwell	ing house 374	on lot 25 lm²	0m² -	Dwell	ing house	on lot >	375m²
	6m fre	ntage	10m fr	ontage	12.5m f	rontage	15m fr	ontage	20m+ f	ontage
	Ground Floor	First Floor	Ground Floor	First Floor	Ground Floor	First Floor	Ground Floor	First Floor	Ground Floor	First Floor
Front / Primary	2.4m	2.4m	3.0m	3.0m	3.0m	3.0m	3.0m	3.0m	4.5m	4.5m
Frontage										
Rear	1.0m	1.0m	1.0m	1.0m	1.0m	1.0m	1.0m	1.0m	1.0m	2.0m
Side - General Lots										
Built to Boundary	0.0m	0.0m	0.0m	0.0m	0.0m	0.0m	0.0m	0.0m	n/a	n/a
Non Built to Boundary	-	-	0.9m	1.0m	1.0m	1.0m	1.0m	1.5m	1.2m	2.0m
Corner Lot -	1.5m	1.5m	1.5m	1.5m	1.5m	1.5m	2.0m	2.0m	3.0m	3.0m
Secondary Frontage										
Laneway Lots										
Rear of Lot (from laneway boundary)	1.0m	1.0m	1.0m	1.0m	1.0m	1.0m	1.0m	1.0m	n/a	n/a

10.3.4.4 Overall Outcomes for the Mixed Density Residential Precinct

- (1) The Mixed Density Residential Precinct is developed as a series of high quality, interconnected, walkable and transit supportive residential neighbourhoods.
- (2) Development in the Mixed Density Residential Precinct accommodates a variety of housing forms including detached, semi-attached and multi-unit residential uses in conjunction with complementary ancillary uses.
- (3) Development in the Mixed Density Residential Precinct incorporates integrated transport and urban open space infrastructure networks that provide a high level of permeability and connectivity between neighbourhoods and key points of economic and community activity.

10.3.4.5 Performance Outcomes and Acceptable Outcomes for the Mixed Density Residential Precinct

Performa	ance (Outcomes		ole Outcomes (denoted as 's' where le to self assessable development)
Intent fo	r the l	Mixed Density Residential Precinct		
PO1	Deve	elopment complies with the following of the Mixed Density Residential sinct: development provides for a series of interconnected, walkable and transit supportive residential neighbourhoods; development provides for a range of residential living environments that accommodate a diversity of lifestyles and recognise the particular character and environmental attributes of different parts of the Master Planned Area; development accommodates a variety of housing forms including	AO1	No acceptable outcome provided.

Part 10

Performa	ance Outcomes	Acceptable Outcomes (denoted as 's' where
	detached, semi-attached and multi- unit residential uses in conjunction with complementary ancillary uses such as urban open space and community facilities; (d) development incorporates integrated transport and urban open space infrastructure networks that provide a high level of permeability and connectivity between neighbourhoods and key points of economic and community activity; (e) development achieves:- (i) a minimum net residential density of 185 dwellings per hectare; and (ii) an average net residential density of at least 18 dwellings per hectare-:- (A) 20 dwellings per hectare in Area A and Area C identified on Other Plans Map OPM P5 (Palmview Master Planned Area Development Entitlements); and (B) 25 dwellings per hectare in Area B identified on Other Plans Map OPM P5 (Palmview Master Planned Area Development Entitlements); (f) development incorporates a high standard of urban design and landscaping that creates attractive sub-tropical buildings, streets and spaces; (g) development provides for the infrastructure identified on the	
Height o	structure plan maps. f Buildings and Structures	
PO2	Development ensures that the building	
	height of buildings and structures in the Mixed Density Residential Precinct does not adversely impact upon the character and amenity of the Master Planned Area or adjacent areas having regard to the following:- (a) overshadowing; (b) privacy and overlooking; (c) views and vistas; (d) building character and appearance; (e) building massing and scale.	height of a dwelling house in the Mixed Density Residential Precinct does not exceed a building height of 8.5 metres.

10.3.4.6 Overall Outcomes for the Medium Density Residential Precinct

- (1) The Medium Density Residential Precinct is developed as a high quality, medium density residential core within the primary walking catchment of the District Activity Centre and transit station.
- (2) Development in the Medium Density Residential Precinct provides for predominately multi-unit residential uses in conjunction with complementary ancillary uses.



(3) Development in the Medium Density Residential Precinct provides for a transition between the higher intensity uses provided in the District Activity Centre and surrounding mixed density residential neighbourhoods and incorporates integrated transport and open space networks that provide a high level of permeability and connectivity between neighbourhoods and key points of economic and community activity.

10.3.4.7 Performance Outcomes and Acceptable Outcomes for the Medium Density Residential Precinct

Perform	ance Outcomes	Acceptal	ole Outcomes (denoted as 's' where
Intent fo	r the Medium Density Residential Precinct	аррисав	le to self assessable development)
PO1		AO1	No acceptable outcome provided.
PO1	Development complies with the following intent for the Medium Density Residential Precinct: (a) development provides for the establishment of a medium density residential core within the primary walking catchment of the District Activity Centre and main transit station; (b) development provides for predominately multi-unit residential uses in conjunction with complementary ancillary uses such as urban open space and community	AO1	No acceptable outcome provided.
	facilities; (c) development provides for a transition between the higher intensity uses provided in the District Activity Centre and surrounding mixed density residential neighbourhoods;		
	(d) development incorporates integrated transport and open space infrastructure networks that provide a high level of permeability and connectivity between neighbourhoods and key points of economic and		
	community activity; (e) development achieves an average net residential density of at least 35 dwellings per hectare;		
	(f) development incorporates a high standard of urban design and landscaping that creates attractive sub-tropical buildings, streets and		
	spaces; (g) development provides for the infrastructure identified on the structure plan maps.		
	f Buildings and Structures		
PO2	Development ensures that the building height of buildings and structures in the Medium Density Residential Precinct does not adversely impact upon the character and amenity of the Master Planned Area or adjacent areas having regard to the following:- (a) overshadowing; (b) privacy and overlooking; (c) views and vistas; (d) building character and appearance; (e) building massing and scale.	AO2 ^s	Development ensures that the <u>building</u> height of buildings and structures in the Medium Density Residential Precinct does not exceed <u>a building height of</u> 13.5 metres.

10.3.4.8 Overall Outcomes for the District Activity Centre Precinct

- (1) The District Activity Centre Precinct is developed as a high quality district level activity centre servicing the Palmview community in the Master Planned Area.
- (2) Development in the District Activity Centre Precinct does not unreasonably delay the establishment of or undermine the role of the Sippy Downs Town Centre as the Major Regional Activity Centre for Sippy Downs and the Master Planned Area.
- (3) Development provides for retail uses to be of a scale that is consistent with the following:-
 - (a) the role of the District Activity Centre as defined by the Sunshine Coast Activity Centre Network;
 - (b) the local needs of the Palmview community in the Master Planned Area;
 - (c) a maximum gross floor area of 15,000m².
- (3)(4) Development in the District Activity Centre Precinct accommodates a range of retail, business and commercial, entertainment and community facilities in conjunction with more intensive residential development and is the most concentrated urban setting in the Master Planned Area.
- (4)(5) Development in the District Activity Centre Precinct provides for the establishment of a town centre with a traditional street fronting main street layout and a town park, civic plazas and the main transit station as significant structural elements.

10.3.4.9 Performance Outcomes and Acceptable Outcomes for the District Activity Centre Precinct

PO1 Development complies with the following intent for the District Activity Centre Precinct:- (a) development provides for the establishment of a district level activity centre servicing the Palmview community in the Master Planned Area; (b) development is limited in terms of its scale, nature of uses and timing in order not to unreasonably delay the establishment of or undermine the	Perform	nance	Outcomes		ble Outcomes (denoted as 's' where le to self assessable development)
intent for the District Activity Centre Precinct:- (a) development provides for the establishment of a district level activity centre servicing the Palmview community in the Master Planned Area; (b) development is limited in terms of its scale, nature of uses and timing in order not to unreasonably delay the establishment of or undermine the	Intent fo	or the	District Activity Centre Precinct ³⁹		. ,
Centre as the Major Regional Activity Centre for Sippy Downs and Palmview; (c) development provides for the establishment of a small town centre comprising a traditional main street, a town park, civic plazas and the main transit station as significant structural elements contributing to social interaction and community identity; (d) development does not involve the establishment of a conventional shopping centre based upon an	Intent fo	Dev inter Prec (a)	elopment complies with the following of the District Activity Centre conct: development provides for the establishment of a district level activity centre servicing the Palmview community in the Master Planned Area; development is limited in terms of its scale, nature of uses and timing in order not to unreasonably delay the establishment of or undermine the role of the Sippy Downs Town Centre as the Major Regional Activity Centre for Sippy Downs and Palmview; development provides for the establishment of a small town centre comprising a traditional main street, a town park, civic plazas and the main transit station as significant structural elements contributing to social interaction and community identity; development does not involve the establishment of a conventional	applicab	le to self assessable development)
former triple in the autition in a triple to the second structure of triplet		(e)	format which is the antithesis of what is desired for this precinct; development provides for a total gross leasable—floor area of		

³⁹ The Planning Scheme Policy for the Palmview Structure Plan provides general advice for the district activity centre precinct outcomes.

Part 10

Sunshine Coast Planning Scheme 2014



Performance Outcomes

(f)

125.000m2 for all business and

development provides for high levels of mobility and accessibility within the precinct with the dedicated

commercial uses;

department store.

Acceptable Outcomes (denoted as 's' where applicable to self assessable development)

Performa	ance Outcomes		ole Outcomes (denoted as 's' where
	Development provides for retail uses to be of a scale that is consistent with the following:- (a) the role of the District Activity Centre as defined by the Sunshine Ceast Activity Centres Network; (b) the local needs of the Palmview community in the Master Planned Area.	аррисаві	e to self assessable development) (d) the establishment of more than 1 full line supermarket; (e) any full line supermarket exceeding a gross leasable floor area of 3,000m².
PO3	Development provides for business and commercial active uses to be concentrated along the main street.	AO3	No acceptable outcome provided. Development provides for a minimum of 70% of retail uses to be accommodated in buildings fronting the main street.
PO4	Development provides for a pattern of subdivision or site development that facilitates a fine grain built form.	AO4	No acceptable outcome provided.
PO5	Development provides for the establishment of a District Activity Centre that creates memorable experiences through the following:- (a) contributing to the creation of vibrant, public and semi-public spaces; (b) ensuring that built form contributes to legibility; (c) maximising pedestrian activity; (d) providing a high level of amenity for all users.	AO5	No acceptable outcome provided.
PO6	Development provides for the establishment of a walkable District Activity Centre characterised by wide-tree lined streets, public spaces and expansive social spaces for community life and interaction.	AO6	No acceptable outcome provided.
PO7	Development provides for the establishment of a simple grid pattern street network which ensures a high level of connectivity and accessibility within the District Activity Centre.	A07	No acceptable outcome provided.
PO8	Development provides for the main street in the District Activity Centre to be established as a shared zone being a people oriented place where walking, cycling, shopping andare prioritised over the driving of vehicles occur as integrated activities within the public domain (shared zone) and which is designed to: (a) create a safe environment for users; (b) incorporate environmental infrastructure; and (c) create a high quality of visual and physical amenity to the shared zone main street. Note: The Planning Scheme Policy for the Palmview Structure Plan provides advice	AO8	No acceptable outcome provided.
PO9	in relation to shared zones. Development provides for sheltered and comfortable spaces for pedestrians with footpaths, walkways and other public spaces comfortable to use and adequately sheltered from excessive sunlight and	AO9	No acceptable outcome provided.

Performa	ance Outcomes		le Outcomes (denoted as 's' where e to self assessable development)
	inclement weather.		,
PO10	Development provides for vertical integration of uses with at least 50% of all buildings incorporating a mix of residential and non-residential uses.	AO10	No acceptable outcome provided.
PO1 <u>0</u> 4	Development fronting the main street provides an active frontage and supports uses that are likely to foster informal interaction for extended periods such as catering uses and retail uses.	AO1 <u>0</u> 4	No acceptable outcome provided.
PO1 <u>12</u>	Development provides for the siting and design of large floor plate uses, associated car parking areas, structured car parking and servicing areas to be configured so as to contribute to an active street environment.	AO1 <u>1</u> 2	No acceptable outcome provided.
PO1 <u>2</u> 3	Development provides for all residential uses in the main street to be located above the ground level.	AO1 <u>2</u> 3	No acceptable outcome provided.
PO1 <u>3</u> 4	Development provides for floor to ceiling heights at ground level that focus attention on the ground floor, cater for a range of uses and allow for adaptation over time.	AO1 <u>3</u> 4	No acceptable outcome provided.
PO1 <u>4</u> 5	Development provides for buildings that accommodate business and commercial uses to be designed to provide for a range of potential users over the life of the building by allowing for adaptable floor plans.	AO1 <u>4</u> 5	No acceptable outcome provided.
PO1 <u>5</u> 6	Development ensures that pedestrian permeability is maximised by the achievement of pedestrian through-block linkages in addition to the street-based pedestrian network.	AO1 <u>5</u> 6	No acceptable outcome provided.
PO1 <u>6</u> 7	Development for a Food and Drink Outlet does not incorporate a drive through facility.	AO1 <u>6</u> 7	No acceptable outcome provided.
PO1 <u>7</u> 8	Development ensures that parking areas, servicing and access is designed and located as follows:- (a) to ensure that no parking, servicing or access area or structure is a dominant visual element of the District Activity Centre, the site on which it is developed or the streetscape; (b) to service the needs of all users of the development; (c) to avoid pedestrian and vehicular conflict.	AO1 <u>7</u> 8	Development provides car parking areas, service areas and access driveways that are located where they will not intrude upon the pedestrian use of footpaths and will not dominate the streetscape through the following:- (a) the use of rear access lanes; (b) parking and service areas situated at the rear of the site or below ground level; (c) shared driveways.
	f Buildings and Structures		
PO1 <u>8</u> 9	Development ensures that the building height of buildings and structures in the District Activity Centre Precinct does not adversely impact upon the character and amenity of the Master Planned Area or adjacent areas having regard to the following:- (a) overshadowing; (b) privacy and overlooking; (c) views and vistas; (d) building character and appearance; (e) building massing and scale.	AO1 <u>8</u> 9°	Development ensures that the <u>building</u> height of buildings and structures in the District Activity Centre Precinct does not exceed <u>a building height of</u> 16 metres.

10.3.4.10 Overall Outcomes for the Local Activity Centre Precinct

- (1) The Local Activity Centre Precinct is developed as a high quality local level centre (not full service) providing for the convenience retail, local service and community needs of one or a small cluster of neighbourhoods only.
- (2) Development in the Local Activity Centre Precinct is limited in terms of its scale, nature of uses and timing in order not to unreasonably delay the establishment of or undermine the role of the District Activity Centre or the Sippy Downs Town Centre.
- (3) Development in the Local Activity Centre Precinct provides a street fronting main street layout with active pedestrian edges and surveillance from residential uses.

10.3.4.11 Performance Outcomes and Acceptable Outcomes for the Local Activity Centre Precinct

Performance	Outcomes	Acceptable Outcomes (denoted as 's' where applicable to self assessable development)		
Intent for the	e Local Activity Centre Precinct	applicable to soil addecedable development)		
PO1 De foll. Ce (a) (b) (c)	velopment complies with the owing intent for the Local Activity ntre Precinct: development provides for a local centre (not full service) providing for the convenience retail, local service and community needs of one or a small cluster of neighbourhoods only; development is limited in terms of its scale, nature and timing in order to not unreasonably delay the establishment of or undermine the role of the District Activity Centre or the Sippy Downs Major Regional Activity Centre; development provides for: (i) a total gross leasable—floor area of 2,500m² for all business and commercial uses in each local activity centre; and (ii) a minimum gross leasable—floor area of 1,000m² for convenience retail uses in each local activity; development achieves an average net residential density of at least 30 dwellings—per—hectare—a higher residential density around these centres; development provides a main street style of development with active pedestrian edges and surveillance from residential uses; development incorporates a high standard of urban design and landscaping that creates attractive sub-tropical buildings, streets and	AO1	No acceptable outcome provided.	
	spaces; development provides for the infrastructure identified on the structure plan maps.			
	Locations and Built Form	AO2	No accontable outcome provided	
sub	velopment provides for a pattern of odivision or site development that ilitates a fine grain built form.	AO2	No acceptable outcome provided.	

Jart 10

Sunshine Coast Planning Scheme 2014

Amended 1 April 2016

Page 10-198

Performance Outcomes		Acceptable Outcomes (denoted as 's' where applicable to self assessable development)		
PO3	Development provides for the vertical integration of uses with all buildings incorporating a mix of residential and non-residential uses.	AO3	No acceptable outcome provided.	
PO4	Development provides active frontages with uses that are likely to foster casual social and business interaction for extended periods such as catering uses and retail uses.	AO4	No acceptable outcome provided.	
PO5	Development provides for all residential uses to be located above the ground level.	AO5	No acceptable outcome provided.	
PO6	Development for a Food and Drink Outlet does not incorporate a drive through facility.	AO6	No acceptable outcome provided.	
P07	Development ensures that parking areas, servicing and access is designed and located as follows:- (a) to ensure that no parking, servicing or access area or structure is a dominant visual element of the Local Activity Centre, the site on which it is developed, or the streetscape; (b) to service the needs of all users of the development; and (c) to avoid pedestrian and vehicular conflict.	A07	Development provides car parking areas, service areas and access driveways that are located where they will not intrude upon the pedestrian use of footpaths and will not dominate the streetscape through the following:- (a) the use of rear access lanes; (b) parking and service areas situated at the rear of the site or below ground level; (c) shared driveways.	
Height of	of Buildings and Structures			
PO8	Development ensures that the height of buildings and structures in the Local Activity Centre Precinct does not adversely impact upon the character and amenity of the Master Planned Area or adjacent areas having regard to the following:- (a) overshadowing; (b) privacy and overlooking; (c) views and vistas; (d) building character and appearance; (e) building massing and scale.	AO8 ^s	Development ensures that the height of buildings and structures in the Local Activity Centre Precinct does not exceed 13.5 metres.	

10.3.4.12 Overall Outcomes for the Local <u>Industry and EnterpriseEmployment</u> Area Precinct

- (1) The Local Industry and Enterprise Employment Area Precinct is developed as a high quality local industrial area and business park that complements the District Activity Centre and primarily services the communities of Sippy Downs and Palmview.
- (2) Development in the Local <u>Industry and Enterprise Employment</u> Area Precinct maintains high levels of amenity and provides for the establishment of an attractive <u>local</u> employment area.

10.3.4.13 Performance Outcomes and Acceptable Outcomes for the Local Industry and Enterprise Employment Area Precinct

Performance Outcomes Intent for the Local Industry and EnterpriseEmp				nterpris	applica	able Outcomes (denoted as 's' where able to self assessable development) Area Precinct ⁴⁰	
	PO1	Development	complies	with		AO1	No acceptable outcome provided.

⁴⁰ The Planning Scheme Policy for the Palmview Structure Plan provides general advice for the local industry and enterpriseemployment area precinct outcomes.

Part 10

Sunshine Coast Planning Scheme 2014

Amended 1 April 2016

Page 10-199

AO2.5

Performance Outcomes

Precinct:-

Palmview; (b) development

following intent for the Local Industry and Enterprise Employment Area

(a) development provides for the establishment of a local industrial area and business park that complements the District Activity Centre and primarily services the communities of Sippy Downs and

> range of low impact industry and service industry uses

accommodates a

and

and

residential.

Development on a site adjacent to a open

environmentally sensitive land achieves a high standard of siting,

space

Acceptable Outcomes (denoted as 's' where applicable to self assessable development)

or

Perforn	nance Outcomes		ble Outcomes (denoted as 's' where ble to self assessable development)
			design and effective buffering having regard to visual amenity, privacy, noise impacts, odours and light spill.
PO3	Development for non-industrial uses is limited in scale and in type to those uses which:- (a) are compatible with industrial uses; (b) do not compromise the ongoing operation and use of the Local Industry and Enterprise Employment Area Precinct as a predominantly industrial area; and (c) avoid significant land use conflicts.	AO3	No acceptable outcome provided.
PO4	Development for a retail use in association with an industrial use on the same premises is limited to retail uses which are ancillary to the industrial use.	AO4 ^s	Development ensures that the retail sale of goods ancillary to an industrial use (including display areas), does not exceed 20% of the total gross leasable floor area of the premises.
PO5	Development ensures that buildings are designed to provide for a range of potential users over the life of the building by allowing for adaptable floor plans.	AO5	No acceptable outcome provided.
Height	of Buildings and Structures		
PO6	Development ensures that the building height of buildings and structures in the Local Industry and Enterprise Employment Area Precinct does not adversely impact upon the character and amenity of the Master Planned Area or adjacent areas having regard to the following: (a) overshadowing; (b) privacy and overlooking; (c) views and vistas; (d) building character and appearance; (e) building massing and scale.	AO6s	Development ensures that the <u>building</u> height of buildings and structures in the Local <u>Industry and EnterpriseEmployment</u> Area Precinct does not exceed <u>a building height of</u> 13.5 metres.

10.3.4.14 Overall Outcomes for the Community Purpose Precinct

- (1) The Community Purpose Precinct is developed for major elements of the community facilities infrastructure network not otherwise accommodated within the District Activity Centre or local activity centres including educational establishments, community uses, local utilities utility installations or emergency services and other community facilities infrastructure.
- (2) Development in the Community Purpose Precinct provides for the co-location of compatible community facilities and for strong relationships and connections to be developed between community facilities infrastructure and other infrastructure networks.
- (3) Development in the Community Purpose Precinct maintains high levels of amenity <u>for surrounding residential areas</u> and provides for the establishment of attractive and high quality community facilities.

10.3.4.15 Performance Outcomes and Acceptable Outcomes for the Community Purpose Precinct

Performa	ance Outcomes	Acceptable Outcomes (denoted as 's' where applicable to self assessable development)	
Intent fo	r the Community Purpose Precinct		
PO1	Development complies with the following intent for the Community Purpose Precinct:-	AO1	No acceptable outcome provided.



Sunshine Coast Planning Scheme 2014

Amended 1 April 2016

(a) development provides for the establishment of major elements of the community facilities infrastructure network not otherwise accommodated within the District Activity Centre or Local Activity Centres including educational establishments,
establishment of major elements of the community facilities infrastructure network not otherwise accommodated within the District Activity Centre or Local Activity Centres including
the community facilities infrastructure network not otherwise accommodated within the District Activity Centre or Local Activity Centres including
network not otherwise accommodated within the District Activity Centre or Local Activity Centres including
within the District Activity Centre or Local Activity Centres including
Local Activity Centres including
community uses, local utilities utility
installations or emergency services
and other local community facilities
infrastructure:
(b) development provides for the co-
location of compatible community
facilities and for strong relationships
and connections to be established
between the community facilities
infrastructure network, the non-urban
open-space infrastructure network, the
urban open space infrastructure
network and the bicycle and
pedestrian and public transport
infrastructure networks; (c) development avoids conflict with and
protects the amenity of surrounding
residential areas, including the
avoidance of adverse traffic and
vehicle parking impacts;
(d) development incorporates a high
standard of urban design and
landscaping that creates attractive
sub-tropical buildings, streets and
spaces;
(e) development provides for the
infrastructure identified on the
structure plan maps. Height of Buildings and Structures
PO2 Development ensures that the <u>building</u> AO2 ^s Development ensures that the <u>building</u>
height of buildings and structures in the height of buildings and structures in the
Community Purpose Precinct does not Community Purpose Precinct does not
adversely impact upon the character and exceed <u>a building height of 13.5</u>
amenity of the Master Planned Area or metres.
adjacent areas having regard to the
following:-
(a) overshadowing;
(b) privacy and overlooking; (c) views and vistas;
(d) building character and appearance;

10.3.4.16 Overall Outcomes for the Urban Open Space Precinct

(e) building massing and scale.

- (1) The Urban Open Space Precinct provides a range of sport and recreation functions required to service the needs of the Palmview community in the Master Planned Area and the broader community of the region.
- (2) Development in the Urban Open Space Precinct provides for the retention and rehabilitation of ecologically important areas where appropriate and practicable.

10.3.4.17 Performance Outcomes and Acceptable Outcomes for the Urban Open Space Precinct

Performance Outcomes Acceptable Outcomes (denoted as 's' where applicable to self assessable development)



Sunshine Coast Planning Scheme 2014

Amended 1 April 2016

Performa	ance Outcomes	Acceptable Outcomes (denoted as 's' where	
		applicabl	le to self assessable development)
		T	
	r the Urban Open Space Precinct Development complies with the following intent for the Urban Open Space Precinct: (a) development provides for a range of sport and recreation functions required to service the needs of the Palmview community in the Master Planned Area and the broader community of the region as well as providing for the retention and rehabilitation of any ecologically important areas where appropriate and practicable; (b) development in the Recreation Park Sub-precinct provides predominantly for passive or informal recreational activities that are low impact and generally compatible with the retention of ecological values; (c) development in the Sports Park Sub-precinct accommodates a full range of recreational activities, including organised sporting activities that in some instances require specific land configurations that may not be compatible with the retention of ecological values; (d) development incorporates a high standard of urban design and		No acceptable outcome provided.
	landscaping that creates attractive sub-tropical buildings and spaces; (e) development incorporates principles of crime prevention through environmental design; (f) development effectively integrates with the non-urban open space infrastructure network; (g) development avoids conflicts with and protects the amenity of surrounding residential areas; (h) development provides for the infrastructure identified on the structure plan maps.		
Height o	f Buildings and Structures		
PO2	Development ensures that the <u>building</u>	AO2.1s	Development ensures that the building
	height of buildings and structures in the Urban Open Space Precinct does not adversely impact upon the character and amenity of the Master Planned Area or adjacent areas having regard to the following:-	AO2.2 ^s	height of buildings in the Urban Open Space Precinct does not exceed a building height of 8.5 metres. Development ensures that the building height of structures in the Urban Open
	 (a) overshadowing; (b) privacy and overlooking; (c) views and vistas; (d) building character and appearance; (e) building massing and scale. 		Space Precinct does not exceed a building height of 13.5 metres.

10.3.4.18 Overall Outcomes for the Non-urban Open Space Precinct

- (1) The Non-urban Open Space Precinct provides land for the protection and enhancement of ecologically important areas and landscape values;
- (2) Land within the Non-urban Open Space Precinct is not developed for urban purposes, other than for the infrastructure identified on the structure plan maps.



10.3.4.19 Performance Outcomes and Acceptable Outcomes for the Non-urban Open Space Precinct

Perform	ance Outcomes		le Outcomes (denoted as 's' where e to self assessable development)
Intent fo	r the Non-urban Open Space Precinct	аррпоавт	o to sen desessable development,
PO1		AO1	No acceptable outcome provided
רטו	following intent for the Non-urban Open	A01	No acceptable outcome provided.
	Space Precinct:-		
	(a) development provides for the		
	protection and enhancement of		
	important ecological and landscape		
	values;		
	(b) development in the Ecological		
	Environmental Protection and		
	Enhancement Sub-precinct		
	provides for the protection,		
	rehabilitation, buffering and		
	reconnection of native remnant and		
	regrowth vegetation, wetlands,		
	waterways and other ecologically		
	important areas in nature		
	conservation or other protective		
	tenure, providing for a limited range		
	of environmentally compatible uses		
	and activities including		
	environmental education and		
	interpretative signage, recreation		
	trails and associated amenities;		
	(c) development in the Landscape		
	Protection and Enhancement Sub-		
	precinct provides for the protection		
	of the scenic amenity and highway		
	acoustic buffer and accommodates		
	a limited range of non-urban uses		
	compatible with the retention of the		
	area's rural and natural landscape		
	character;		
	(d) development meets contemporary		
	best practice standards for		
	sustainability and fauna sensitive		
	design;		
	(e) development incorporates		
	principles of crime prevention		
	through environmental design;		
	(f) development provides for the		
	infrastructure identified on the		
	structure plan maps.		
	f Buildings and Structures		
PO2	Development ensures that the building		Development ensures that the <u>building</u>
	height of buildings and structures in the		height of buildings and structures in the
	Non-urban Open Space Precinct does		Non-urban Open Space Precinct does
	not adversely impact upon the character		not exceed <u>a building height of 8.5</u>
	and amenity of the Master Planned Area		metres.
	or adjacent areas having regard to the		
	following:-		
	(a) overshadowing;		
	(b) privacy and overlooking;		
	(c) views and vistas;		
	(d) building character and		
	appearance;		
	(e) building massing and scale.		

10.3.4.20 Overall Outcomes for the Development of Infrastructure and Services

- (1) Development in the Master Planned Area is consistent with the development entitlements and other assumptions upon which infrastructure has been planned or provided by the local government or other infrastructure provider.
- (2) Development in the Master Planned Area provides the infrastructure networks identified in the following:-
 - (a) the Palmview Structure Plan, in particular the structure plan maps and **Sunshine Coast Planning Scheme** other than to the extent that an infrastructure arrangement applicable to the land subject of the development specifically states that the infrastructure arrangement is to prevail over the Palmview Structure Plan and **Sunshine Coast Planning Scheme** to the extent of any inconsistency;
 - (b) an infrastructure arrangement applicable to the land the subject of the development.
- (3) Development in the Master Planned Area which is adjacent to non-residential uses such as local activity centres and educational establishments provides for adequate infrastructure and services to be established to service the non-residential uses to avoid adverse impacts on the amenity and character of the surrounding areas, in particular, neighbourhoods.
- (3)(4) Development in the Master Planned Area ensures the infrastructure and services necessary to service the development at the desired standards of service are provided ahead of or in conjunction with the staging of the development.
- (4)(5) Development in the Master Planned Area ensures the infrastructure and services are protected and enhanced.
- (5)(6) Development in the Master Planned Area ensures the infrastructure and services are safe, efficient, well located and legible.
- (6)(7) Development in the Master Planned Area ensures that infrastructure and services corridors and areas are identified, planned and designed to minimise land use conflict, allow effective integration within the design of the development and allow for flexibility to accommodate future needs.
- (7)(8) Development in the Master Planned Area ensures that infrastructure and services is designed, located and operated in order to:-
 - (a) reduce greenhouse gas emissions;
 - (b) provide for fauna movement; and
 - (c) minimise impacts on ecologically important areas and important landscape and scenic amenity values.
- (8)(9) Development in the Master Planned Area <u>promotes provides for</u> sustainable energy infrastructure that contributes to the development's ongoing energy needs and reduces reliance on the <u>predominantly coal fired power grid</u>.
- (9)(10) Development in the Master Planned Area ensures that infrastructure and services is co-located to achieve cost efficiencies and reduce the potential environmental and social impacts generated by the construction, operation and maintenance of multiple infrastructure corridors.
- (10)(11) Development in the Master Planned Area ensures that infrastructure and services is planned, designed and constructed to maximise immunity to risks associated with natural disasters and other public emergencies.

10.3.4.21 Performance Outcomes and Acceptable Outcomes for the Development of Infrastructure and Services

Performance Outcomes				Acceptable Outcomes (denoted as 's' where applicable to self assessable development)		
Infrastru	icture Gener	ally				
PO1	Developme efficient	nt provides for	or the of	orderly and planned	AO1	No acceptable outcome provided.
	enicient	provision	UI	piaririeu		



Sunshine Coast Planning Scheme 2014

Amended 1 April 2016

Performa	ance Outcomes		le Outcomes (denoted as 's' where
	infrastructure as specified in the following:- (a) the Palmview Structure Plan; (b) the other parts of Sunshine Coast Planning Scheme.		e to self assessable development)
PO2	Development facilitates and does not delay or compromise the efficient, effective, timely and sustainable provision of the following:- (a) the infrastructure identified in the structure plan maps; (b) other infrastructure not identified in the structure plan maps; (c) services in the Master Planned Area.	AO2	No acceptable outcome provided.
PO3	Development is carried out in accordance with the infrastructure networks identified in the structure plan maps unless otherwise stated in an infrastructure arrangement applicable to the relevant items of the applicable infrastructure network.	AO3	No acceptable outcome provided.
PO4	Development is consistent with the development entitlements upon which the infrastructure and other development obligations have been planned and provided by the local government and other infrastructure providers.	AO4	No acceptable outcome provided.
PO5	Development does not adversely impact on or compromise the existing or planned infrastructure and services networks.	AO5	No acceptable outcome provided.
PO6	Development protects that part of the Master Planned Area which is required for planned or proposed infrastructure and services.	AO6	No acceptable outcome provided.
P07	Development provides for the following: (a) for infrastructure that avoids or minimises vegetation clearing and habitat disturbance to the greatest extent practicable; (b) where vegetation clearing and habitat disturbance is unavoidable, for the relocation of fauna and flora.	A07	No acceptable outcome provided.
PO8	Development provides for infrastructure requiring vegetation clearing and habitat disturbance to be undertaken in the following manner:- (a) to minimise erosion and sediment loss; (b) to protect the environmental characteristics of downstream receiving environments; (c) to provide for the staged rehabilitation of disturbed areas.	AO8	No acceptable outcome provided.
PO9	Development for infrastructure associated with the development of the Master Planned Area in the ecologically important areas specifically identified on Other Plans Map OPM P2(a) (Palmview Master Planned Area Ecologically Important Areas) provides an environmental offset for the area that is adversely impacted by the infrastructure ⁴¹ .	AO9	No acceptable outcome provided.

The Planning Scheme Policy for the Palmview Structure Plan provides advice for the environmental offset outcomes.

Sunshine Coast Planning Scheme 2014

renomia	ance Outcomes		le Outcomes (denoted as 's' where
			to self assessable development)
PO10	Development provides infrastructure and	AO10	No acceptable outcome provided.
	services which achieves the following:-		
	(a) meets the specified standards at the		
	least whole of life cycle cost,		
	including avoiding unnecessary		
	duplication;		
	(b) is robust and fit for the purpose and		
	intended period of operation;		
	(c) is easily maintained without		
	unnecessarily requiring specialist		
	expertise or equipment;		
	(d) is comprised of components and		
	materials that are as readily		
	accessible and available as		
	reasonably practicable;		
	(e) is readily integrated with the existing		
	infrastructure and service networks		
	and facilitates the orderly provision of		
	future infrastructure and service		
	networks.		
Road Tra	ansport Infrastructure Network ⁴²		
PO11	Development is carried out in accordance	AO11	No acceptable outcome provided.
	with:-		
	(a) the road transport infrastructure		
	network identified conceptually on		
	Other Plans Map OPM P8		
	(Palmview Master Planned Area		
	Road Transport Infrastructure		
	Network) and the development and		
	transport infrastructure network		
	sequencing specified on Other		
	Plans Map OPM P7 (Palmview		
	Master Planned Area		
	Development and Transport		
	Infrastructure Network		
	Sequencing); and		
	(b) the standards for the road transport		
	infrastructure network and fauna		
	movement specified in the <i>Planning</i>		
	Scheme Policy for the Palmview		
	Structure Plan, the Transport and		
	Parking Code and the Planning		
	Scheme Policy for the Transport		
	and Parking Code.		
		AO12	No acceptable outcome provided.
PO12	Development provides road transport	/ . U	ino acceptable outcome provided.
PO12	infrastructure which achieves the	7.0.2	No acceptable outcome provided.
PO12	infrastructure which achieves the following:-	7.0.2	no acceptable outcome provided.
PO12	infrastructure which achieves the following:- (a) has sufficient capacity to services the	7.0.2	ino acceptable outcome provided.
PO12	infrastructure which achieves the following:- (a) has sufficient capacity to services the development having regard to	7.6.2	ino acceptable outcome provided.
PO12	infrastructure which achieves the following:- (a) has sufficient capacity to services the development having regard to anticipated trip generation and avoids		ino acceptable outcome provided.
PO12	infrastructure which achieves the following:- (a) has sufficient capacity to services the development having regard to anticipated trip generation and avoids any adverse impacts on surrounding		ino acceptable outcome provided.
PO12	infrastructure which achieves the following:- (a) has sufficient capacity to services the development having regard to anticipated trip generation and avoids any adverse impacts on surrounding land uses, the external transport	<u>-</u>	ino acceptable outcome provided.
PO12	infrastructure which achieves the following:- (a) has sufficient capacity to services the development having regard to anticipated trip generation and avoids any adverse impacts on surrounding land uses, the external transport network and public safety;	<u>-</u>	No acceptable outcome provided.
PO12	infrastructure which achieves the following:- (a) has sufficient capacity to services the development having regard to anticipated trip generation and avoids any adverse impacts on surrounding land uses, the external transport	<u>-</u>	ino acceptable outcome provided.
PO12	infrastructure which achieves the following:- (a) has sufficient capacity to services the development having regard to anticipated trip generation and avoids any adverse impacts on surrounding land uses, the external transport network and public safety;	<u>-</u>	No acceptable outcome provided.
PO12	infrastructure which achieves the following:- (a) has sufficient capacity to services the development having regard to anticipated trip generation and avoids any adverse impacts on surrounding land uses, the external transport network and public safety; (b) integrates with the existing and	<u>-</u>	No acceptable outcome provided.
PO12	infrastructure which achieves the following:- (a) has sufficient capacity to services the development having regard to anticipated trip generation and avoids any adverse impacts on surrounding land uses, the external transport network and public safety; (b) integrates with the existing and planned road transport infrastructure network, public transport	<u>-</u>	No acceptable outcome provided.
PO12	infrastructure which achieves the following:- (a) has sufficient capacity to services the development having regard to anticipated trip generation and avoids any adverse impacts on surrounding land uses, the external transport network and public safety; (b) integrates with the existing and planned road transport infrastructure network, public transport infrastructure network and bicycle	<u>-</u>	ino acceptable outcome provided.
PO12	infrastructure which achieves the following:- (a) has sufficient capacity to services the development having regard to anticipated trip generation and avoids any adverse impacts on surrounding land uses, the external transport network and public safety; (b) integrates with the existing and planned road transport infrastructure network, public transport infrastructure network and bicycle	<u>-</u>	No acceptable outcome provided.
PO12	infrastructure which achieves the following:- (a) has sufficient capacity to services the development having regard to anticipated trip generation and avoids any adverse impacts on surrounding land uses, the external transport network and public safety; (b) integrates with the existing and planned road transport infrastructure network, public transport infrastructure network and pedestrian infrastructure network;	<u>-</u>	No acceptable outcome provided.
PO12	infrastructure which achieves the following:- (a) has sufficient capacity to services the development having regard to anticipated trip generation and avoids any adverse impacts on surrounding land uses, the external transport network and public safety; (b) integrates with the existing and planned road transport infrastructure network, public transport infrastructure network and picycle and pedestrian infrastructure	<u>-</u>	No acceptable outcome provided.

The Planning Scheme Policy for the Palmview Structure Plan provides general advice, standards and guidelines for the road transport infrastructure network outcomes related to fauna movement.

	-		
Perform	ance Outcomes		le Outcomes (denoted as 's' where e to self assessable development)
	permeable road network to allow high	аррисари	e to sen assessable development)
	levels of movement within and		
	external to the development;		
	(e) where required, provides dedicated		
	public transport lanes and bus priority		
	at major intersections and is		
	otherwise capable of accommodating		
	prioritised public transport circulation;		
	(f) incorporates landscaping and verge		
	treatments that mitigate the appearance of the road as a		
	dominant urban element in the		
	landscape;		
	(g) is safe, efficient and legible in		
	meeting the requirements of the		
	intended use:		
	(h) where required for evacuation		
	purposes is established above the		
	defined flood event;		
	(i) appropriate access and egress for		
	emergency services vehicles.	1010	N
PO13	Development provides for a network of local streets which:-	AO13	No acceptable outcome provided.
	(a) is highly permeable;		
	(b) based on a grid or modified grid		
	pattern layout that operates at		
	neighbourhood and district levels;		
	and		
	(c) ensures priority of pedestrians,		
	cyclists and public transport users		
	over private vehicles		
Dutile 7	over private vehicles.		
	ransport Infrastructure Network ⁴³	A014	No goognable quitoome provided
Public T PO14	ransport Infrastructure Network ⁴³ Development is carried out in accordance	AO14	No acceptable outcome provided.
	Transport Infrastructure Network ⁴³ Development is carried out in accordance with:-	AO14	No acceptable outcome provided.
	Transport Infrastructure Network ⁴³ Development is carried out in accordance with:- (a) the public transport infrastructure	AO14	No acceptable outcome provided.
	Transport Infrastructure Network ⁴³ Development is carried out in accordance with:-	AO14	No acceptable outcome provided.
	Transport Infrastructure Network⁴³ Development is carried out in accordance with:- (a) the public transport infrastructure network identified conceptually on	AO14	No acceptable outcome provided.
	Transport Infrastructure Network⁴³ Development is carried out in accordance with:- (a) the public transport infrastructure network identified conceptually on Other Plans Map OPM P9	AO14	No acceptable outcome provided.
	Development is carried out in accordance with:- (a) the public transport infrastructure network identified conceptually on Other Plans Map OPM P9 (Palmview Master Planned Area Public Transport Infrastructure Network); and	AO14	No acceptable outcome provided.
	Development is carried out in accordance with:- (a) the public transport infrastructure network identified conceptually on Other Plans Map OPM P9 (Palmview Master Planned Area Public Transport Infrastructure Network); and (b) the standards for the public	AO14	No acceptable outcome provided.
	Development is carried out in accordance with:- (a) the public transport infrastructure network identified conceptually on Other Plans Map OPM P9 (Palmview Master Planned Area Public Transport Infrastructure Network); and (b) the standards for the public transport infrastructure network and	AO14	No acceptable outcome provided.
	Development is carried out in accordance with:- (a) the public transport infrastructure network identified conceptually on Other Plans Map OPM P9 (Palmview Master Planned Area Public Transport Infrastructure Network); and (b) the standards for the public transport infrastructure network and fauna movement specified in the	AO14	No acceptable outcome provided.
	Development is carried out in accordance with:- (a) the public transport infrastructure network identified conceptually on Other Plans Map OPM P9 (Palmview Master Planned Area Public Transport Infrastructure Network); and (b) the standards for the public transport infrastructure network and fauna movement specified in the Transport and Parking Code, the	AO14	No acceptable outcome provided.
	Development is carried out in accordance with:- (a) the public transport infrastructure network identified conceptually on Other Plans Map OPM P9 (Palmview Master Planned Area Public Transport Infrastructure Network); and (b) the standards for the public transport infrastructure network and fauna movement specified in the Transport and Parking Code, the Planning Scheme Policy for the	AO14	No acceptable outcome provided.
	Development is carried out in accordance with:- (a) the public transport infrastructure network identified conceptually on Other Plans Map OPM P9 (Palmview Master Planned Area Public Transport Infrastructure Network); and (b) the standards for the public transport infrastructure network and fauna movement specified in the Transport and Parking Code, the Planning Scheme Policy for the Transport and Parking Code and	AO14	No acceptable outcome provided.
	Development is carried out in accordance with:- (a) the public transport infrastructure network identified conceptually on Other Plans Map OPM P9 (Palmview Master Planned Area Public Transport Infrastructure Network); and (b) the standards for the public transport infrastructure network and fauna movement specified in the Transport and Parking Code, the Planning Scheme Policy for the	AO14	No acceptable outcome provided.
	Development is carried out in accordance with:- (a) the public transport infrastructure network identified conceptually on Other Plans Map OPM P9 (Palmview Master Planned Area Public Transport Infrastructure Network); and (b) the standards for the public transport infrastructure network and fauna movement specified in the Transport and Parking Code, the Planning Scheme Policy for the Transport and Parking Code and the Planning Scheme Policy for the Palmview Structure Plan. Development provides for the dedicated	AO14	No acceptable outcome provided. No acceptable outcome provided.
PO14	Development is carried out in accordance with:- (a) the public transport infrastructure network identified conceptually on Other Plans Map OPM P9 (Palmview Master Planned Area Public Transport Infrastructure Network); and (b) the standards for the public transport infrastructure network and fauna movement specified in the Transport and Parking Code, the Planning Scheme Policy for the Transport and Parking Code and the Planning Scheme Policy for the Palmview Structure Plan. Development provides for the dedicated transit, bicycle and pedestrian corridor		
PO14	Development is carried out in accordance with:- (a) the public transport infrastructure network identified conceptually on Other Plans Map OPM P9 (Palmview Master Planned Area Public Transport Infrastructure Network); and (b) the standards for the public transport infrastructure network and fauna movement specified in the Transport and Parking Code, the Planning Scheme Policy for the Transport and Parking Code and the Planning Scheme Policy for the Palmview Structure Plan. Development provides for the dedicated transit, bicycle and pedestrian corridor and the local transit, bicycle and		
PO14	Development is carried out in accordance with:- (a) the public transport infrastructure network identified conceptually on Other Plans Map OPM P9 (Palmview Master Planned Area Public Transport Infrastructure Network); and (b) the standards for the public transport infrastructure network and fauna movement specified in the Transport and Parking Code, the Planning Scheme Policy for the Transport and Parking Code and the Planning Scheme Policy for the Palmview Structure Plan. Development provides for the dedicated transit, bicycle and pedestrian corridor and the local transit, bicycle and pedestrian public transport routes and		
PO14	Development is carried out in accordance with:- (a) the public transport infrastructure network identified conceptually on Other Plans Map OPM P9 (Palmview Master Planned Area Public Transport Infrastructure Network); and (b) the standards for the public transport infrastructure network and fauna movement specified in the Transport and Parking Code, the Planning Scheme Policy for the Transport and Parking Code and the Planning Scheme Policy for the Palmview Structure Plan. Development provides for the dedicated transit, bicycle and pedestrian corridor and the local transport routes and corridor(s) to be efficiently and effectively		
PO14	Development is carried out in accordance with:- (a) the public transport infrastructure network identified conceptually on Other Plans Map OPM P9 (Palmview Master Planned Area Public Transport Infrastructure Network); and (b) the standards for the public transport infrastructure network and fauna movement specified in the Transport and Parking Code, the Planning Scheme Policy for the Transport and Parking Code and the Planning Scheme Policy for the Palmview Structure Plan. Development provides for the dedicated transit, bicycle and pedestrian corridor and the local transit, bicycle and pedestrian public transport routes and corridor(s) to be efficiently and effectively connected to:-		
PO14	Development is carried out in accordance with:- (a) the public transport infrastructure network identified conceptually on Other Plans Map OPM P9 (Palmview Master Planned Area Public Transport Infrastructure Network); and (b) the standards for the public transport infrastructure network and fauna movement specified in the Transport and Parking Code, the Planning Scheme Policy for the Transport and Parking Code and the Planning Scheme Policy for the Palmview Structure Plan. Development provides for the dedicated transit, bicycle and pedestrian corridor and the local transit, bicycle and pedestrian public transport routes and corridor(s) to be efficiently and effectively connected to:- (a) key destinations such as regional		
PO14	Development is carried out in accordance with:- (a) the public transport infrastructure network identified conceptually on Other Plans Map OPM P9 (Palmview Master Planned Area Public Transport Infrastructure Network); and (b) the standards for the public transport infrastructure network and fauna movement specified in the Transport and Parking Code, the Planning Scheme Policy for the Planning Scheme Policy for the Palmview Structure Plan. Development provides for the dedicated transit, bicycle and pedestrian corridor and the local transit, bicycle and pedestrian public transport routes and corridor(s) to be efficiently and effectively connected to:- (a) key destinations such as regional and district parks, the District Activity		
PO14	Development is carried out in accordance with:- (a) the public transport infrastructure network identified conceptually on Other Plans Map OPM P9 (Palmview Master Planned Area Public Transport Infrastructure Network); and (b) the standards for the public transport infrastructure network and fauna movement specified in the Transport and Parking Code, the Planning Scheme Policy for the Transport and Parking Code and the Planning Scheme Policy for the Palmview Structure Plan. Development provides for the dedicated transit, bicycle and pedestrian corridor and the local transit, bicycle and pedestrian public transport routes and corridor(s) to be efficiently and effectively connected to:- (a) key destinations such as regional		
PO14	Development is carried out in accordance with:- (a) the public transport infrastructure network identified conceptually on Other Plans Map OPM P9 (Palmview Master Planned Area Public Transport Infrastructure Network); and (b) the standards for the public transport infrastructure network and fauna movement specified in the Transport and Parking Code, the Planning Scheme Policy for the Transport and Parking Code and the Planning Scheme Policy for the Palmview Structure Plan. Development provides for the dedicated transit, bicycle and pedestrian corridor and the local transit, bicycle and pedestrian public transport routes and corridor(s) to be efficiently and effectively connected to:- (a) key destinations such as regional and district parks, the District Activity Centre, Local Activity Centres and schools; and (b) regional public transport networks		
PO14	Development is carried out in accordance with:- (a) the public transport infrastructure network identified conceptually on Other Plans Map OPM P9 (Palmview Master Planned Area Public Transport Infrastructure Network); and (b) the standards for the public transport infrastructure network and fauna movement specified in the Transport and Parking Code, the Planning Scheme Policy for the Transport and Parking Code and the Planning Scheme Policy for the Palmview Structure Plan. Development provides for the dedicated transit, bicycle and pedestrian corridor and the local transit, bicycle and pedestrian public transport routes and corridor(s) to be efficiently and effectively connected to:- (a) key destinations such as regional and district parks, the District Activity Centre, Local Activity Centres and schools; and (b) regional public transport networks outside of the Master Planned Area.		
PO14	Development is carried out in accordance with:- (a) the public transport infrastructure network identified conceptually on Other Plans Map OPM P9 (Palmview Master Planned Area Public Transport Infrastructure Network); and (b) the standards for the public transport infrastructure network and fauna movement specified in the Transport and Parking Code, the Planning Scheme Policy for the Transport and Parking Code and the Planning Scheme Policy for the Palmview Structure Plan. Development provides for the dedicated transit, bicycle and pedestrian corridor and the local transit, bicycle and pedestrian public transport routes and corridor(s) to be efficiently and effectively connected to:- (a) key destinations such as regional and district parks, the District Activity Centre, Local Activity Centres and schools; and (b) regional public transport networks		

The Planning Scheme Policy for the Palmview Structure Plan provides general advice, standards and guidelines for the public transport infrastructure network outcomes related to fauna movement.

Performa	ance Outcomes		le Outcomes (denoted as 's' where e to self assessable development)
	(b) efficiently and effectively connected with the regional public transport networks outside of the Master Planned Area; and (c) designed, constructed and operated to provide users with the following: (i) efficient connections to key destinations within and outside of the Structure Plan Area; (ii) service frequency and reliability; (iii) reduced travel times; (iv) a high quality travel experience.		
PO16	Development provides for the dedicated transit, bicycle and pedestrian corridor and the local transit, bicycle and pedestrian public transport routes and corridor(s) to be designed, and constructed to and eperated so as to achieve the following: (a) minimise impacts on residential amenity; (b) maximise safety for users of the corridor and surrounding areas; (c) maximise retention of parkland within the existing Energex easement; (d)(c) minimise impacts on ecologically important areas including changes to the hydrological regime.	AO16	No acceptable outcome provided.
P017	Development provides for the dedicated transit, bicycle and pedestrian corridor and the local transit, bicycle and pedestrian corridor to:- (a) be integrated with the existing and planned public transport infrastructure network, bicycle and pedestrian infrastructure network and the urban open space infrastructure network; (b) incorporate landscaping and verge treatments that mitigate the appearance of the corridor as a dominant urban element in the landscape; and (c)(a) be safe, efficient and legible in meeting the requirements of the intended use.	AO17	No acceptable outcome provided.
PO18 <u>7</u>	Development provides land for the main transit station which is intended to:- (a) be established as a prominent feature of the District Activity Centre; (b) be established as a signature transit station in accordance with the Public Transport Infrastructure Manual; (c) be integrated with the transit plaza and the urban open space infrastructure network and bicycle and pedestrian infrastructure network; (d) create a memorable community place that provides an important source of meaning and identity for residents of the Master Planned Area;	AO18 <u>7</u>	No acceptable outcome provided.

Performa	ince	Outcomes	Acceptab	le Outcomes (denoted as 's' where
Grionine				e to self assessable development)
	(e)	incorporate high quality urban design		
	(f)	and streetscape treatments; incorporate elements that reflect		
	(-)	standard Translink bus stop branding		
		as well as elements of unique design		
		that reflect its importance as a community focal point with the		
		District Activity Centre		
		provide end of trip facilities; and		
	(h)	be safe, comfortable, efficient and		
PO1 <u>89</u>	Dev	otherwise fit for purpose. velopment provides for other public	AO1 9 8	No acceptable outcome provided.
10100		resport stops which:-	A013 <u>0</u>	No acceptable outcome provided.
		are of a regular, intermediate or		
		premium standard in accordance with		
		the <i>Public Transport Infrastructure Manual</i> and distributed throughout		
		the development to efficiently service		
		local neighbourhoods having regard		
		to the planned characteristics of the route and the level of service offered:		
	(b)	are to a premium standard in		
	(-)	accordance with the Public Transport		
		Infrastructure Manual for a bus stop		
		at a local activity centre and other key destinations such as regional and		
		district sport and recreation parks		
		and schools;		
	(c)	are integrated with Local Activity		
		Centres, the urban open space infrastructure network, community		
		facilities infrastructure network and		
		bicycle and pedestrian infrastructure		
	(4)	network; incorporate high quality urban design		
	(u)	and streetscape treatments such as		
		appropriate seat, shelter, street		
		furniture and lighting;		
	(e)	incorporate secure bicycle storage options with a single bike loop as the		
		minimum requirement at a regular		
		bus stop in conjunction with some		
		form of shade and wet weather		
	(f)	protection; and are safe, comfortable, efficient and		
	(1)	otherwise fit for purpose.		
		Pedestrian Infrastructure Network44	10000	
PO 20 1 9	De\ with	velopment is carried out in accordance	AO 20 19	No acceptable outcome provided.
<u> </u>	(a)	the bicycle and pedestrian		
	` '	infrastructure network identified		
		conceptually on Other Plans Map		
		OPM P10 (Palmview Master Planned Area Bicycle and		
		Pedestrian Infrastructure		
	// \	Network); and		
	(b)	the bicycle and pedestrian infrastructure network complies with		
		the standards specified in the		
		Transport and Parking Code, the		
		Planning Scheme Policy for the		
		Palmview Structure		

The Planning Scheme Policy for the Palmview Structure Plan provides general advice, standards and guidelines for the bicycle and pedestrian infrastructure network outcomes.

Performa	ance Outcomes		le Outcomes (denoted as 's' where eto self assessable development)
	PlanTransport and Parking Code and the Planning Scheme Policy for the Palmview Structure Plan.		
PO24 <u>0</u>	Development provides a bicycle and pedestrian infrastructure network that:- (a) ensures priority for pedestrians, cyclists and public transport users over private vehicles; and (b) incorporates uninterrupted movement of cyclists and pedestrians at existing and proposed bridges, underpasses and other structures over waterways, roads and dedicated transit corridors.	AO24 <u>0</u>	No acceptable outcome provided.
PO2 <u>21</u>	Development provides for bicycle and pedestrian infrastructure which incorporates:- (a) adequate facilities at common destinations of cyclists and pedestrians so as to encourage cycleway and pathway use, such as the following:- (i) seats; (ii) standby areas; (iii) secure bicycle parking; (iv) picnic facilities; (v) drinking fountains; (vi) shade; (vii) lighting; (viii) signage; and (b) additional end of trip facilities such as showers and lockers at key cyclist and pedestrian destinations, including the Main Transit Station and commercial buildings within the District Activity Centre.	AO2 <u>21</u>	No acceptable outcome provided.
PO232	Development provides bicycle and pedestrian infrastructure which:- (a) has sufficient capacity to services the development having regard to the anticipated trip generation and avoids any adverse impacts on surrounding land uses, the external transport network and public safety; (b) integrates with the existing and planned bicycle and pedestrian infrastructure network within and external to the Master Planned Area; (c) accesses—connects—the existing and planned transport infrastructure network, the community facilities infrastructure network, the community facilities infrastructure network, employment areas and facilities and services within and external to the Master Planned Area; (d) protects and enhances the function of bicycle and pedestrian infrastructure; and (e) is safe, efficient and legible in meeting the requirements of the intended use;: (e)(f) complies with the standards specified in the Transport and	AO2 3 2	No acceptable outcome provided.

Page 10-211

Performa	ance Outcomes		le Outcomes (denoted as 's' where e to self assessable development)
	Parking Code and the Planning	аррпсавів	e to sell assessable development)
	Scheme Policy for the Transport		
	and Parking Code.		
PO24 <u>3</u>	Development provides pleasant, safe,	AO243	No acceptable outcome provided.
_	convenient and non-discriminatory access	_	·
	for bicycle and pedestrian infrastructure.		
Water Su	upply Infrastructure Network ⁴⁵		
PO254	Development is located, designed and	AO2 <mark>54</mark>	No acceptable outcome
_	constructed to protect the integrity of the	_	provided.Buildings and structures are
	SEQwater bulk water supply pipeline		setback a minimum of 20 metres from
	identified on Other Plans Map OPM P4		a water supply pipeline as identified on
	(Palmview Master Planned Area		Other Plans Map OPM P4 (Palmview
	Infrastructure Elements).carried out in		Master Planned Area Infrastructure
	accordance with:-		Elements).
	(a) the water supply infrastructure		
	network identified conceptually on		Note:-
	Other Plans Map OPM P11		
	(Palmview Master Planned Area		Should a lesser setback distance be
	Water Supply Infrastructure		proposed, it is recommended that an
	Network); and		applicant consult with the relevant
	(b)(a) the water supply infrastructure		water entity, to determine how
	network complies with the standards		compliance with the performance
	specified in the Planning Scheme		outcome can be achieved.
	Policy for the Palmview Structure		
	Plan.		
PO265	Development minimises demand for	AO2 <mark>65</mark>	No acceptable outcome
	reticulated water from the SEQ water		provided.permanent barrier is to be
	grid46 whilst ensuring an adequate		constructed that limits access to a SEQ
	balance between environmental, social		bulk water infrastructure pipeline and
	and economic outcomes by providing for		any proposed development maintains
	the implementation of water recycling and		legal access from a public place for the
	other water saving measures to service		purpose of maintenance.
	the Master Planned Area.ensures that		
	adequate access is maintained to the SEQ bulk water supply pipeline to allow		
PO27	for maintenance or future upgrade works. Development provides water supply	AO27	No acceptable outcome provided.
FUZT	infrastructure which:-	AUZI	No acceptable outcome provided.
	(a) services the development;		
	(b) integrates with the existing and		
	planned water supply infrastructure		
	network:		
	(c) protects and enhances the function of		
	the water supply infrastructure; and		
	(d)(a) meets the requirements of the		
	intended use.		
Sewer In	strastructure Network ⁴⁷		
PO28	Development is carried out in accordance	AO28	No acceptable outcome provided.
	with:-		
	(a) the sewer infrastructure network		
	the after a consequent of the consequence of the co		
	identified conceptually on Other		1
	Plans Map OPM P12 (Palmview		
	Plans Map OPM P12 (Palmview		
	Plans Map OPM P12 (Palmview Master Planned Area Sewer		
	Plans Map OPM P12 (Palmview Master Planned Area Sewer Infrastructure Network); and		
	Plans Map OPM P12 (Palmview Master Planned Area Sewer Infrastructure Network); and (b)(a) the sewer infrastructure network		
	Plans Map OPM P12 (Palmview Master Planned Area Sewer Infrastructure Network); and (b)(a) the sewer infrastructure network complies with the standards		

The Planning Scheme Policy for the Palmview Structure Plan provides general advice and standards for the integrated water

cycle management infrastructure network outcomes.

Council has identified an 80% reduction target for reticulated water from the SEQ water grid compared with current (2009)

average levels of potable water use for the Sunshine Coast.

The Planning Scheme Policy for the Palmview Structure Plan provides general advice and standards for the integrated water cycle management infrastructure network outcomes.

Performa	ance Outcomes		le Outcomes (denoted as 's' where
			to self assessable development)
PO29	Development provides sewer	AO29	No acceptable outcome provided.
	infrastructure which:-		
	(a) services the development; (b) integrates with the existing and		
	planned sewer infrastructure network;		
	(c) protects and enhances the function of		
	the sewer infrastructure; and		
	(d)(a) meets the requirements of the		
	intended use.		
PO30	Development minimises stormwater inflow	AO30	No acceptable outcome provided.
	and infiltration to the sewer network.		
	ater Infrastructure Network ⁴⁸		
PO 31 2	Development ensures that the stormwater	AO 31 26	No acceptable outcome provided.
<u>6</u>	infrastructure network:-		
	(a) meets the environmental values and water quality objectives for waters of		
	the Mooloolah River catchment set		
	out under the <i>Environmental</i>		
	Protection (Water) Policy 2009;		
	(b) prioritises water sensitive urban		
	design approaches whilst also		
	balancing the need to maximise the		
	developable area, achieve compact,		
	walkable communities and minimise		
	maintenance requirements;		
	(c) incorporates site responsive solutions, including the retention and		
	integration of natural drainage		
	corridors and the minimisation of		
	large scale earthworks;		
	(d) integrates stormwater management		
	into the overall urban design		
	including road layout, street design		
	and open space to maximise amenity		
	whilst achieving functionality;		
	(e) which where incorporated into the urban open space infrastructure		
	network is limited to water sensitive		
	urban design features and is		
	excluded from the calculation of the		
	area of the urban open space		
	infrastructure network;		
	(f) avoids 'regional' treatment solutions		
	(for example a single large wetland		
	which treats stormwater for the whole		
	development) and instead incorporates more localised solutions		
	based on identified sub-catchments;		
	(g) provides for the removal of the full		
	range of pollutants using a 'treatment		
	train' approach which removes		
	primary (gross pollutants), secondary		
	(sediments) and tertiary pollutants		
	(nutrients);		
	(h) provides for stormwater to be fully		
	treated to an acceptable level prior to		
	discharge into natural streams or		
	creek systems; (i) avoids the use of ornamental lakes		
	and ensures that any proposed		
	wetland is self-sustaining;		
	(j) does not concentrate stormwater		
	1 97		

^{48——}The Planning Scheme Policy for the Palmview Structure Plan provides general advice and standards for the integrated water cycle management infrastructure network outcomes.

Amended 1 April 2016

Sunshine Coast Planning Scheme 2014

Performa	ance Outcomes	Acceptab	le Outcomes (denoted as 's' where
			e to self assessable development)
	infrastructure including treatment, conveyance and storage within non-urban open space infrastructure other than in the environmental transition area where limited to soft elements of water sensitive urban design of stormwater infrastructure such as grass swales and compatible with the primary function of the environmental transition area; and (k) is carried out in accordance with the standards for the planning, design and construction of the stormwater infrastructure network specified in the Planning Scheme Policy for the Palmview Structure PlanDevelopment Works.		
PO322 7	Development provides stormwater infrastructure which:- (a) services the development; (b) integrates with the existing and planned stormwater infrastructure network; (c) protects and enhances the function of the stormwater infrastructure; and (d) meets the requirements of the intended use.	AO 3227	No acceptable outcome provided.
	Note:- Performance Outcome PO023 of Section 10.3.45.3 and the Stormwater management code also provide outcomes relating to Stormwater Management for land within the Master Planned Area.		
PO 33 2 8	Development provides stormwater infrastructure which ensures the proper conveyance of stormwater from premises and prevents the following:- (a) the ponding of stormwater on site; (b) a hazard to personal health and safety or property.	AO 33 28	No acceptable outcome provided.
PO34 <u>2</u> 9	Development provides that the natural flow of surface water from the premises or adjoining premises is not altered so as to concentrate surface water onto other premises so as to cause a risk to personal health and safety or property.	AO 3 4 <u>29</u>	No acceptable outcome provided.
PO353 0	Development provides for stormwater infrastructure that is designed and constructed in accordance with contemporary best practice standards for water sensitive urban design.	AO 35 30	No acceptable outcome provided.
	pen Space Infrastructure Network ⁴⁹	A0364	No googatable systems provided
PO36 <u>1</u>	Development is carried out in accordance with:- (a) the urban open space infrastructure network identified conceptually on Other Plans Map OPM P131 (Palmview Master Planned Area Urban Open Space Infrastructure	AO3 <u>61</u>	No acceptable outcome provided.

⁴⁹ The Planning Scheme Policy for the Palmview Structure Plan provides general advice and standards for the urban open space infrastructure network outcomes.

Amended 1 April 2016

Performa	ance Outcomes		le Outcomes (denoted as 's' where
	Matwork): and	applicable	e to self assessable development)
	Network); and (b) the open space infrastructure network complies with the standards specified in the Planning Scheme Policy for the Palmview Structure Plan.		
PO37 <u>2</u>	Development provides urban open space infrastructure which:- (a) services the development; (b) integrates with the existing and planned urban open space infrastructure network; (c) protects and enhances the function of the urban open space infrastructure; (d) is safe, efficient and legible in meeting the requirements of the intended use.	AO3 <u>72</u>	No acceptable outcome provided.
PO383	Development provides urban open space infrastructure which protects and enhances the function of ecologically important areas within the urban open space infrastructure network.	AO38 <u>3</u> .1	Development ensures that where urban open space contains an ecologically important area development is limited to low impact uses, activities and embellishments compatible with the primary ecological function of the area.
		AO3 <u>83</u> .2	Development ensures that low impact activities and embellishments in the district and regional recreation parks identified conceptually on Other Plans Map OPM P141 (Palmview Master Planned Area Urban Open Space Infrastructure Network) comprise the following:- (a) soft elements of stormwater infrastructure such as grass swales associated with water sensitive urban design; (b) pedestrian trails and cycle paths; (c) interpretive signage and other amenities associated with conservation parks.
		AO383.3	Development ensures the following:- (a) maintenance and appropriate buffering of existing vegetation and habitat; (b) maintenance of habitat corridors and fauna movement though the area; (c) maintenance of water quality and natural hydrological conditions; (d) maintenance of public safety.
PO3 <u>94</u>	Development provides for the urban open space infrastructure network to accommodate a wide range of sport and recreation activities where:- (a) the Recreation Park Sub-precinct accommodates predominately informal and passive recreation activities including community gardens where appropriate; and (b) the Sports Park Sub-precinct accommodates predominately formal, organised sporting activities.	AO3 <u>94</u>	No acceptable outcome provided.
PO403	Development ensures that the urban open	AO40 <u>35</u>	No acceptable outcome provided.

renonia	ance Outcomes		le Outcomes (denoted as 's' where e to self assessable development)
<u>5</u>	space infrastructure network:-	applicable	e to self assessable development)
_	(a) incorporates the desired level of		
	embellishments for each type of		
	urban open space area in the		
	standards specified in the <i>Planning</i>		
	Scheme Policy for the Palmview		
	Structure Plan:		
	(b) incorporates a diversity of landscape		
	settings that provide opportunities to		
	define the character of an area		
	through the inclusion of the		
	following:-		
	(i) unique or notable landscape		
	features (including retention or		
	provision of large trees, natural		
	stormwater flow lines,		
	,		
	viewscapes and elevated features);		
	(ii) innovative and creative design		
	solutions for park infrastructure		
	which promote innovative public		
	art outcomes; and		
	(c) retains as far as practicable natural		
	soil profiles with quality top soil		
	retained or remediated on site to		
	support larger trees and quality		
	landscaping outcomes.		
PO413	Development provides for an urban open	AO4136	No acceptable outcome provided.
<u>6</u>	space infrastructure network that	710 11 <u>00</u>	The acceptance cuteding provided.
_	ensures:-		
	(a) all residents and employees within		
	the Master Planned Area have safe		
	and direct walking and cycling		
	access to the urban open space		
	infrastructure network; and		
	(b) priority of pedestrians, cyclists and		
	public transport users over private		
	vehicles.		
PO423	Development creates an appropriate	AO4237	No acceptable outcome provided.
<u>7</u>	interface with the urban open space		
	infrastructure network by providing for:-		
	(a) casual surveillance of the urban open		
	space infrastructure network;		
	(b) adjacent buildings to be oriented to		
	take advantage of its parkland setting		
	and associated views; and		
	(c) direct access to the bicycle and		
	pedestrian infrastructure network and		
	the public transport infrastructure		
DO (55	network.	101	N
PO433	Development provides for safe,	AO4338	No acceptable outcome provided.
<u>8</u>	convenient and non-discriminatory access		
	to the urban open space infrastructure		
DO / 12	network.	101100	
PO44 <u>3</u>	Development provides for an urban open	AO44 <u>39</u>	No acceptable outcome provided.
<u>9</u>	space infrastructure network which		
	minimises ongoing lifecycle and		
Non-urh	management costs. an Open Space Infrastructure Network®		
PO4 <u>50</u>	Development is carried out in accordance	AO4 <mark>50</mark>	No acceptable outcome provided.
. <u> </u>	·	707 <u>0</u>	140 acceptable outcome provided.
	with the non-urban open space		

⁵⁰ The Planning Scheme Policy for the Palmview Structure Plan provides general advice and standards for the ecological and landscape protection outcomes.

Performa	ance Outcomes	Acceptab	le Outcomes (denoted as 's' where
			e to self assessable development)
	identified on Other Plans Map OPM		
	P142 (Palmview Master Planned Area Non-urban Open Space Infrastructure		
	Network).		
PO4 <u>61</u>	Development provides non-urban open	AO4 <u>61</u>	No acceptable outcome provided.
	space infrastructure, including land and		
	rehabilitation works and embellishments,		
	which achieves the following:-		
	(a) the retention and enhancement of		
	all of the existing biodiversity; (b) the improvement of the healthy		
	functioning and resilience of		
	ecosystems;		
	(c) the maintenance and enhancement		
	of ecosystem services;		
	(d) the recreation of wildlife habitat and		
	corridor linkages; (e) the improvement of recovery of		
	(e) the improvement of recovery of threatened communities and		
	species;		
	(f) the improvement of condition of		
	riparian vegetation and aquatic		
	habitat;		
	(g) the improvement of soil conditioning		
	and land and stream bank stability; (h) the management of threatening		
	processes including impacts from		
	development, climate change,		
	invasive species and edge effects;		
	and		
	(i) the provision of a diverse range of		
	environmental areas and		
	environmental recreation opportunities and outdoor		
	experiences for the community.		
	onponences for the community.		
	Note:-		
	Performance Outcome PO11 of Section		
	10.3.4.3 provides for a 615 483.4 hectare		
	target for ecological protection and rehabilitation to be achieved by		
	development.		
PO4 7 2	Development provides for a non-urban	AO4 <mark>72</mark>	No acceptable outcome provided.
. 34, 2	open space infrastructure network which	,, <u>,,,,,,,,,,,,,,,,,,,,,,,,,,,,,,,,,,,</u>	deceptable outcome provided.
	integrates with the existing and planned		
	non-urban and urban open space		
DC403	infrastructure networks.	A O 400	No accontable suiteems presided
PO4 8 3	Development creates an appropriate interface with the non-urban open space	AO48 <u>3</u>	No acceptable outcome provided.
	through the following:-		
	(a) minimising the number of avoiding		
	private lots directly adjoining non-		
	urban open space and maximising		
	public accessibility along the		
	boundaries of non-urban open space; (b) providing appropriate development		
	controls to minimise disturbance and		
	edge effects;		
	(c) maximising opportunities for casual		
	surveillance;		
	(d) providing appropriate accessibility to		
	bicycle and pedestrian infrastructure networks.		
	HELWOIKS.		<u> </u>

Performa	ance Outcomes	Acceptab	le Outcomes (denoted as 's' where
PO4 <u>94</u>	Development provides for a non-urban open space infrastructure network which minimises ongoing lifecycle and management costs.	applicable AO4 <mark>94</mark>	No acceptable outcome provided.
	nity Facilities Infrastructure Network ⁵¹		
PO <u>504</u> <u>5</u>	Development is carried out in accordance with the community facilities infrastructure network identified conceptually on Other Plans Map OPM P153 (Palmview Master Planned Area Community Facilities Infrastructure Network).	AO 50 45	No acceptable outcome provided.
PO514 6	Development provides for community facilities infrastructure which: (a) services the development; (b) is co-located with other community facilities infrastructure and urban open space infrastructure where appropriate to create generous, attractive and highly accessible community nodes; (c) is on land that is in one contiguous parcel, regular in shape, fit for purpose and granted to the Council or other relevant entity in freehold tenure; (d) incorporates principles of universal design and meets contemporary best practice standards in facility design; (e) is high quality in design and contributes to the creation of memorable community places that provide an important source of meaning and identity for residents of the Structure Plan Area; (f) is multi-functional where appropriate; (g) protects and enhances the function of community facilities infrastructure; and (h) is safe, efficient and legible in meeting the requirements of the intended use.	AO51 <u>46</u>	No acceptable outcome provided.
PO 52 4 7	Development provides for community facilities to be located and designed with direct access to the public transport infrastructure network and bicycle and pedestrian infrastructure network.	AO 52<u>47</u>	No acceptable outcome provided.
	nfrastructure Network ⁵²		
PO534 8	Development is carried out in accordance with the electricity infrastructure network identified conceptually on Other Plans Map OPM P164 (Palmview Master Planned Area Electricity Infrastructure Network).	AO 53 48	No acceptable outcome provided.
PO 5 4 <u>4</u> 9	Development provides for electricity infrastructure to ensure that the Master Planned Area is provided with a reliable supply of energy.	AO 5 4 <u>49</u> . 4	Development provides for an underground reticulated electricity network to be laid in common service trenches that incorporate

The Planning Scheme Policy for the Palmview Structure Plan provides general advice about satisfying the community facilities infrastructure network outcomes.

The Planning Scheme Policy for the Palmview Structure Plan provides general advice about satisfying the energy infrastructure

Amended 1 April 2016

network outcomes.

Acceptable Outcomes (denoted as 's' where
applicable to self assessable development)
telecommunications and gas services.
AO54.2 Development provides for all electrical services to be located within a road reserve at a distance of 0.3 metres to 1.2 metres from the property boundary.
AO54.3 Development provides suitable land for electrical substations in accordance with the applicable electricity infrastructure entity's requirements.
AO54.4 Development provides suitable land to accommodate high power transmission lines traversing the Structure Plan Area in accordance with the applicable electricity infrastructure entity's requirements.
AO54.5 Development provides for electricity infrastructure to be located and designed to avoid or minimise impacts on ecologically important areas and protect local character and amenity.
AO54.6 Development provides for the installation of electricity infrastructure to be in accordance with the applicable electricity infrastructure entity's requirements—and the Planning scheme policy for development
works. des for sustainable AO55 No acceptable outcome provided.
infrastructure that evelopment's ongoing educes reliance on the
ired power grid.
ucture Network ⁵³
ied out in accordance nications infrastructure enceptually on Other IT (Palmview Master Felecommunications vork).
Development provides for the installation of telecommunication infrastructure in accordance with the applicable service provider's requirements. The provider and the property or shared network centre with active installed to meet dards; being connections; to provide multiple ions services and provides and provides and provides and provides and provides and provides and installation of telecommunication infrastructure in accordance with the applicable service provider's requirements. provides and underground access connection pit and lead-in duct in the footpath, plus a conduit from the property boundary to the following: (a) a designed entry point in each building; and (b) each lot in a community title scheme. Development provides the following underground access at a size and capacity that is capable of
estalled to meet dards; bone connectivity; ervices to be available connections;

⁵³—The Planning-Scheme Policy for the Palmview Structure Plan provides general advice about satisfying the telecommunications infrastructure network outcomes.

Performa	ance Outcomes	Acceptab	le Outcomes (denoted as 's' where
			e to self assessable development)
		AO57.3	development scenario for the site and the Master Planned Area: (a) pits and conduits throughout a subdivision including fibre optic distribution hubs as necessary; (b) a central aggregation point to establish connection to a region wide network.
		AO57.4	Development provides optic fibre as follows:- (a) in commercial areas, point to point network design with dedicated optic fibres; (b) in residential areas, network design with passive optic network using splitters.
		AO57.5	Development provides a dedicated or shared network management centre with head-end active equipment capable of delivering data, video, telephony, free to air TV and pay TV to Australian Standards.
		AO57.6	Development is to identify a wholesale only carrier to own, operate and maintain the built network as an open access network with multiple competing service providers.
Other Se	rvicos54		Development provides conduits for telecommunication infrastructure, including fibre optic cable which are:- (a) laid in common service trenches that incorporate electricity and gas services; (b) provided on an alignment of 2.1 to 3.0 metres from the boundary of each lot created; and (c) constructed of 100 mm diameter white PVC communications pipe.
PO581	Development provides other services required to meet the reasonable needs of	AO5 <u>1</u> 8	No acceptable outcome provided.
PO59	users of the development. Development provides for a reticulated gas service.	AO59.1	Development provides for the reticulated gas network to be laid in common service trenches to service individual properties.
		AO59.2	Development provides for the bulk supply of gas to the reticulated gas network to utilise the most efficient supply method available in accordance with the applicable gas service entity's requirements.
		AO59.3	Development provides for the location of any required central storage facility forming part of a LPG Reticulated Gas

⁵⁴—The Planning Scheme Policy for the Palmview Structure Plan provides general advice about satisfying the other services outcomes.

Amended 1 April 2016

Performance Outcomes	Acceptable Outcomes (denoted as 's' where applicable to self assessable development)
	Area Scheme to be located on a separate freehold parcel of land with appropriate security in accordance with the requirements of the applicable gas service entity.

