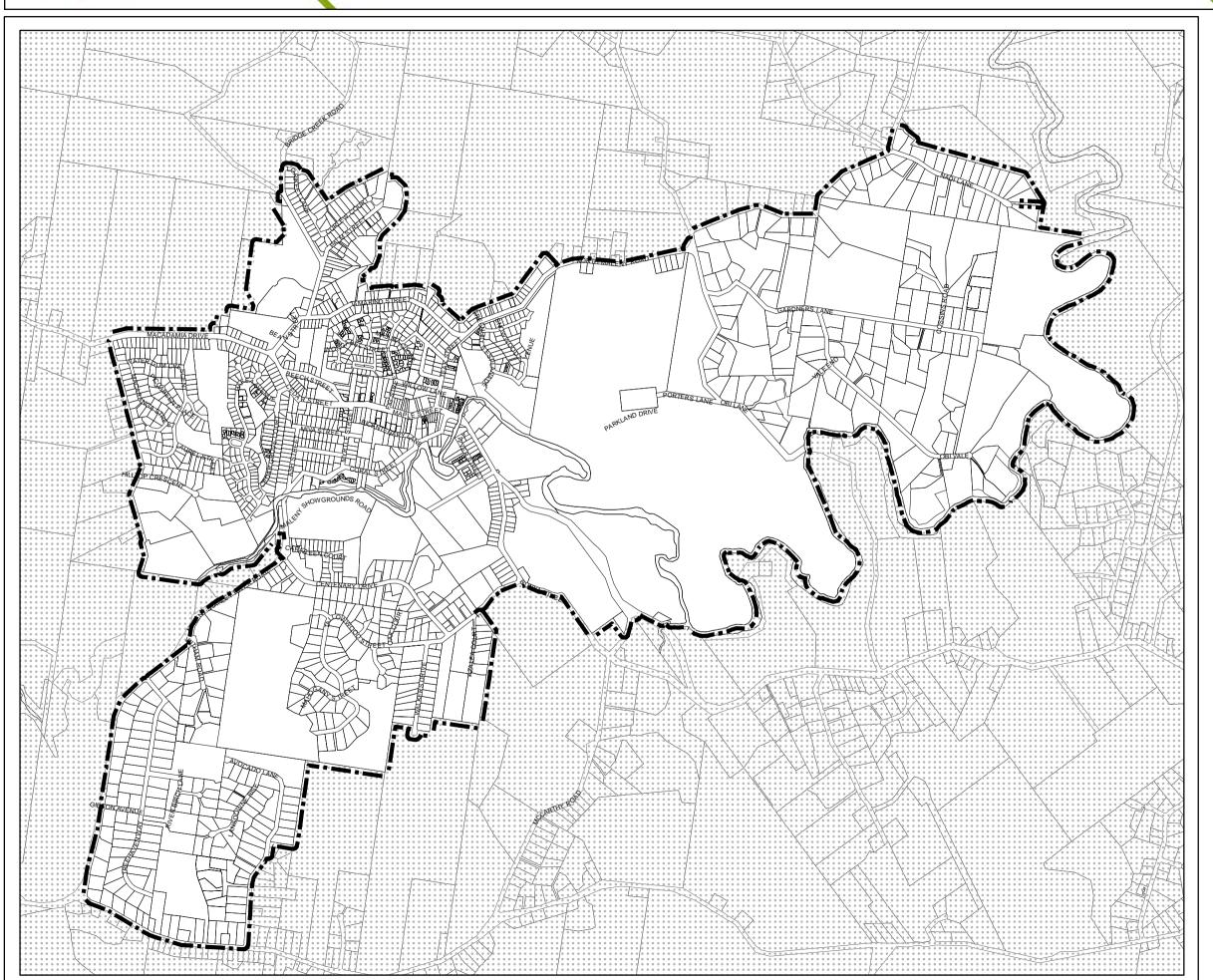


Sunshine Coast Planning Scheme 2014 **Maleny Local Plan Area**



Extractive Resources Overlay Map

Land Subject to Extractive Resources Overlay

State Key Resource Area - Resource / Processing Area

State Key Resource Area - Separation Area

Local Resource / Processing Area Local Separation Area

Transport Route and Transport Route Separation Area

Local Plan Area Boundary

Declared Master Planned Area

(see Part 10 - Other Plans)

Land within Development Control Plan 1 - Kawana Waters which is the subject of the Kawana Waters Development Agreement (see Section 1.2 - Planning

Priority Development Area (subject to the *Economic Development Act 2012*)

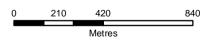
DCDB 10 October 2019 © State Government

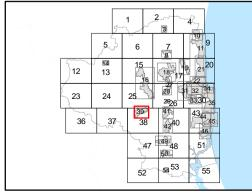
Note — In certain circumstances pre-existing development approvals may override the operation of an overlay.

Disclaimer

While every care is taken to ensure the accuracy of this product, neither the Sunshine Coast Regional Council nor the State of Queensland makes any representations or warranties about its accuracy, reliability, completeness or suitability for any particular purpose and disclaims all responsibility and all liability (including without limitation, liability in negligence) for all expenses, losses, damages (including indirect or consequential damage) and costs that may occur as a result of the product being inaccurate or incomplete in any way or for any reason.

Approx Scale @ A3 1:17,767





Overlay Map OVM39F