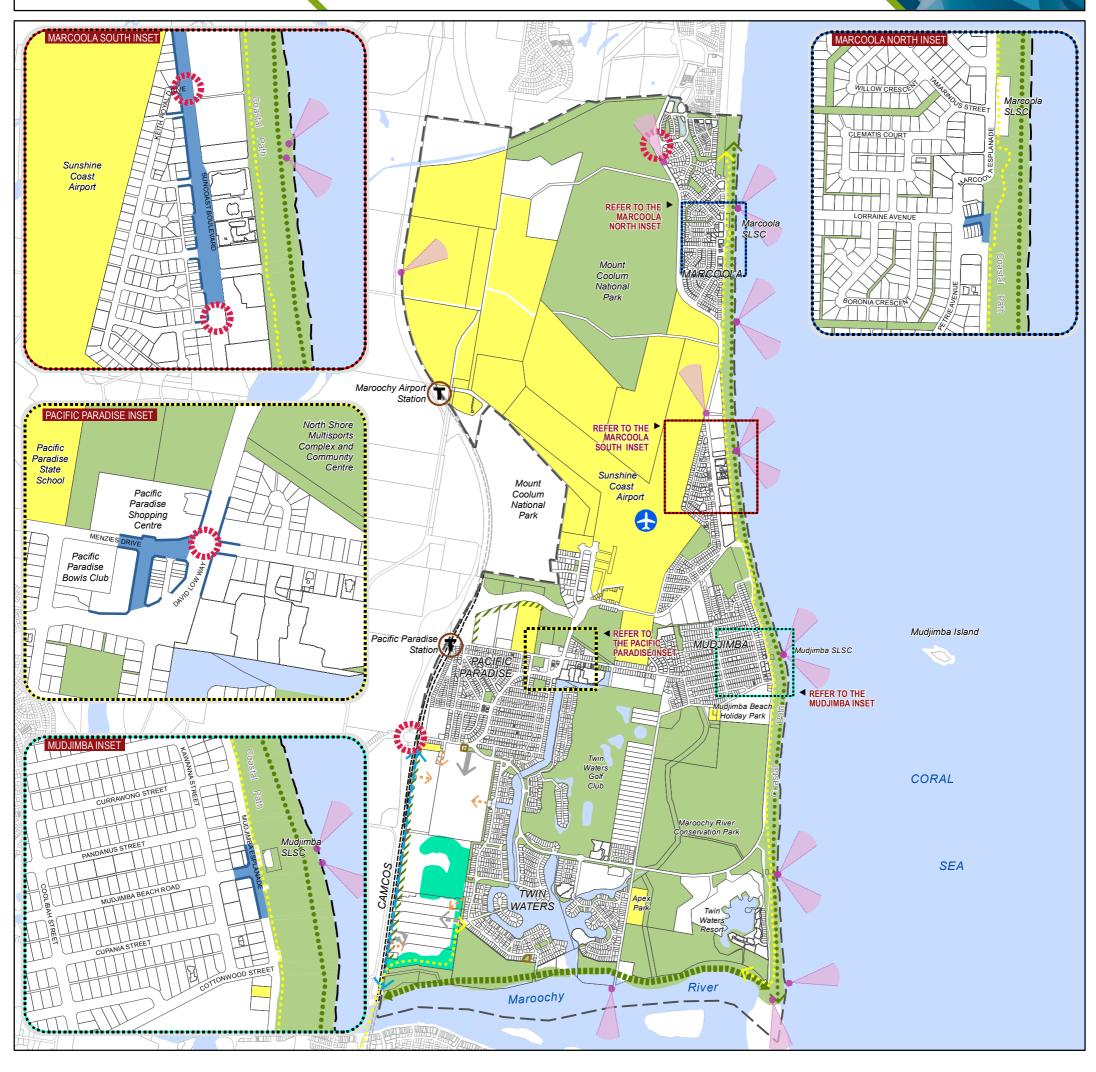


Sunshine Coast Planning Scheme 2014 Maroochy North Shore Local Plan Area



LEGEND



Community Activity/Facility^{Note 1}

Local Plan Area Boundary

Local Ecological Linkage

Primary Active Street Frontage

Primary Streetscape Treatment Area

Conservation and Rehabilitation Area

WaterwayNote 1

GreenspaceNote 1

Greenspace Link

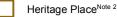


Page 7-189

Gateway/Entry Point

Landscape Buffer





IIIIII Dedicated Public Transport Corridor (CAMCOS)

- -> Principal Pedestrian/Cycle Linkage
- Coastal Path^{Note 4}

Through Block Pedestrian/Cycle Linkage



 \mathbf{T}

Future Transit Hub

Indicative Primary Road Linkage/Access Point

Indicative Local Road Linkage/Access Point

Sunshine Coast Airport

Note 1: For contextual purposes only. Note 2: Refer to Heritage and Character Overlay maps in Schedule 2 (Mapping) Note 4: Indicative alignment, subject to further investigation in some areas.



1:31,000

Disclaimer

While every care is taken to ensure the accuracy of this product, neither the Sunshine Coast Regional Council nor the State of Queensland makes any representations or warranties about its accuracy, reliability, completeness or suitability for any particular purpose and disclaims all responsibility and all liability (including without limitation, liability in negligence) for all expenses, losses, damages (including indirect or consequential damage) and costs that may occur as a result of the product being inaccurate or incomplete in any way or for any reason.

© Crown and Council Copyright Reserved 2018 Geocentric Datum of Australia 1994 (GDA94)

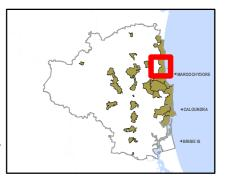


Figure 7.2.18A (Maroochy North Shore Local Plan Elements)