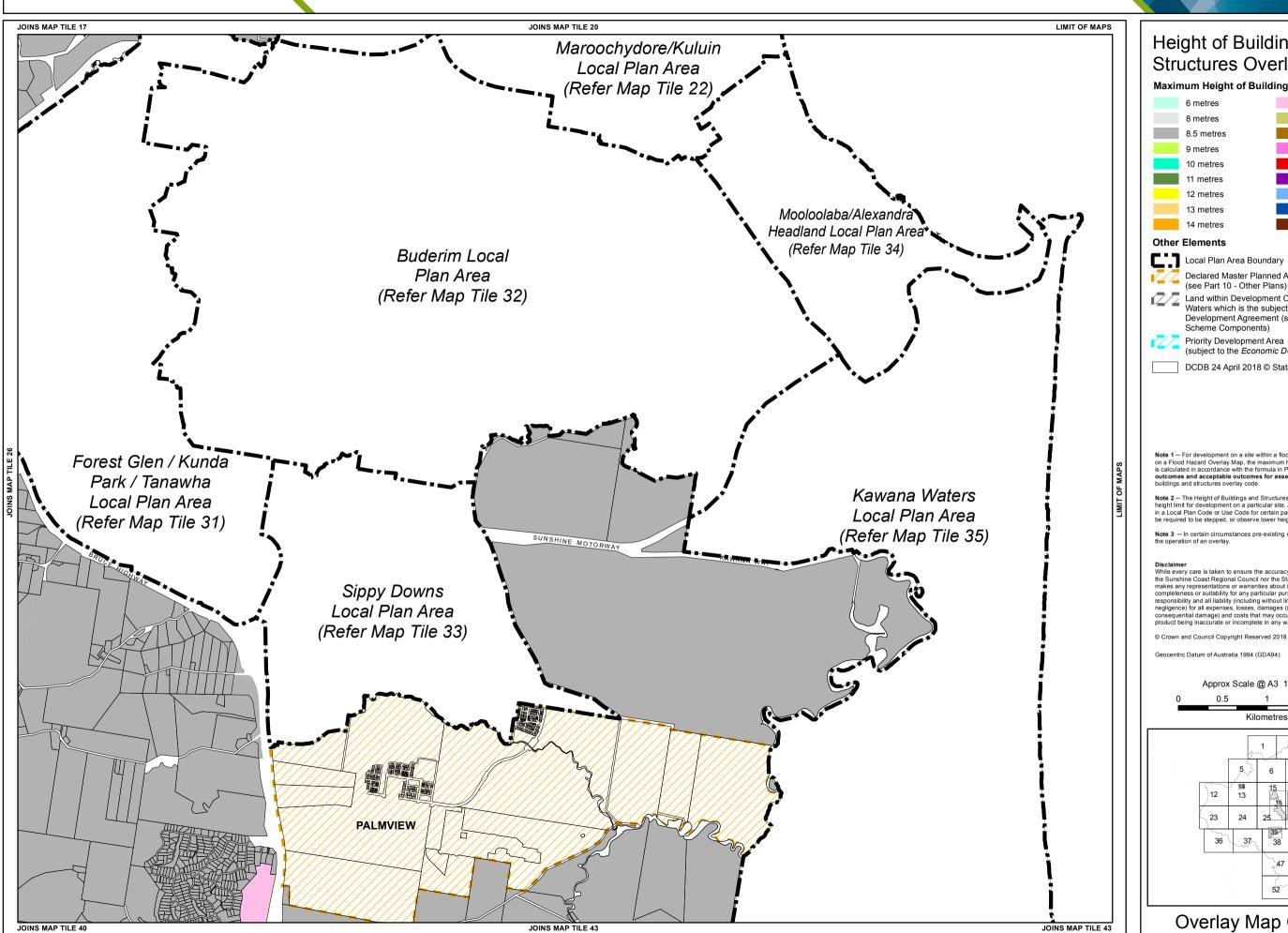



## Sunshine Coast Planning Scheme 2014



## Height of Buildings and Structures Overlay Map



Local Plan Area Boundary Declared Master Planned Area

> Land within Development Control Plan 1 - Kawana Waters which is the subject of the Kawana Waters Development Agreement (see Section 1.2 - Planning

Priority Development Area (subject to the *Economic Development Act 2012*)

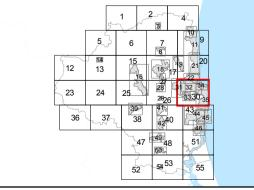
DCDB 24 April 2018 © State Government

Note 1 — For development on a site within a flooding and inundation area as identified on a Flood Hazard Overlay Map, the maximum height of a building or structure is calculated in accordance with the formula in PO2 in Table 8.2.8.3.1 (Performance outcomes and acceptable outcomes for assessable development) of the Height of buildings and structures overlay code

Note 2 — The Height of Buildings and Structures Overlay Maps show the maximum height limit for development on a particular site. A lower height limit may be required in a Local Plan Code or Use Code for certain parts of the site e.g., buildings may be required to be stepped, or observe lower height limits along site frontages.

Disclaimer
While every care is taken to ensure the accuracy of this product, neither
the Sunshine Coast Regional Council nor the State of Queensland
makes any representations or warranties about its accuracy, reliability,
completeness or suitability for any particular purpose and disclaims all
responsibility and all liability (including without limitation, liability in negligence) for all expenses, losses, damages (including indirect or consequential damage) and costs that may occur as a result of the





Overlay Map OVM30H