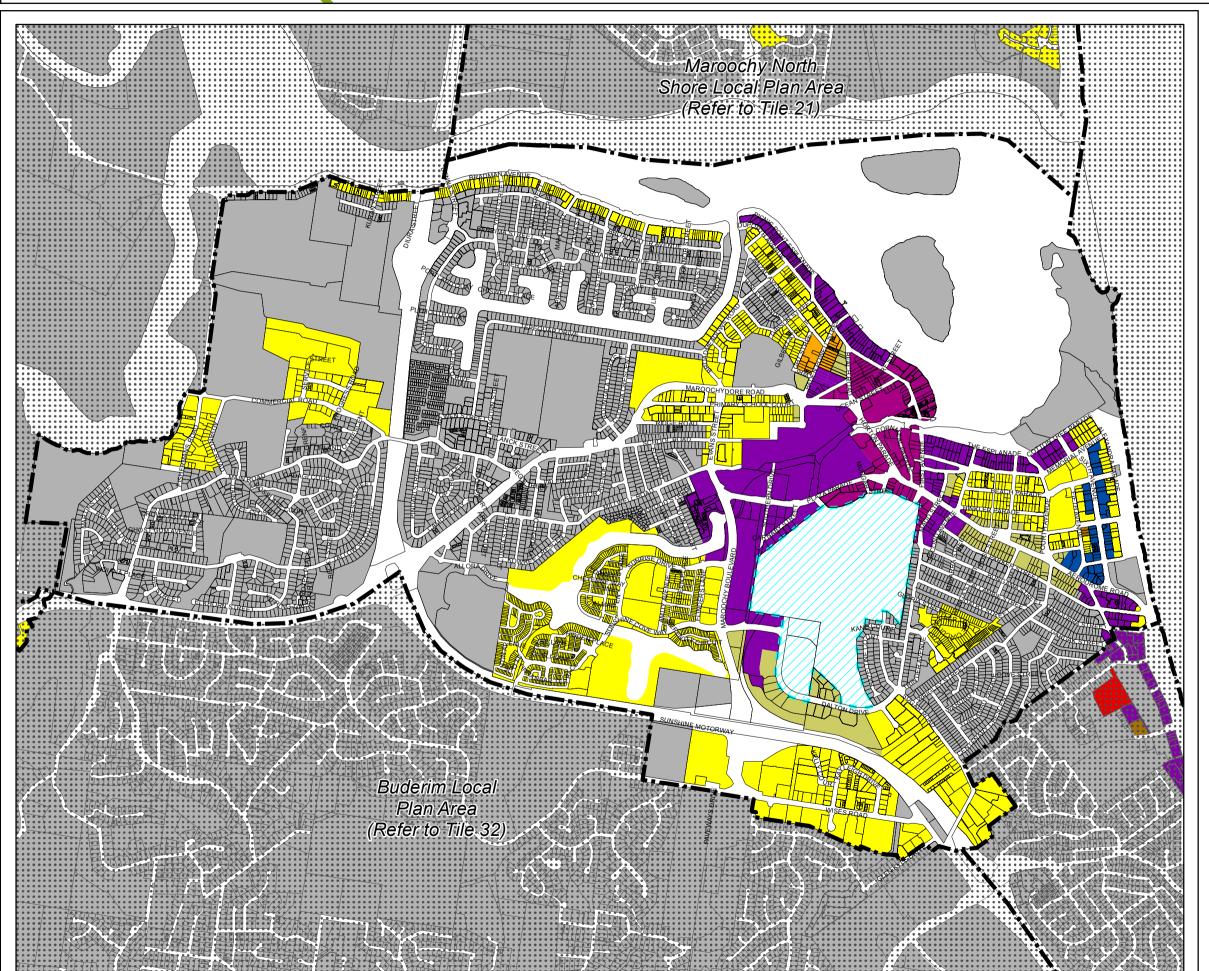



Sunshine Coast Planning Scheme 2014 Maroochydore/Kuluin Local Plan Area



Height of Buildings and Structures Overlay Map

Maximum Height of Buildings and Structures



Local Plan Area Boundary Declared Master Planned Area

> Land within Development Control Plan 1 - Kawana Waters which is the subject of the Kawana Waters Development Agreement (see Section 1.2 - Planning

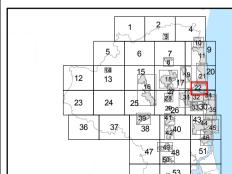
Priority Development Area (subject to the Economic Development Act 2012)

DCDB 21 May 2018 © State Government

Note 1 - For development on a site within a flooding and inundation area as identified on a Flood Hazard Overlay Map, the maximum height of a building or structure is calculated in accordance with the formula in PO2 in Table 8.2.8.3.1 (Performance outcomes and acceptable outcomes for assessable development) of the Height of

Disclaimer
While every care is taken to ensure the accuracy of this product, neither
the Sunshine Coast Regional Council nor the State of Queensland
makes any representations or warranties about its accuracy, reliability,
completeness or suitability for any particular purpose and disclaims all
responsibility and all liability (including without limitation, liability in





Overlay Map OVM22H